Appendix A: Public Comments



Bull Shoals Lake Master Plan Revision Scoping Report



December 2014



Bull Shoals Lake Master Plan Revision **Scoping Report**

December 2014

Prepared for:
US Army Corps of Engineers
Little Rock District
P.O. Box 867
Little Rock, AR 72203

Prepared by:

CDM Smith 14432 SE Eastgate Way, Suite 100 Bellevue, WA 98007

Table of Contents

Section 1 Introduction	1-1
1.1 Overview	1-1
1.2 Purpose and Need for Master Plan Revision	1-1
1.3 Project Area	1-2
1.4 Purpose of this Report	1-3
Section 2 Scoping Process	2-1
2.1 Overview	2-1
2.2 Agency Scoping Workshop	2-2
2.2.1 Agency Scoping Workshop Discussion	2-2
2.3 Public Scoping	2-4
2.3.1 Notification Database	2-4
2.3.2 Public Notification Activities	2-4
2.3.2.1 Direct Mail Notification	2-5
2.3.2.2 E-mail Notification	2-5
2.3.2.3 Newspaper Advertisements	2-5
2.3.2.4 Project Website	2-7
2.3.2.5 Social Media	2-7
2.3.2.6 Other Notification Activities	2-7
2.3.2.7 Website Statistics	2-7
2.3.3 Public Scoping Workshops	2-8
2.3.3.1 Public Scoping Workshop Format	2-10
2.3.3.2 Public Scoping Workshop Materials	2-11
2.4 Comments Received	2-12
Section 3 Summary of Scoping Comments	3-1
3.1 Introduction	3-1
3.2 Summary of Comments	3-1
3.3 Comments Related to Question 1: How Would You Like to See Bull Shoals Lake in 20 Years?	3-4
3.4 Comments Related to Question 2: What About Bull Shoals Lake is Most Important to You?	3-5
3.5 Comments Related to Question 3: What about Bull Shoals Lake is Least Important to You?	3-6
3.6 Comments Related to Question 4: What Changes, if Any, Would You Like to See at the Lake?	3-6
3.7 Additional Comments	3-7
3.8 Comments Related to Resource Categories and Potential Impacts	3-9

3.9 Agency Comme	nts	3-9		
Section 4 Next Steps:	MP Revision Process	4-1		
4.1 Next Steps		4-1		
4.2 Comments Related to Question 1				
4.3 Comments Related to Questions 2 and 3				
4.4 Comments Relat	ted to Question 4	4-1		
List of Figure	es			
Figure 2-1. Distribution	n of Postcard Notification by Zip Code	2-6		
Figure 2-2 Attendance	at the Mountain Home Workshop	2-9		
Figure 2-3 Attendance	at the Theodosia Workshop	2-10		
Figure 2-4. Open Hous	e Format at the Flippin Workshop	2-10		
Figure 2-5 Interactive	Map in use at the Harrison Workshop	2-11		
List of Tables	S			
Table 3-1. Summary of	f Comments Received	3-2		
Table 3-2. Summary of	f Comments by Resource Category	3-9		
Appendices				
Appendix A Appendix B Appendix C Appendix D Appendix E Appendix F Appendix G Appendix H	Agencies and Organizations Notified of Scoping Agency Notification Notification Materials Scoping Workshop Materials Scoping Workshop Exhibit Boards Public Scoping Comments Agency Scoping Comments Media Coverage			

Acronyms

ADA Americans with Disabilities Act

CEQ Council on Environmental Quality

CFR Code of Federal Regulations

EA Environmental Assessment

EIS Environmental Impact Statement

EP Engineer Pamphlet

ER Engineer Regulation

MP Master Plan

NEPA National Environmental Policy Act

NRRS National Recreation Reservation Service

OMP Operational Management Plan

P.L. Public Law

SMP Shoreline Management Plan

URL uniform resource locator

USACE United States Army Corps of Engineers

Section 1

Introduction

1.1 Overview

The United States Army Corps of Engineers (USACE) Little Rock District is proposing to revise the Bull Shoals Lake Master Plan. The Master Plan (MP) guides the management of the government-owned and leased lands around the shoreline of the lake. The MP affects future management of natural resources and recreational opportunities to ensure the sustainability of Bull Shoals Lake.

The MP revision will set the stage for a later update of the Shoreline Management Plan (SMP), which is how the vision of the MP is implemented. The MP is the guidance document that describes how the resources of the lake will be managed in the future and provides the vision for how the lake should look in the future. The MP does not address the details of how and where shoreline use permits may be issued. After the MP is revised and when funding becomes available, the Operational Management Plan (OMP) and SMP for the lake would be revised to be consistent with the goals identified in the MP.

The current Bull Shoals Lake MP was developed nearly 40 years ago, and original estimates of future population and land use do not align with current demographics. For example, the current MP estimated that the lake would see approximately 11.23 million visitors annually by the year 2000; however, current visitation for recreational activities was only 2.6 million visitors annually in 2012. The MP revision will classify the government lands around the lake based on environmental and socioeconomic considerations, public input, and an evaluation of past, present, and forecasted trends.

USACE Engineer Regulation (ER) and Engineer Pamphlet (EP) 1130-2-550 with Change 7 and Change 5, respectively, dated January 30, 2013, establish guidance for developing MPs and OMPs for USACE Civil Works projects. MPs are required for fee-owned lands, in addition to civil works projects, for which USACE has administrative responsibility for management of natural and manmade resources. The primary goals of an MP are to "prescribe an overall land use management plan, resource objectives, and associated design and management concepts" (EP 1130-2-550). MPs are reviewed every 5 years, and minor changes are made through supplements. An MP that has been excessively supplemented, is out-of-date, or does not serve its intended purpose due to changes in the project should be revised.

USACE will be preparing an environmental assessment (EA) in compliance with the National Environmental Policy Act (NEPA) of 1969 (as amended), the Council on Environmental Quality (CEQ) guidelines (40 Code of Federal Regulations [CFR] Parts 1500-1508), and ER 200-2-2 Procedures for Implementing NEPA. The EA will evaluate the potential environmental effects of the MP revisions. However, an environmental impact statement (EIS) would be prepared if significant environmental effects are identified during preparation of the EA as a result of the MP revisions.

1.2 Purpose and Need for Master Plan Revision

The purpose of the project is to review and revise the Bull Shoals Lake MP. The last revision took place in 1975. Updating the MP is now required for the following reasons:

- Most of the approved plans in the previous update have been implemented.
- The existing plan format and mapping technology is outdated and not compliant with current Master Plan format and technology requirements.
- Current USACE policies/regulations, budget processes, business line performance measures, and priorities are not reflected.
- Customer uses have remained similar, but trends, facility, and service demands have shifted in the past 40 years (e.g., an increase in visitation and tourism).
- Demands on fixed resources challenge the existing master plan.
- Shoreline development resulting in environmental and management issues have continued to increase, causing sustainability concerns.
- Partners and stakeholders are engaged with the USACE and seek to increase and sustain benefits provided by the lake.
- To provide an alternative recreational and natural resource experience for visitors to the White River watershed projects.
- To ensure project lands and water are not adversely impacted, the State of Arkansas has designated Bull Shoals Lake as Extraordinary Resource Water.

1.3 Project Area

The Bull Shoals Lake is located within Southern Missouri (Taney and Ozark counties) and Northern Arkansas (Boone, Marion, and Baxter counties) on the White River and was authorized by the Flood Control Act of June 28, 1938. Bull Shoals Lake was authorized for five missions: flood risk management, generation of hydroelectric power, recreational opportunities, fish and wildlife, and storage to provide water supply (municipal and industrial water supply). Bull Shoals also provides water for "minimum flows" as directed by law (Section 132 of the Fiscal Year 2006 Energy and Water Resources Development Act, Public Law [P.L.] 109-103). The project area encompasses about 104,640 acres of land and water, with 957 miles of boundary line.

The lake provides many recreational opportunities, along with fish and wildlife habitat. With its clear, deep waters, Bull Shoals Lake is especially popular for fishing and scuba diving. There are 24 public use areas around Bull Shoals Lake. There are nine parks on the lake presently operated by USACE. Four parks (Woodard, Lowery, Spring Creek, and Dam Site parks) are temporarily closed and have been reduced to lake access only. One State Park (Bull Shoals-White River State Park) is located on Bull Shoals Lake and the White River and is operated by the Arkansas Department of Parks and Tourism. Three parks (Bull Shoals, Ozark Isle, and Pontiac) are operated by commercial concessionaires. One park (Point Return) is operated by the City of Bull Shoals, Arkansas. One park (Shadow Rock) is operated by the City of Forsyth, Missouri. Two parks (Highway K and Kissee Mills) are operated by Taney County, Missouri. One park (Lead Hill City Park) is operated by the City of Lead Hill. One park (Shoal Creek) is operated by the City of Protem. One park (Danuser City Park) is operated by the City of Bull Shoals. USACE lands around the lake also provide for other popular recreational activities, including hiking, hunting, swimming, and picnicking.

During high water events and flood periods, Bull Shoals Lake is operated in conjunction with other lakes in the White River Basin to reduce flood damage along the White and lower Mississippi Rivers. The dam also generates hydropower electricity.

1.4 Purpose of this Report

The following report summarizes the public participation process for, and the public comments resulting from, the Bull Shoals Lake MP Revision public scoping workshops and comment period. "Scoping" is the process of determining the scope, focus, and content of a NEPA document. Scoping workshops are a useful tool to obtain information from the public and governmental agencies. For a planning process such as the MP revision, the scoping process was also used as an opportunity to get input from the public and agencies about the vision for the MP update and the issues that the MP should address where possible.

Section 2

Scoping Process

2.1 Overview

In accordance with NEPA and ER 200-2-2, USACE initiated the environmental compliance and review process for the Bull Shoals Lake MP revision project. An EA will be prepared to identify potential direct, indirect, and cumulative impacts related to implementation of the MP.

As part of the initial phase of the environmental process, an agency scoping workshop was held on August 21, 2014, and five public scoping workshops were hosted on August 22, 23, 25, 26, and 27, 2014 to gather public comments on the MP revision process and issues that should be examined as part of the environmental analysis. The workshops also provided the public an opportunity to ask questions and get more information about the current MP and the revision process. The process of determining the scope, focus, and content of a NEPA document is known as "scoping." Scoping is a useful tool to obtain information from the public and governmental agencies.

In particular, the scoping process was used as an opportunity to get input from the public and agencies about the vision for the MP update and the issues that the MP should address. Workshop attendees were provided a comment card that asked for responses to specific questions in addition to providing general comments about the plan and the environmental review. The specific questions included:

- How would you like to see Bull Shoals Lake in 20 years?
- What about Bull Shoals Lake is most important to you?
- What about Bull Shoals Lake is least important to you?
- What changes, if any, would you like to see at the lake?

USACE published notice of the scoping workshops through an email blast, a direct mail postcard, press releases, display ads in several regional and local papers, and announcements on the Bull Shoals Lake Master Plan webpage and the Little Rock District Facebook page. The postcard notice and email blast were sent to landowners adjacent to USACE-owned lands around the lake, White River Border Lake fishing permits purchased in Missouri, dock permit holders, marina and resort owners, dock builders, and those with reservations to camp at Bull Shoals Lake campgrounds. Postcards were sent to those for whom only a postal address was available; all others received the email blast. Flyers were posted on bulletin boards at campgrounds and recreational facilities throughout the lake. Agency coordination letters were sent to potentially interested agencies.

The comment period was originally posted from August 11 to September 30, 2014, and it was extended an additional 8 days until October 8, 2014. The comment period was extended because the email system collecting comments from the public failed during the first few days of the comment period. The extension was announced on October 1, 2014, on the USACE webpage, Facebook, and through a press release.

2.2 Agency Scoping Workshop

Agencies were invited to participate in the scoping process and to provide input on the vision for the Bull Shoals Lake MP and on issues that should be addressed through the environmental assessment. A letter was sent to agency contacts providing notification of the upcoming agency scoping workshop and links to the project website where more information could be found. Forty-seven formal agency notification letters were sent on August 5, 2014, to 35 agencies (Appendix B).

One agency scoping workshop was held as follows:

Time: Thursday, August 21, 2014, 2:00 P.M to 4:00 P.M.

Location: Mountain Home Project Office

324 W. 7th Street

Mountain Home, Arkansas 72653

Attendees: 14, representing the following 10 agencies and jurisdictions (sign-in sheet included in Appendix E)

- Arkansas Department of Health
- Arkansas Department of Parks and Tourism
- Arkansas Game and Fish Commission
- Arkansas Geological Survey
- Arkansas National Resources Commission
- Arkansas State Parks
- Missouri Department of Conservation
- Ozark County
- Southwestern Power Administration
- Unites States Fish and Wildlife Service

The agency workshop included a short video and presentation by USACE that provided an overview of the master planning process. This was followed by a question and answer session with responses and dialog led by the USACE staff present. Attendees were then asked to participate in a workshop format designed to elicit input on the visioning questions listed in Section 2.1. Participants completed responses to the questions and then identified their top priorities on a series of Post-it® notes. The Post-it® notes were then grouped by question on large flip charts at separate stations located around the room. USACE staff reviewed the concerns and ideas on the Post-it® notes and reported back to the group with a summary of the trends and common themes.

2.2.1 Agency Scoping Workshop Discussion

The meeting and Post-it® notes of priorities collected at the agency scoping workshop represent the views of the individuals who attended the workshop rather than official agency comments. Therefore, the summary presented here is not broken down by agency. Official agency comments were received at a later

date on agency letterhead. Official agency comments and input are discussed and summarized in Section 3.8.

The agency responses to the questions identified the following top priorities (the total number of comments on each question may exceed the number of participants because individuals may have identified more than one issue):

Question 1 – How would you like to see Bull Shoals Lake in 20 years?

- Preserving the lake with pristine water quality (3)
- Increased flexibility in hydropower operations (1)
- More alternative energy production (1)
- No additional high density recreation areas (1)
- Fluid, proactive response to climate change (1)

Question 2 – What about Bull Shoals Lake is most important to you?

- Protection of water quality for water supply (4)
- Outdoor recreation and educational opportunities (4)
- Conservation of environment (4)
- Transmission and pipeline regulation (1)
- Regulate oil and gas (3)
- Prepare for water supply request (1)
- Restrict casinos (1)
- Regulate wind turbines (1)
- Preserve operational flexibility for hydropower operations (1)

Question 3: What is the least important to you?

- Fireworks on the lake (1)
- Power pool (1)

Question 4 – What changes, if any, would you like to see at the lake?

- Non-motorized boat zones (2)
- Reduce high density recreation acres (1)

A complete list of the issues as identified through the "Post-it®" note exercise is found in Appendix G. The workshop format included a discussion of some of the items written on the Post-its® and resulted in clarification of the issues identified. The bullets listed above reflect that discussion while the list in Appendix G contains the original Post-it® notations.

The agency scoping workshop notes are included in Appendix G. The topics addressed in the question and answer session of the workshop included:

- Other changes under the MP such as authorized uses or lease agreements
- Consideration of identifying future locations for water intakes as part of the MP
- Climate change and its potential impacts on the lake
- Clarification on uses and resources allowed to be classified in the MP
- Effects associated with new minimum flow operations

2.3 Public Scoping

Public scoping is an important element in the process of determining the focus and content of a NEPA document. Scoping helps to identify the range of actions, alternatives, environmental effects, and mitigation measures to be analyzed in depth and helps eliminate from detailed study those issues that are not pertinent to the final decision. Scoping is an effective way to bring together and address the concerns of the public, agencies, and other interested parties.

Notification of the scoping comment period and workshops was completed via several forms of media as described further in this section. Five public scoping workshops were held as described in Section 2.3.3.

2.3.1 Notification Database

USACE maintains a database of stakeholder groups interested in activities around Bull Shoals Lake, which includes resort and marina owners. Other databases maintained by USACE include shoreline use permit holders, boat slip owners, and dock builders. In addition, USACE developed a list of adjacent property owners based on the databases maintained by the county assessors of the surrounding counties. USACE also compiled a list of parties who had made campground reservations through the National Recreation Reservation Service (NRRS) for camping trips at Bull Shoals Lake during the 2012 through mid-2014 seasons. Finally, USACE obtained the database of White River Border Lake fishing permits sold in Missouri between 2012 and 2014. These combined databases included 3,816 email addresses and 23,755 postal addresses.

2.3.2 Public Notification Activities

Strategies to engage the public to participate in the MP visioning and environmental review processes and to encourage people to attend scoping workshops included (1) making it easy to participate, (2) providing easy-to-understand information that helps people provide informed scoping comments, (3) providing multiple ways to obtain information and provide comments, and (4) ensuring that stakeholders are aware of the planning process and understand how public input will be used.

Invitations to the scoping workshops were mailed directly to people on the project mailing list, and e-blast invitations were sent to persons and organizations where email addresses were available. Newspaper display ads were placed in five local and regional papers. Additionally, a project web page was developed to provide project information and pertinent information about the scoping workshops. The Little Rock District Facebook page was also used to distribute project information before, during, and after the scoping workshops.

Each notification medium was assigned a unique short uniform resource locator (URL) to direct recipients to the project website for more information. This allowed USACE to track how people heard about the workshops and the master planning process and evaluate the effectiveness of various notification methods for future projects.

2.3.2.1 Direct Mail Notification

On August 7, 2014, 23,755 postcards were mailed to adjacent property owners, private boat slip owners, stakeholders, persons who purchased White River Border Lake fishing permits in Missouri, and those listed on the NRRS reservation list without email addresses. The distribution of postcard recipients is illustrated in **Figure 2-1** by zip code. Of these, 2,143 were classified as invalid addresses.

The postcard notification included information on the MP revision process, the five public scoping workshops locations and dates, how to provide comments, the comment period closing date, and the project web address. The direct mail postcard is included in Appendix C. The postcard resulted in 401 visits to the project website during the comment period.

2.3.2.2 E-mail Notification

An invitation e-mail blast was sent on August 13, 2014, to approximately 3,816 email addresses. These emails were sent to adjacent property owners, private boat slip owners, boat dock builders, stakeholders, and those listed on the NRRS reservation list for whom email addresses were available. Of the total emails sent, approximately 261 were returned as undeliverable. The information in the email blast was the same as the information on the postcard notification. The email blast resulted in 491 visits to the project website during the comment period.

2.3.2.3 Newspaper Advertisements

To invite the public to the scoping workshops and notify people about the comment period, display advertisements were placed in regional and local newspapers around Bull Shoals Lake. Newspaper display ad placement was coordinated through the Arkansas Press Services, Inc., which works with all of the local and regional papers. Display ads ran for one day each. The display ads included the same information as was included on the direct mail postcards, and copies of the published ads are included in Appendix C. Newspaper display ads and the first press release resulted in 238 visits to the project website during the comment period.

Newspaper display ads ran in the following papers and dates:

- Baxter Bulletin on August 6
- Harrison Daily Times on August 6
- Mountaineer Echo on August 7
- Ozark County Times on August 6
- Taney County Times August 6

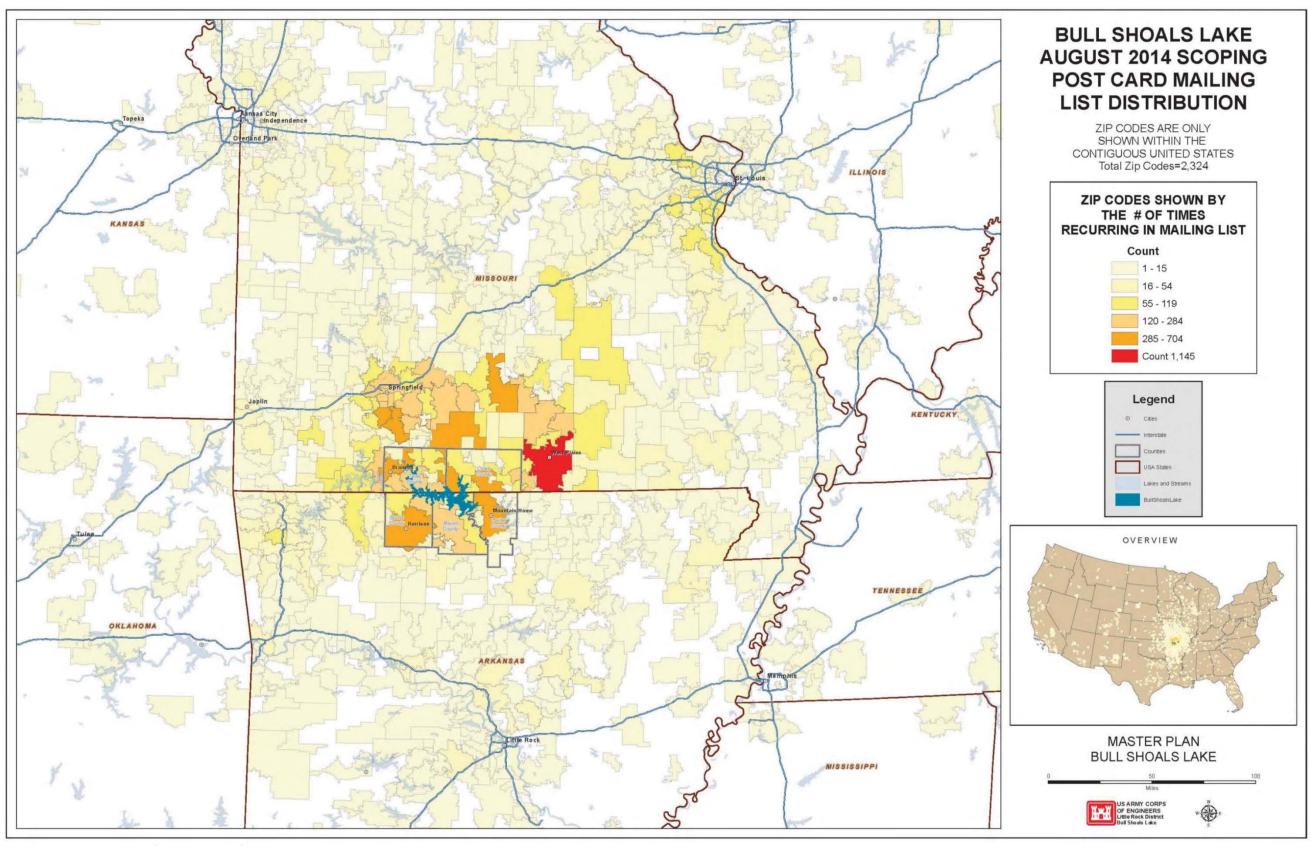


Figure 2-1. Distribution of Postcard Notification by Zip Code

Bull Shoals Lake Scoping Report

2.3.2.4 Project Website

A project website, http://www.swl.usace.army.mil/Missions/Planning/BullShoalsLakeMasterPlan
Revision.aspx, was developed for the MP revision project. The site included information about Bull Shoals Lake, the MP revision process, and the scoping process. Information on the scoping process included the dates and locations of the workshops, how to submit comments, who to contact for more information, and notification of the extension of the comment period. Between August 11 and October 8, 2014, 3,552 people visited the project website.

2.3.2.5 Social Media

The Little Rock District Facebook page was used to distribute project information. Facebook posts included information similar to that found on the project website: information about Bull Shoals Lake, the MP revision process, and the scoping process. Information on the scoping process included the dates and locations of the workshops, how to submit comments, who to contact for more information, and notification of the extension of the comment period. Two posts about the project were targeted to 20- to 60-year-olds as well as the five counties that border the lake. The first post reached 14,967 users in the target demographic, and the second post reached 14,392 users. Social media posts resulted in 982 visits to the project website during the comment period.

In addition, during the week of the workshops, the Facebook page was updated with daily status reports, photos, and information from the workshops.

2.3.2.6 Other Notification Activities

In order to maximize the coverage of the outreach effort for the scoping workshops, a media release was sent to local media outlets using the Southwestern Division, Little Rock District, Mountain Home Media distribution list on August 6, 2014. Copies of the press releases are in Appendix C, and copies of the media coverage are in Appendix H. This first press release was picked up by The Fishing Wire, Dredging Today, Ozark County Times, Taney County Times, Douglas County Herald, and KOLR 10 (Appendix H). Some of these news outlets also reported on the public meetings.

A follow-up press release was sent on September 11, 2014, reminding the public that there was still time to provide comments during the scoping period. The second press release was run by The Outdoor Wire, The Fishing Wire, Branson Tri-Lakes News, Ozark County Times, and the Democrat Gazette.

A third press release was sent out regarding extension of the comment period on October 1, 2014. This final press release was run by Ozarks First.

A You Tube page was also created for the project, which included the 8-minute video about the MP revision project, the process, and the possible land classifications. The You Tube video had 1,175 views during the scoping comment period.

Finally, it was reported that several marina owners passed out comment cards at their entrance gates during the public comment period.

2.3.2.7 Website Statistics

Each type of media notification (e.g., display ads, postcard, email, Facebook page, etc.) provided a different URL or specific web addresses to the project website. This was done in order to gather information on how people found out about and accessed the project website. The following is a list of the number of people

who accessed the website organized by the media notification web address used. In total, the specific project web addresses were used 3,552 times.

First news release and newspaper display ads: 238

Email blast: 491

Postcard notification: 401

Social media (Facebook): 982

Agency letter: 4

Comment cards and poster boards used in the workshops: 94

Second news release and project update: 58

USACE Little Rock District homepage/search engines (Google, Bing): 1,284

2.3.3 Public Scoping Workshops

USACE hosted five public workshops to gather input from the public about the MP Revision and the scope of the environmental analyses to be conducted. Workshops were scheduled in compliance with NEPA guidelines, and locations were selected to reflect equitable geographic coverage. The locations were all within the project area in all five counties adjacent to the lake and were Americans with Disabilities Act (ADA) compliant. The scoping workshops were held in the middle of the public comment period. To provide the greatest opportunity for community participation, workshops were held in both Missouri and Arkansas on different days of the week, with four workshops in the evenings on weekdays and one workshop on a Saturday morning/afternoon.

A total of 776 people signed in at the five public workshops (**Figure 2-2** and **Figure 2-3**). Approximately 88 comment cards were returned at the public workshops, and 3 people spoke to the court reporters that were available to take oral comments. An additional 285 comment submittals were received via letters, email, and mailed comment cards by the close of the public comment period.

Workshop 1: Mountain Home

Friday, August 22, 2014 5:00 to 8:00 p.m. Arkansas State University 1600 S. College St.

Mountain Home, Arkansas *Attendees:* 155 signed in

Comments: 11 comment cards or letters were submitted at the workshop

Workshop 2: Harrison

Saturday, August 23, 2014 10:00 a.m. to 2:00 p.m. North Arkansas Community College 303 N. Main Harrison, Arkansas

Harrison, Arkansas *Attendees:* 76 signed in

Comments: 3 comment cards or letters were submitted at the workshop

Workshop 3: Theodosia

Monday, August 25, 2014 5:00 to 8:00 p.m.

Lutie School

5802 U.S. HWY 160

Theodosia, Missouri

Attendees: 267 signed in

Comments: 36 comment cards or letters were submitted at the workshop

Workshop 4: Forsyth

Tuesday, August 26, 2014

5:00 to 8:00 p.m.

Forsyth Public School

178 Panther Rd.

Forsyth, Missouri

Attendees: 134 signed in

Comments: 17 comment cards or letters were submitted at the workshop

Workshop 5: Flippin

Wednesday, August 27, 2014

5:00 to 8:00 p.m.

Flippin Middle School

308 North 1st St.

Flippin, Arkansas

Attendees: 144 signed in

Comments: 21 comment cards or letters were submitted at the workshop



Figure 2-2 Attendance at the Mountain Home Workshop



Figure 2-3 Attendance at the Theodosia Workshop

2.3.3.1 Public Scoping Workshop Format

The purpose of the public scoping workshops was to conduct NEPA scoping and to initiate public involvement in the revision of the Bull Shoals Lake MP. The public scoping workshops were an open house format (**Figure 2-4**). A short video on Bull Shoals Lake, the MP revision process, and possible land classification categories ran continuously during the workshop. During the workshops, participants had the opportunity to view project display boards, which highlighted the MP revision process, and ask questions or raise concerns directly to project team members stationed around the room. A computer was set up during the workshops with a link to an interactive map of the lake and the current land classifications to facilitate responses to questions about the lake and MP revision (**Figure 2-5**).

Written comments were collected at each workshop in the form of the comment cards and also were accepted by mail, fax, and e-mail after the workshops until the close of the comment period on October 8, 2014.



Figure 2-4. Open House Format at the Flippin Workshop



Figure 2-5 Interactive Map in use at the Harrison Workshop

2.3.3.2 Public Scoping Workshop Materials

Each scoping workshop attendee was offered a one-page fact sheet (Appendix D) and the comment card (Appendix D). The fact sheet provided a brief overview of the purpose and need for the MP revision, information about Bull Shoals Lake, the proposed schedule for the environmental review and MP revision process, and the different land classification categories to be used in the revised MP. The comment card included information on how to comment and allowed attendees to either submit written comments at the scoping workshop or to mail them in after the scoping workshop. The comment card was designed as a self-mailer so that individuals could easily mail comments to USACE if they needed more time to develop their comments after attending the public scoping workshops.

Several display boards were developed and used during the public workshops. The boards provided information on the MP revision process and provided a backdrop for one-on-one question and answers with USACE staff. The boards included:

- How to Comment
- Bull Shoals Lake Master Plan Environmental Assessment, which included the four workshop questions
- Why Revise the Master Plan?
- Issues Potentially Evaluated in the Environmental Assessment
- Master Plan (showing the relationship between the MP and other planning documents)
- Bull Shoals Lake Master Plan Revision Timeline

The exhibit boards are included in Appendix E.

2.4 Comments Received

The public scoping comment period was from August 11, 2014 to October 8, 2014, which provided a 59-day comment period. The end date of the comment period was changed from September 30 to October 8 to allow people who may have commented during the first few days to resubmit their comments because of a problem with the email system that occurred during the first few days. All interested people were provided opportunities to submit written comments at the five scoping workshops as well as via email, fax, or mail. The comment cards distributed at the public scoping workshops were designed to facilitate return of written comments either at the public workshop or via mail later during the public comment period. Email comments could be sent to a project specific email address, which was included on the project website as well as on all of the notice materials distributed. Many workshop participants took multiple comment cards to distribute to friends and family who were not able to attend a workshop in person.

In total, approximately 376 comment submittals (letters, emails, comment cards, or oral comments) from members of the public and 7 comment submittals from agencies were received by the end of the comment period. Copies of all of the public comments submitted during the comment period are included in Appendix F. Copies of agency submittals are included in Appendix G.

Section 3

Summary of Scoping Comments

3.1 Introduction

USACE accepted comments on the Bull Shoals Lake MP Revision throughout the entire scoping period from August 11 through October 8, 2014. Agencies, community groups, members of the public, elected officials, and other interested parties submitted 383 letters, e-mails, comment cards, and faxes during this period. The summary table (**Table 3-1**) provides a tally of the topics discussed in the comments.

It should be noted that the combined numbers of comments listed in the following subsections and the summary table will be greater than the total number of comment submissions because most people discussed multiple topics in their submission. Topics covered in the comments included general comments about the plan and the environmental review as well as answers to the following questions:

- How would you like to see Bull Shoals Lake in 20 years?
- What about Bull Shoals Lake is most important to you?
- What is least important to you?
- What changes, if any, would you like to see at the lake?

This section contains a summary of comments received during the scoping period. The actual comments may be found in Appendices F and G.

3.2 Summary of Comments

All comments were reviewed and categorized. The full text of each comment is included in Appendices F (public comments) and G (agency comments).

Table 3-1 provides a summary of the comments received during the scoping comment period. While this table does not include every comment received, it provides a general summary of the topics most frequently submitted during the comment period. A more detailed overview of comments follows in Sections 3.3 through 3.9. A number of comments were not related to the plan or the environmental review, and these are included in the summary of additional comments in Section 3.7. The full text of all written comments submitted by members of the public or stakeholder organizations is provided in Appendix F. Agency comments are included in Appendix G as well as a transcription of the results of the Post-it® note exercise.

Table 3-1. Summary of Comments Received

abic 3	1. Summary of Comments Received	
How would you like to see Bull Shoals Lake in 20 years?	A Lake With No Changes (Same as Today/Preserved) (44) Clean Water/Water Quality (13) Natural Shoreline/Environment (11) Limited Growth/Controlled Development (9) Not Like Lake of the Ozarks (6) Additional Public Boat Launches (6) More Restaurants/Services on Lake (5) No Additional Restrictions (4) More Boats (4) No New Commercial Development (3) Limited Boat Size/Speed/Noise (3) No Additional Private Boat Docks (3) More Access Routes to Lake (3) Economic Growth and Development (3) Recreational Uses (3) No Large Developments (2)	 Prohibit Development on Proposed Commercial Zoned Areas (2) Removal of Barriers Restricting Lake Access (2) Improved Campgrounds (1) Limited Expansion of Recreational Areas/Facilities (1) Re-opening of Closed Campgrounds (2) Continued Dock and Waterfront Management/Control (1) Individual Ownership Development (1) No Invasive Species (1) Non-Gravel Boat Ramps (1) Limits on Fishing Tournaments (1) Controls for Invasive Species (1) Water Usage Plans (1) Used for Low-Density Recreation (1) Limited Government Control (1)
What about Bull Shoals Lake is most important to you?	 Clean Water/Water Quality (31) Preserving Wilderness (16) Quiet/Peacefulness (16) The Lake Itself (9) Natural Shoreline/Environment (9) Limited/No Development (9) Fishing (9) Limited/No New Docks (7) Recreation (7) Family Friendly (6) Access to the Lake (5) Lake Views (5) Limited Number of Boats (5) Little Traffic (4) 	 Dock and Access Rights (4) Fish/Wildlife Habitat (4) Recreational Opportunities (2) Flood Control (2) Drinking Water (2) New Access Restrictions (2) Controlled Access (1) Fish Stocking (1) Minimum Flow (1) Power Generation (1) Property/Development Rights (1) Removal of Dead Trees (1) Boating (1)
What is least important to you?	 Further Development (10) Commercial Development (7) Minimum Flow (2) New Public Access Points (2) Hunting (2) Power Generation (1) Housing (1) Limitations on Improvements to Dock and Access (1) 	 Maintenance of Public Access Areas (1) Debris in the Lake (1) Shoreline Development (1) Power Boats (1) Additional Restrictions (1) The Water Tower (1)

What changes, if any, would you like to see at the lake?

- Improved Lake Level Management (13)
- Improve/Increase Launch Areas (10)
- No Major Changes (10)
- Economic Growth/More Job Opportunities
 (8)
- Better Maintenance/Improved Lake Access (7)
- More Low Density Zoning (7)
- Improved Dock Management (6)
- Ease Private Dock and Access Restrictions (6)
- Music Creek Park
 Unchanged/Environmentally Sensitive (5)
- Better Maintenance/Improvements at Campgrounds (5)
- Limit Development (5)
- More Private Boat Docks (5)
- All Septic Tanks be Brought to Code (5)
- Wildlife and Habitat Protection/Management (4)
- No Additional Access/Zone Changes to Narrow Areas (4)
- Decrease in High Density Recreation Zoning
 (4)
- Increase Environmentally Sensitive Designated Areas (4)
- Removal of Dead Trees (4)
- Additional/Reopen Campsites (3)
- Minimize/Eliminate Invasive Species (3)
- Improve Water Quality/Ensure Clean Water (3)
- Restriction of Additional Docks (3)
- Opportunities/Development (3)
- Increase No-Wake Zones (3)
- Full Hookups at Recreation Areas (3)
- More Marinas (3)
- Longer Operating Hours of USACE Recreation Areas (2)
- Better Enforcement of Private and Commercial Rules/Regulations (2)
- Improved Protection of Fish Spawning (2)
- More/Improved Hiking Trails (2)
- Designated Swimming Areas (2)
- Drinking Water Supply Storage (2)
- Maintain Low Density Recreation (2)
- No Water Supply Intakes (2)

- Additional Ferry/Bridge (2)
- More Docks (2)
- More Public Docks (2)
- Store/Restaurant at Campgrounds (1)
- Protect USACE-Controlled Lands (1)
- Less Property Restrictions (1)
- Decrease Fishing Tournaments (1)
- Increase No-Wake Zone Signage/Buoys (1)
- Better Protection of Fish Spawning (1)
- More Variety Fish Stocking (1)
- Additional Amenities/Facilities at Recreational Areas/Boat Launch (1)
- Informational Website (1)
- Clearer Lake Maps (1)
- Electronic Water Level Updates (1)
- Horse Trails Along Lake (1)
- Improved Roadway Access (1)
- More Boat Storage on Lake (1)
- Maintain Existing Park Access (1)
- More Coordination Between USACE and Public (1)
- Refined Buffer Zones (1)
- Agricultural Leasing of Lands (1)
- More Patrol/Safety (1)
- No Manmade Ponds or Feed Plots for Deer
 (1)
- No Resort Assistance (1)
- No Additional Public Boat Launches (1)
- No Additional Commercial Docks (1)
- More Wilderness Campgrounds/Hiking Trails
 (1)
- Increase Foot Trail Length Limit (1)
- No Additional Boat Slips (1)
- Approved Septic Systems for New Development (1)
- Water Trails for Canoe/Kayaks (1)
- Music Creek Low-Density Recreation (1)
- Restaurant Access from Water (1)
- More AAV Permits (1)
- Prohibit Additional Slips (1)
- Improvements to Existing Resorts (1)
- ATV Trail to Docks (1)
- No New USACE Recreation Areas (1)

Additional Comments

- Fish and Wildlife and Habitat Protection/Management (2)
- Pollution Control (2)
- Undeveloped Land Designated as Environmentally Sensitive (2)
- Protect Tumbling Creek Cavesnail Habitat (2)
 Improve Evaluation of Park Effectiveness (1)
- Show Available Dock Permits (2)
- Improved Management of Dock Agreements
 No Additional Restrictions (1)
- Classify Big Creek Arm as Environmentally Sensitive (1)
- Keep Campgrounds (1)
- Clean Water (1)
- Pollution from Boats (1)

- Objective Approval of Dock Permits (1)
- Include Other Lakes (1)
- Trout Mortality (1)
- Clearer Dock Permit Requirements (1)
- Specific Updates to the Current MP (1)
- Additional Lodging (1)
- Additional Parking to Access Docks (1)
- Addition of Other Fish Species (1)
- Better Notification of Changes (1)
- Leasing Campsites at Beaver Creek Marina (1)

3.3 Comments Related to Question 1: How Would You Like to See Bull Shoals Lake in 20 Years?

The most frequent response to Question 1 was that people want to see no changes to Bull Shoals Lake over the next 20 years (**Table 3-1**). Many indicated a desire for the lake to be the same as it is today, emphasizing their desire for a natural shoreline with limited growth and development and the wilderness quality that the lake currently presents to visitors. A total of 44 respondents indicated a desire for no changes to Bull Shoals Lake. In addition, 11 respondents indicated a desire to preserve the lake's shoreline, and 9 respondents indicated a desire for limited growth and controlled development.

In addition to no change, 13 respondents indicated they would like to see the water quality of Bull Shoals Lake at least as good as it is today. Water quality-based comments also included interest in enforcement of regulations regarding sewage and septic systems.

Six respondents indicated they do not want to see Bull Shoals Lake become more similar to Lake of the Ozarks in 20 years. Most indicated that this correlates to a desire for clean water, limited development, preservation of wildlife and habitat, and a family-friendly atmosphere.

There were six respondents who indicated they would like to see additional public boat launches around the lake in the future. In most cases, these comments were based on the perceived lack of available public boat launches. Additionally, some respondents indicated a desire to see more restaurants, services, and boats on the lake.

Comments related to no changes to the lake in the future included requests for no additional restrictions as part of the MP update and associated plans, specifically with regards to property and dock improvements, including access to docks, no new commercial development, no large developments around the lake, limited expansion of recreational areas and facilities, no additional private boat docks, and limits on the size and speed of boats allowed on the lake. Some respondents also had no desire to see development on existing commercial zoned areas and for the lake to be used primarily for low-density recreation.

There were a few comments related to future development and recreational activities on the lake, which included requests for development and economic growth in the towns around the lake, which are made up predominately of retirees, to attract and maintain a younger population. Other related comments included a preference for an increase in the number of restaurants and other services on the lake, increase in recreational uses on the lake, removal of barriers restricting lake access, more access routes to the lake, and improvements to or reopening of campgrounds.

Other issues only raised once included continued dock and waterfront management, a desire for individual ownership development only, a desire for no invasive species and better controls on invasive species, a desire for non-gravel boat ramps, limits on fishing tournaments, and development of water usage plans if such plans are not already in place.

3.4 Comments Related to Question 2: What About Bull Shoals Lake is Most Important to You?

The top response to what is most important about the lake was clean water and maintaining the current water quality of the lake (**Table 3-1**). Many responses commented on how clean the water was at the lake, which makes it enjoyable for swimming and other recreational activities. These responses indicated that maintaining the current water quality of the lake was of most importance. Responses regarding water quality included comments about the need for enforcement of strict sewage and septic system regulations as well as monitoring run-off water and controlling the quality of water entering the lake from surrounding communities. While issues, such as controlling the water entering the lake and regulations regarding septic systems, may not be directly addressed by the MP, these responses indicate the importance of this topic to lake constituents.

Preserving the wilderness quality and the quiet and peacefulness of the lake were the second most important characteristics of the lake to respondents, with 16 responses each. Many respondents indicated that limited or no new development of the lake should occur in the future in order to preserve the wilderness and tranquility of the lake. This is also related to the third most important feature (nine responses each), which identified the lake itself, the natural shoreline and/or the natural environment, and the limited development, as the most important. A few responses specifically identified fish and wildlife habitat as an important aspect of the lake.

Aspects related to recreation also had a number of responses that specifically identified fishing, recreation, or the family-friendly atmosphere of the lake as the most important. The importance and preservation of the family-friendly atmosphere of the lake was a recurring comment. Other related comments included the importance of access to the lake and views of the lake. Many of the respondents specifically indicated that maintenance of existing access and creation of additional access to the lake and docks was important because some access routes are overgrown with vegetation or are too steep or narrow for seniors or children to use.

A number of responses indicated that the limited number of docks on the lake is an important part of the lake experience and that no new docks should be allowed. Some of these responses were related to the importance of the tranquility/quietness and limited development of the lake. Comments related to the limited number of docks on the lake included limiting the number of boats on the lake as an important aspect. Others identified the limited amount of traffic as another important aspect of the lake.

A few responses identified the ability to build docks and lake access as being an important aspect about the lake. Responses specifically mentioned a desire to maintain and/or create access to the lake from private property beyond the established limits on access length and the desire to extend or build new private docks.

Other issues only raised once or twice as an important aspect of the lake included recreational opportunities, flood control, drinking water, restrictions or stricter control on new access, fish stocking, maintenance of minimum flows, generation of power from the lake, property rights, the removal of dead trees, and boating.

3.5 Comments Related to Question 3: What about Bull Shoals Lake is Least Important to You?

The most frequent responses to what is least important about the lake were further development followed by commercial development (**Table 3-1**). Most of these responses were from people who desired no changes to Bull Shoals Lake over the next 20 years. Other responses identified as least important also included maintaining minimum flows, new public access points, hunting, power generation, shoreline development, additional restrictions/limitations, debris in the lake, power boats, and the water tower. Compared to the other questions, this question received fewer responses.

3.6 Comments Related to Question 4: What Changes, if Any, Would You Like to See at the Lake?

Responses to this question covered the widest variety of topics, with many respondents expressing opposite views from other respondents. The most common response to Question 4 was related to improved lake level management (13 responses). Some respondents identified that fluctuations in lake levels have damaging effects on trees and vegetation along the shoreline and impede recreational activities. Additionally, many were concerned that extremely low lake levels affect the use of docks and boat ramps. Several respondents indicated a desire for a consistent water level in the future. Respondents had different opinions regarding the optimal minimum water elevation, with some requesting an elevation set at 659 feet and others requesting the elevation be kept at 655 feet.

Two topics were the second most frequent with 10 responses each. One of these topics was related to improving existing boat launch areas and/or increasing the number of boat launches. Some respondents commented that paving gravel boat ramps would be a desirable change. Some of the comments on improving boat launches were also related to lake levels, which may impede the use of boat ramps. The second topic was the request for no major changes to the lake or zoning. Many with this request also indicated a desire for the lake to be the same as it is today in response to the first question.

Many respondents expressed that economic growth that would create job opportunities or additional limited development is needed in order for the area to thrive (eight responses).

Many respondents specifically requested better maintenance of existing lake access trails and roads and/or improved access to the lake and docks because some access routes are overgrown with vegetation or too steep or narrow for seniors or children to use (seven responses).

Many respondents requested that more of the area around the lake be changed to a Low Density land classification in the MP revision (seven responses). Other comments related to limiting development or

land classification changes included limiting future development, leaving Music Creek Park unchanged and designated as Environmentally Sensitive, no additional access or zone changes along narrow areas of land, decreasing the amount of land proposed for High Density Recreation, and increasing the area designated as Environmentally Sensitive.

Several comments were received related to docks and dock management, which included requests for improved management of docks calling for equal enforcement of USACE guidelines, easing of private dock and access restrictions, increasing the allowable number of private docks, and restricting additional docks.

Other top responses identifying changes they would like to see at the lake included better maintenance of or improvements to campgrounds, requests that all septic tanks be brought to code, additional wildlife and habitat protection and/or stricter management, permission to remove dead trees on private property and/or removal of dead trees on public land, development of more campsites and/or the reopening of closed campsites, control or elimination of invasive species, improvements to water quality; creation of opportunities for development, an increase in areas on the lake designated as no-wake zones, full hookups at recreation areas, and the creation of more marinas.

Many comments were in opposition to each other. For example, many respondents expressed a desire to limit development and keep the lake unchanged while others would like to see more opportunities for economic activity and development. However, the overarching tenor of the comments was that the existing conditions should be maintained.

3.7 Additional Comments

Most respondents used this space on the comment form to convey additional suggestions for improvements to Bull Shoals Lake. Comments contained in letters or emails that did not directly relate to Questions 1, 2, 3, or 4 are also summarized in this section. Many commenters answered Question 4 with their primary idea for improving the lake and then added additional suggestions in the additional comment space at the end of the comment card. There were also a wide variety of additional comments with no more than two responses regarding the same topic.

Some of the topics that had two responses included protection of fish and wildlife habitat or improved management, improvements to pollution control, designation of undeveloped land as Environmentally Sensitive, protection of Tumbling Creek cavesnail habitat, and improved management of dock permits/agreements.

There were also a number of comments regarding specific areas around the lake. The number of times a comment was raised by a different respondent is noted in parenthesis.

- Change designation of Music Creek Park to Environmentally Sensitive (5)
- Change designation of Music Creek Park to Wildlife Management Area or Low Density Recreation (3)
- Change designation of Big Music/Little Music/Dry Music Creek Park to Environmentally Sensitive (1)
- Classify riparian corridor lands along the Big Creek Arm of Bull Shoals as Environmentally Sensitive to protect (1)

- USACE lands on the west side of Big Creek from approximately the mouth of Hampton Hollow downstream to a point about 1,200 feet downstream of the Highway U bridge over Big Creek should be designated as critical habitat for the Tumbling Creek Cavesnail. (1)
- Install 50 amp service option at all campsites and another air conditioned, four-stall family bathroom on the lower road at Beaver Creek Marina. (1)
- Expand and improve boat launch area at Buck Creek Park. (1)
- Buck Creek dock agreement appears to be more stringent than Lakewoods Resort's dock agreement.
 (1)
- Property owners located on MC 163 just before Jones Point S29 T21N R16W, Marion County request
 a change in zoning to retain dock approved cove and right to a path. (1)
- Keep 10 acres of land located at latitude 36°29'30.24" N longitude 92°35'+9.38" W as Low Density and then zoned for private boat docks when SMP is revised. (4)
- The undeveloped commercial (red) locations that are marked on lake map should be re-zoned to prohibit development. (1)
- Add parking, public docks, port-a-potties, and picnic tables with shade at boat launch areas and at primitive lake access points, specifically the boat launch at Jimmy Creek, off MC 8050 and the launch area at Yokum Bend. (1)
- Improve roads to lake access points in Marion County. (1)
- Change the designation for the peninsula that juts out into the water opposite Bull Shoals boat dock from high-density use to natural undeveloped land. (1)
- Re-open the old CCC road that must be used to access USACE land at the end of the peninsula that juts out into the water opposite Bull Shoals boat dock to the public. (1)
- Revise land use designation of 138 acres of USACE land fronting properties located at 1448 Sanders Rd., Kissee Mills, MO 65680 and 351 Collier Rd., Kissee Mills, MO 65680 from Limited Use to Environmentally Sensitive. (1)
- No additional access or no zone changes between markers 33 and 35 and between 37 and 38. (1)
- No additional access or no zone changes between markers 33 to 39 and above to Powersite Dam with specific focus between markers 33 and 35 and between 37 and 38. (3)
- Build a bridge between the Town of Bull Shoals and Ozark Isle. (1)
- The land area bordering Big Creek in the vicinity of Bear Creek Hollow has significant environmental concerns, which should be studied thoroughly. (1)
- More restrictive zoning on the Big Creek arm near the Big Creek Resort. (1)
- Enlarge docks at the cove and increase parking near Lost Mine Residential Airpark. (1)

- Open zone 283 for dock access. (1)
- Maintain a stable lake level above mile marker 34 during the fish spawning season. (1)
- Improve the boat ramp and add a courtesy dock in the Woodard area at the end of Moore Bend Road, Cedar Creek, Missouri. (2)
- Redevelop the boat ramp and/or add a boat dock at Jimmie's Creek. (1)
- No changes to the upper Missouri arm above marker 33. (1)

3.8 Comments Related to Resource Categories and Potential Impacts

Comments were divided into resource categories to allow an overview of potential impacts that should be evaluated during the NEPA evaluation of the proposed Master Plan revision. These categories and the number of comments received for each topic are listed in Table 3-2, below. It is important to note that many comments were related to multiple resource categories while other comments were not specifically related to changes in the Master Plan. Therefore, the total number of comments in the table does not reflect the total number of comments received.

Table 3-2. Summary of Comments by Resource Category

Table 3-2. Summary of Comments by Resource Category				
es	Land Use (115)	Noise (19)		
gori	Project Operations (82)	Traffic and Transportation (9)		
ıteg	 Biological Resources (61) 	 Fiscal and Economic (11) 		
Resource Categories	Water Quality (60)	Aesthetics (5)		
l 3	Recreation (56)	Energy Resources (2)		
108	 Parklands and Community Facilities (48) 	Safety and Security (1)		
Re	■ Hydrology (21)			

3.9 Agency Comments

Seven agencies submitted comments during the scoping period. These submissions are in addition to the comments received during the priorities exercise as noted on the Post-it® notes at the workshop and are the official agency comments. The priorities exercise as noted on the Post-it® notes and the official agency letters and emails are included in Appendix G. Agencies that commented during the comment period included:

- U.S. Department of Energy, Southwestern Power Administration
- U.S. Environmental Protection Agency, Region 7
- U.S. Fish and Wildlife Service (2 different letters)
- Arkansas Department of Parks and Tourism
- Arkansas Game and Fish Commission
- Arkansas Natural Heritage Commission
- Arkansas Natural Resource Commission

In addition, the Arkansas Department of Finance and Administration, which acts as the state clearinghouse for the Arkansas Project Notification and Review System, distributed the notice to state agencies. As part of that process, the Arkansas Natural Resource Commission indicated that it supported the project but did not have any comments, and the Arkansas State Highway and Transportation Department indicated that it did not have any comments.

Most of the topics raised by the agencies that provided comments were also covered in the comments discussed in the previous sections. Additionally, agency comments are included in the totals in **Table 3-1**. Agency comments not covered in previous sections, as well as comments regarding specific areas of the lake, are summarized in this section. The full text of the agency comments is available in Appendix G. Comments not covered in earlier sections or regarding specific areas of the lake include:

- Comply with Clean Water Act Section 404(b)(1)
- Protection of threatened and endangered species and habitat through best management practices
- Assessment of the potential for adverse effects to Tumbling Creek cavesnail and its designated critical habitat
- Tourism and recreational opportunities as priorities
- Improvement of outdoor recreational facilities
- Updates to the MP should not negatively affect hydroelectric power operations at the lake
- Concerns regarding limits to fishing opportunities
- Creation of shallow water fish habitat areas near shore

There were also a number of comments not related to the MP revision regarding general lake operations, which are summarized below.

- Consideration of major rehabilitation of hydroelectric units
- Continued notification to developers and landowners regarding water level fluctuations
- Protection of species and habitats of state conservation concern
- Identification of potential partnership opportunities with the Arkansas Natural Heritage Commission

Section 4

Next Steps: MP Revision Process

The purpose of scoping is to provide an opportunity for agencies and the public to comment on the purpose and need, the range of alternatives proposed for analysis, and to help the project proponent identify issues that should be evaluated in the NEPA document. USACE also used the public scoping process as an opportunity to gain feedback from the public regarding the scope of the MP revision.

4.1 Next Steps

The four questions were designed to help USACE elicit input not only on elements of the NEPA process but also on topics of interest to the public and agencies that may be revised or updated in the new MP. USACE will continue to work closely with agencies and stakeholder groups to address issues identified through scoping as the draft MP is developed and evaluated. An EA will be prepared to evaluate potential impacts from changes in the MP. However, an EIS would be prepared if significant environmental effects are identified during preparation of the EA as a result of the MP revisions. Both the draft MP and the EA will be made available for review and comment. It is anticipated that this public review would occur in the summer of 2015.

Individual responses to comments provided during scoping are not developed; rather, the draft MP revision that will be provided for review and comment will address comments received in a global manner. Where consistent with the purpose of an MP and where possible under the planning mechanisms available for an MP, USACE will incorporate the feedback and suggestions provided through the scoping comments.

4.2 Comments Related to Question 1

Question 1 "How would you like to see Bull Shoals Lake in 20 years?" provides direction to USACE on the MP vision and on issues of concern to lake users and stakeholders that should be evaluated through the NEPA process. Issues related to water quality, development, and protection of the natural shoreline ranked highly among the concerns raised in response to this question. These resource categories will be addressed in the draft MP revision, and potential impacts to these resource categories will be evaluated in the NEPA document.

4.3 Comments Related to Questions 2 and 3

Question 2 "What about Bull Shoals Lake is most important to you?" and Question 3 "What is least important to you?" invited respondents to prioritize issues, features, or qualities of the lake experience that were important. This question provides insight both into issues that should be addressed in the MP revision and that should be evaluated in the NEPA document. Top concerns were related to water quality, preservation of wilderness/natural environment, and noise (preserve quietness). The top concern related to what was least important was further development.

4.4 Comments Related to Question 4

Question 4 "What changes, if any, would you like to see at the lake?" helps USACE identify the top priorities for action, whether through the MP revision or other means. Responses to this question included

a wide variety of issues with no more than two responses regarding the same topic such as protection of fish and wildlife habitat or improved management and improvements to pollution control. Therefore, there is not a single high priority issue identified by commenters. Not all of the items identified in the responses to this question may be addressed through the mechanism of the MP. Some issues may be better addressed through a subsequent update of the SMP, which is planned to occur as funding becomes available. Other issues may be undertaken through other initiatives. For example, managing aging septic systems that may impact lake water quality is beyond the direct control of USACE, but it may be possible that sufficient public interest in this topic could lead to innovative partnerships between USACE, local governments, and stakeholder groups that could lead to new funding sources and solutions at local, regional, and national levels.

Appendices

Appendix A Agencies and Organizations Notified of Scoping

Appendix B Agency Notification
Appendix C Notification Materials

Newspaper Display Ads Direct Mail Postcard

Email Blast
Press Releases
Facebook Page
Bulletin Board Flyer
Scoping Workshop Materials

Appendix D Scoping Workshop Materials

Scoping Fact Sheet Comment Card

PowerPoint Presentation (agency meeting only)

Appendix E Scoping Workshop Exhibit Boards

Appendix F Public Scoping Comments
Appendix G Agency Scoping Comments

Agency Scoping Workshop Notes, Priorities Exercise Results

Agency Comments

Appendix H Media Coverage

Appendix A

Agencies and Organizations Notified of Scoping

Agencies

- Arkansas Department of Environmental Quality
- Arkansas Department of Finance and Administration, State Clearinghouse
- Arkansas Department of Health
- Arkansas Department of Parks and Tourism
- Arkansas Forestry Commission
- Arkansas Game and Fish Commission
- Arkansas Highway Commission
- Arkansas Historic Preservation Program
- Arkansas Natural Heritage Commission
- Arkansas Natural Resources Commission
- Arkansas Waterways Commission
- Baxter County
- Boone County
- Caddo Nation
- Clay County
- Federal Emergency Management Agency, Region VI
- Fulton County
- Izard County
- Marion County
- Missouri Department of Conservation
 - o Southwest Regional Fisheries
- Missouri Department of Natural Resources
 - o Main Office
 - State Historic Preservation Office
 - Southwest Regional Office
- Missouri Department of Transportation
 - Southwest Office

- o Southeast Office
- Missouri State Emergency Management Agency
- Missouri Stream Team Watershed Coalition
- National Park Service, Midwest Region
- Osage Nation
- Ozark County
- Quapaw Tribe of Oklahoma
- Southwestern Power Administration
- Southwestern Power Resources Association
- Taney County
- US Department of Agriculture, Natural Resources Conservation Service
- US Department of the Interior, Office of Environmental Policy and Compliance
- US Environmental Protection Agency
- US Fish and Wildlife, Arkansas Ecological Services Field Office
- US Fish and Wildlife, Missouri Ecological Services Field Office
- US Forest Service, Ava/Cassville/Willow Springs
- US Geological Survey
- White River Valley Historical Society

Organizations

Resorts

- Batty's Resort
- Big Creek Resort
- Biltmore Resort
- Black Oak Resort
- Blue Waters Resort
- Bull Shoals Lake Resort
- Cedar Creek Cove Resort

- Chit-Chat-Chaw Resort
- Coon Creek Resort
- Captain Jacks Resort
- Deer Run Guest Houses and Cabins
- Edgewater Resort
- Fin N' Feather Resort
- Fish Un Time Resort

- Hidden Bay Resort
- Holiday Shores Resort
- Howard Creek Resort
- Indian Point Resort
- Lake Time Resort
- Lakewoods Resort
- L-BO Bend Resort
- Lone Pine Resort
- Noland Point Resort
- North Shore Resort
- Oak Ridge Resort
- Persimmon Point Resort
- Pinder's Resort
- Red Arrow Resort
- Ridgecrest Resort
- Ridgewood Resort
- Sister Creek Resort
- Spring Creek Resort
- Tall Timbers Resort
- Thunder Bay Resort
- Trimble Creek Lodge
- Tucker Hollow Lodge
- Turkey Creek Ranch
- Twin Forks Resort
- Waterfront Resort

- Wing & Fin Resort
- Wood's Landing Resort

Marinas

- Beaver Creek Boat Dock
- Branson Highway K Marina
- Buck Creek Boat Dock
- Bull Shoals Landing Inc.
- Highway 125 Boat Dock
- Lakeview Cove Marina
- Oakland Boat Dock
- Pontiac Boat Dock
- Sugarloaf Harbor Marina
- Theodosia Marina-Resort
- Tucker Hollow Boat Dock

Appendix B Agency Notification



DEPARTMENT OF THE ARMY

LITTLE ROCK DISTRICT CORPS OF ENGINEERS POST OFFICE BOX 867
LITTLE ROCK, ARKANSAS 72203-0867

August 5, 2014

Planning and Environmental Division Environmental Branch

«FIRSTNAME» «LASTNAME» «TITLE» «AGENCY» «ADDRESS» «CITY», «STATE» «ZIP»

Dear «SALUTATION» «LASTNAME»:

The Army Corps of Engineers (Corps), Little Rock District, is revising the Bull Shoals Lake Master Plan, which was last updated in 1975. Pursuant to the National Environmental Policy Act (NEPA) of 1969 (P.L. 91-190) an Environmental Assessment (EA) of potential impacts of the draft plan will also be prepared. Your agency is invited to attend an agency scoping meeting to provide comments and input to assist the Corps with development of the Master Plan and the preparation of an EA under NEPA.

The Master Plan guides the management of government-owned and leased lands around the lake. Decisions about land use classifications in the Master Plan may affect future management of natural resources and recreational opportunities. Input from the agencies and the general public will help define the needed revisions to the draft plan, which is scheduled for public review in the summer of 2015.

The purpose of the update is to bring the Master Plan into compliance with current Corps policies and regulations, identify usage trends and customer needs, and balance shoreline uses with natural resource management. Updates to the plan are expected to review current management practices of the lake and to take advantage of current technologies. Your agency has been identified by the Corps as one that may have an interest in this project. The land classifications established through the Master Plan may have important implications for surrounding residential communities, businesses, parks, and natural areas. As a result, the Corps is requesting your input and agency's expertise to assist in the development of an updated Master Plan and the preparation of an Environmental Assessment as required by NEPA and Engineer Regulation ER 200-2-2 "Procedures for Implementing NEPA".

The agency scoping meeting will be held on the following date and location:

• Thursday, August 21 from 2pm to 4pm at the Corps Project Office located at 324 West 7th Street, Mountain Home, AR 72653 Phone #: 870-425-2700

The planning process will include an analysis of potential effects on the natural and social environment, including fish and wildlife, recreational opportunities, economics, land use, cultural and historic resources, aesthetics, and public health and safety. The Corps is involving agencies and the public in the planning process for both the Master Plan update and the NEPA analysis.

If you are unable to attend this meeting, you may also attend one of several public scoping meetings regarding the master plan update. Information on the scheduled public meetings is at: http://go.usa.gov/5JTz.

In addition to participation in the scoping meeting, your agency may also submit comments via mail, email, or fax with attention to: Dana Coburn, Chief, Environmental Branch, Planning and Environmental, USACE, Little Rock District, P.O. Box 867, Little Rock, AR 72203, Fax: (501) 324-5605, Email: CESWL-BSMasterPlan@usace.army.mil, Website: http://go.usa.gov/5JTz. Written comments must be postmarked, e-mailed, faxed, or otherwise submitted by September 30, 2014. If we do not hear from you within this time period, we will assume your agency has no comments at this time.

If you have any questions regarding this invitation please contact Dana Coburn, Chief, Environmental Branch, Planning and Environmental at (501) 324-5601 or via email at dana.o.coburn@usace.army.mil.

Sincerely,

Dana Coburn, Chief, Environmental Branch Planning and Environmental USACE, Little Rock District

Appendix C Notification Materials

Newspaper Display Ads Direct Mail Postcard Email Blast Press Releases Facebook Page Bulletin Board Flyer "Doth are vying for ward 2, Position 2 in the small town. The deadline to file for

municipal office is Aug. 15 Candidates who have filed so far include:

Baxter County

Big Flat

sition 1

Briarcliff

» Eugene Hubka, mayor » Collette K. Olomon, Ward 2, Position 2

» Sharon Fernimen, Po-

» Brenda M. Ward 3. Position 2 Mountain Home

Lakeview

» Dennis A.

Ward 1, Position 2

Ward 2, Position 2

Ward 3, Position 1

» William J.

Position 1

» Bob Devecki, mayor

» Charles H. Birmes,

» Ann E. Manley, Ward 2,

» Kenneth R. Barton,

» Brian Plumlee, clerk

Position I Behling,

Svehla,

Newell,

Norfork » James Reeves, mayor » James M. Prescott, mayor

sition 2 » Paul Beavers, Ward 3, Position 1

» Eric Stover, Ward 1, Po-

» Frankie Baker, Ward 3, Position 1

» Betty Baker, Ward 3, Position 2 Salesville

» Tim D. Mayfield, may-

» Bill Stahlman, mayor » Marty Nickels, Ward 2, Position 1

» Phil Friese, Ward 2, Position 2

» Anna Harper, Ward 3, Position 2

Flippin

» Jerald Marberry, may-

» Danna J. Hunt, mayor » Heith Hogan, mayor Summit

» Tobey Norberg, mayor

Mountain Home Lions Club, noon &

Narconon free assessments or referrals, (800) 431-1754

LOCAL BRIEF

Norfork High School registration dates

NORFORK - Registration for Norfork High School 10th graders will be at from 9-11 a.m. today. New students will register from 9-11 a.m. Thursday.

For more information, call the school district at 499-7191.

- From submitted report

STATE BRIEFS

Woman charged in son's death

DANVILLE (AP) - An Arkansas woman has been charged in her 10-monthold son's death after investigators say she and her husband took him into a rugged part of the Ouachita Mountains while having drug-induced hallucinations.

Twenty-one-year-old Brooke Sueann Floyd was charged Tuesday with manslaughter. She posted bail on a previous child endangerment charge and remains free. She's due in court Thursday.

Her son, Harper, and husband Brian were found dead last week after a four-day search in an area about 80 miles west of Little Rock. Yell County Sheriff Bill Gilkey says Harper died of "exposure and abandonment.

An affidavit says Floyd initially told investigators she and her husband were being chased, but later told a sheriff's captain the couple had fed off each other's hallucinations.

Her lawyer says she's not guilty.

Police dog escapes pen, bites 2 neighbors

LITTLE ROCK (AP) -Police in Little Rock say a police dog managed to escape his pen at a home in Saline County and bite two

US Army Corps

of Engineers

neighbors.

Set. Cassandra Davis says the dog apparently jumped a 6-foot-tall privacy fence on Monday and crossed the street where he bit the neighbors.

The condition of the two victims was not released – but Davis says at least one was hospitalized.

Davis says the dog bite is being treated as a vicious dog bite and the dog will not be allowed to leave his home for 10 days.

Davis says the dog is a Dutch Shepherd and has been with the Little Rock department for about three years.

Van Buren loses rural development status for loans

VAN BUREN (AP) --- A western Arkansas city has lost its rural development status for home loans.

The Southwest Times Record reports families looking to build homes under rural development loans will have to search for property outside of Van Buren city limits.

According to Karen Phillips with a western Arkansas development council, the city had been at risk of being cut from the program because of its population of 23,000.

Phillips says she thought the city could still meet the program's requirements after a federal farm bill was signed into

law in February.

It raised the population number for loan eligibility up to 35,000.

But Phillips says another stipulation in the law makes the city ineligible because areas have to be "rural in character" to qualify.

Pine Bluff man heid in Texas triple slaying

PINE BLUFF (AP) - Police say a 21-year-old from Arkansas has been arrested in connection with a triple slaying in Texas.

The Arkansas Democrat-Gazette reports police say Justin Smith of Pine Bluff has been arrested on a charge of capital murder of multiple persons and is being held in the Dallas County jail on a \$1 million bond.

Smith is a student at the University of Arkansas at Pine Bluff, where he is studying agriculture.

Dallas police say Smith admitted killing three people Saturday during an argument at a house where drugs are sold.

They say Smith also shot another person in the head, but she survived. Smith's family issued a written statement express-

ing condolences to the victims' families. Online jail records don't show an attorney for

USDA says Arkansas

Smith.

Bull Shoals Lake Master Plan Revision

Attend A Public Scoping Workshop

Please drop in at any time during the following scheduled times:

Friday, August 22, 2014 | 5 pm - 8 pm

Arkansas State Sheid Center | 1600 S. College St., Mountain Home, AR

Saturday, August 23, 2014 | 10 am - 2 pm

North Arkansas Community College | 303 N. Main, Harrison, AR

Monday, August 25, 2014 | 5 pm - 8 pm

Lutie School | 5802 U.S. HWY 160, Theodosia, MO

Tuesday, August 26, 2014 | 5 pm - 8 pm

Forsyth Public School Cafeteria | 178 Panther Rd., Forsyth, MO

Wednesday, August 27, 2014 | 5 pm - 8 pm

Flippin Middle School Cafeteria | 308 North 1st St., Flippin, AR

All facilities are accessible to persons with disabilities

The Army Corps of Engineers, Little Rock District, plans to update the Bull Shoals Lake Master Plan. The Master Plan guides

the classification and management of lands around the lake edge and may affect future recreational opportunities and natural

resource management. Pursuant to the National Environmental Policy Act (NEPA) an Environmental Assessment of potential

impacts of the draft plan will also be prepared.

For current information and to submit comments, please visit: http://go.usa.gov/5Jqx

Attend one of the five public workshops to learn the details of the master planning process and provide your input to the

master plan vision for future land use and management along the shorelines of Bull Shoals Lake. An informational video will be

shown continuously throughout each workshop and staff will be available to answer questions

Your input will help define the Bull Shoals Lake Master Plan Update scheduled for public review in the summer 2015,

farmers markets grow to 97

LITTLE ROCK (AP) -Records from the U.S. Department of Agriculture show the number of farmers markets in Arkansas has more than tripled over the past decade.

The Arkansas Democrat-Gazette reports the number of farmers markets has swelled from 28 in 2004 to 97 in 2014.

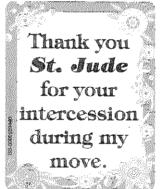
Five markets were added this year. That makes Arkansas'

growth the sixth-highest in the country.

Zachary Taylor with the state's agriculture department says relaxed regulations and a desire for local food have expanded established markets and created new ones.

A 2011 law allowed individuals to sell homemade products without oversight from the state's health department.

It allows leftover products to become a new



source of revenue at farmers markets.

Taylor says the law

opened a way for farmers to sell jellies year-round from leftover fruit.

OPETHEPRESS Lawn, Tree Service

MARK'S ALL Seasons. Mowing, bush and hedge trimming, tree pruning, backhoe, bushhog clearing. (870)491-5526 or (870)656-5897.

General Employment

ACADEMIC ADVISOR - PART-TIME ASUMH seeks qualified applicants for a part-time Academic Advisor. A

bachelor's degree and one year of relevant experience is required. Hourly rate of pay is \$10.00. Application deadline is August 13th. For more information and instructions on how to apply. visit www.asumh.edu.

EOÉ/AA

A.I.D. Temporary Services, Inc is accepting applications for: Part Time Medical Receptionist, Insurance Clerks, Experienced Purchasing /Data Clerk (Flippin area), Mig Welders, Industrial Painters, Fabricators, Exp. Body shop, Assemblers, Housekeepers 1st shift, Fiberglass Positions for 1st & 2nd shifts, and General Laborers. Apply to 1219-5 Commerce Dr. Most Positions Temp to

Medical office assistance. Computer experience with Excel-Non-smoker. Send resume to fax (870) 425-0796 or mail P.O. Box 1716, Mountain Home, AB 72654

Medical, Healthcare

Hire! No Fee to You!

Phlebotomist Medical office looking for

a Phlebotomist. Experience with some receptionist duties, plus computer/data entry. Email resume to employmentMH@gmail.com

Farmers Market

4X5 ROUND bales good hay, \$25 bale, 870-421-2046 or 870-404-

Furniture

BUNK BED frame with ladder, box springs, twin size. \$300. (708)308-7695 ask for Rob.

OAK TABLE and 6 chairs with 24" leaf. \$250 OBO (870)425-4497

SOFA AND Inverseet sidetrack mass bought new in February, \$700 OBO (870)425-4497

Garage Sales

DOWNSIZING, WATCH for sale Friday, Saturday, Mitchell Gardens, 1011 Old Military Road. Antiques, retro, furniture, houseware,

NEIGHBORHOOD GARAGE sale, 3 families. Thursday, Friday, Saturday 8-?, 201 North, left on CR 25 to CR 39. Something for everyone. Don't miss it!

THURSDAY, FRIDAY, Saturday, at 3005 E. 1st Street, Indian Creek. Hours 7:30-11:00 AM No early sales. List of items https://dl.dropboxusercontent.com/u/41543064/MSale. doc Fishing, boating, tools, lawn,

SELL YOUR STUFF IN CLASSITIEMS SOLUTION

Miscellaneous

HUSQVARNA/VIKING Designer I sewing machine, excellent condition, \$1,000 OBO. (870)431-8294.

Musical instruments

ROCKWOOD DRUM set, 6 piece with seat, like new \$300. (708)308-7695 ask for Rob.

MALE POODLE pups, 8 weeks old, purebred, no papers. \$350. (417)543-3757

Sporting Goods, Guns

ALL KINDS OF FISHING TACKLE WANTED, Lures, Rods, Reels, Tackle boxes. Fish and game mounts. Knives, 421-3406, 404-5781.

BROWNING GUN safe, large capacity, \$800. (870)405-8887.

Condominiums for Sale

1500 SQ, ft. 3 bedroom, 2-1/2 bath townhouse, swimming pool, back yard, plenty of cabinets, \$55,000. Cherokee Village. (870)404-9145.

Homes for Sale

3 BEDROOM, 2 bath brick, garage, fenced vard, now available, \$90,000 or possible lease purchase. 1414 Benton, 870=404-5398.

3 BEDROOM, 2 bath home, approximately 3 acres, in-ground pool, great location, 5 minutes from Walmart. (870)321-3263.



UPDATED 3/2 home, 3 car garage, small outbuilding, approximately 2300 sq. ft., on 4.32 acres, close to Lab. \$284,900. (870)421-3879.

Homes for Rent

CLEAN 2 bedroom, 1 bath mobile in quiet park. \$350 month, \$200 deposit. No pets, no HUD. (870)321-1461.

Boats & Motors

2 JON boats, 20 ft x 48 inch, with one trailer and 28 hp. Mariner, needs carb, \$1000 OBO. (870)424-3496

2 YAMAHA Waverunners, no trailer, excellent condition, \$6,000. (870)431-8294.

Motorcycles, ATV

ANTIQUE 1979 Honda CX500, excellent condition, \$2,499 or trade for small car. (870)405-3357.

RVs, Campers

1992 301 JAYCO Designer Series travel trailer, as is, \$4,500 OBO. (870)492-2444.

Trucks

2003 F150 Ford pickup, 4.6 V8, fully loaded, king cab, short bed, 4 new tires, 160,000 mites, excellent condition, \$7,900. (870)425-1001

Comments should be submitted by September 30 to: Dana Coburn, Chief, Environmental Branch, USACE, Little Rock District P.O. Box 867, Little Rock, AR 72203 | Fax: (501) 324-5605 | Email: CESWL-BSMasterPlan@usace.army.mil

Mountain Home 8-6

MU Extension, Taney County SBTDC partner with Ozark chamber to provide on-site small business counseling

University of Missouri Extension and the Tanev County Small Business Technology Development Center (SBTDC) have partnered with the Ozark Chamber and the Carl G. Hefner Enterprise Center to provide free one-on-one counseling to local businesses and aspiring entrepreneurs in Ozark.

MU Extension Business Development Specialist Chrystal Irons began offering free business counseling services on Wednesday, July 23 and then the third Wednesday \mathbf{of} each month from 9 a.m. to 4 p.m., at the Carl G. Hefner Enterprise Center, 1471 W South Street.

Appointments for counseling business should be made by contacting Karen Roberts with the Ozark Chamber of Commerce at 417-581-6139, or by email at: info@OzarkChamber.com

The free, one-on-one business counseling services from MU Extension and SBTDC are being offered to local businesses in an effort to support business growth and development.

"I provide service in multiple counties. But Carl G. Hefner Enterprise

this new opportunity will allow me to be more accessible to local Ozark businesses that cannot make the trip to my office in Forsyth during business hours," said Irons. "Our goal is to attract business clients and increase the frequency of on-site counseling as more businesses are aware of the services provided by MU Extension and the Missouri SBTDC."

Dori Grinder, executive director of the Ozark Chamber of Commerce, has been working with lrons to make this opporturity available.

We are proud to partner with MU Extension and the SBTDC to bring this type of personal business counseling to the residents and businesses of Ozark. This free service is appropriate for existing businesses, and also those who are looking to start a new business in town. I hope business owners and aspiring entrepreneurs will take advantage of this opportunity to learn what it takes to make their business a success." said Grinder.

The Ozark Chamber of Commerce manages the Center, which is a business incubator. This new endeavor is a business support center that accelerates the successful development of new and growing companies. Working together with the Ozark Chamber of Commerce, the mission of the Carl G. Hefner Enterprise Center is to create jobs and stimulate local economic growth by

developing and strengthentrepreneurial ening success through the cultivation of local enterprises that generate a positive impact in our community.

University of Missouri Extension and the Missouri Small Business Development Centers work with small businesses to provide individualized counseling, trainingworkshops and online

resource that help existing businesses grow and prosper and new businesses get started successfully. Business development specialists use their expertise to help Missouri businesses with critical business development issues. Guidance addressing topics such as management, marketing and strategic planning is available. They also can

provide capitalization information for new and existing businesses. All counseling is confidential; most services are available at no charge (subsidized by our funding partners like the Small Business Administration).

For more information go online to http://extension.missouri.edu.



US Army Corps of Engineers® Little Rock District

Bull Shoals Lake Master Plan Revision

Attend A Public Scoping Workshop

Please drop in at any time during the following scheduled times:

Friday, August 22, 2014 | 5 pm - 8 pm

Arkansas State Sheid Center | 1600 S. College St., Mountain Home, AR

Saturday, August 23, 2014 | 10 am - 2 pm North Arkansas Community College | 303 N. Main, Harrison, AR

> Monday, August 25, 2014 | 5 pm - 8 pm Lutie School | 5802 U.S. HWY 160, Theodosia, MO

Tuesday, August 26, 2014 | 5 pm - 8 pm Forsyth Public School Cafeteria | 178 Panther Rd., Forsyth, MO

Wednesday, August 27, 2014 | 5 pm - 8 pm Flippin Middle School Cafeteria | 308 North 1st St., Flippin, AR

All facilities are accessible to persons with disabilities

The Army Corps of Engineers, Little Rock District, plans to update the Bull Shoals Lake Master Plan. The Master Plan guides the classification and management of lands around the lake edge and may affect future recreational opportunities and natural resource management. Pursuant to the National Environmental Policy Act (NEPA) an Environmental Assessment of potential impacts of the draft plan will also be prepared.

For current information and to submit comments, please visit: http://go.usa.gov/5Jqx

Attend one of the five public workshops to learn the details of the master planning process and provide your input to the master plan vision for future land use and management along the shorelines of Bull Shoals Lake. An informational video will be shown continuously throughout each workshop and staff will be available to answer questions.

Your input will help define the Bull Shoals Lake Master Plan Update scheduled for public review in the summer 2015

Comments should be submitted by September 30 to: Dana Coburn, Chief, Environmental Branch, USACE, Little Rock District P.O. Box 867, Little Rock, AR 72203 | Fax: (501) 324-5605 | Email: CESWL-BSMasterPlan@usace.army.mil

Two teens injured in scooter skid

Two 17-year-old Taney County residents were injured Wednesday, July 30 at 8 a.m. northeast of Indian Point.

A 2004 Honda scooter driven by Douglas S. Little of Branson and passenger Faith A. Mcafee of Taneyville received minor injuries when the driver lost control on the wet roadway going around a curve, the scooter rolled onto its side and slid off the road, the Missouri State Highway Patrol said.

Both were treated at the Silver Dollar City First Aid Station.


Road rage leaves one with injuries

An apparent road rage incident caused a two vehicle crash on Hwy. 86 in Ridgedale Friday, August 1, at 8:59 p.m., the Missouri State Highway Patrol said.

A 1990 Ford F250 driven by Keith J. Booth, 20, of 'Harrison, Ark., was apparently upset with Jessy F. Breinling, 22, driving a 1998 GMC Jimmy, when he passed the GMC and slammed on the brakes in front of the vehicle. The GMC struck the Ford in the rear, the patrol report said.

A passenger in the Booth vehicle, Erica Egan, 18, of Parthenon, Ark., received minor injuries and was taken to Cox Medical Center Branson.

Both drivers and the passenger were wearing safe-





Free food, bounce houses, sno-cones Free backpack & supplies for Pre-4th Grade*

Forsyth School Parking Lot Sponsored by: First Baptist Farsyth

*student must be in attendance to receive backpack & supplies

For sighte Taney County Times 8-6

Crownover. They lived in Wichita, Kansas, and in the Kansas City area for several years until moving home to Ozark County in 1983 to help care for Nina's parents, the late L.M. and Argie Wilbanks. They settled near the Wilbanks home, on land just over the Arkansas line that Nina's great-grandfather had homesteaded in 1874. Bernis worked for the Marion County, Arkansas, Road Department until he retired in 2012 at age 73. Nina has been a longtime correspondent for the Ozark County Times.

Beginner square dance lessons start Aug. 20 in Mountain Home

The Twirling Funtimers Square Dance Club will present beginner square and round dance sessions starting at 6 p.m. Wednesday, Aug. 20, at the Van Matre Senior Center in Mountain Home, Arkansas. The first two sessions, Aug. 20 and 27, are free to all. Drawings will be held to select winners of up to 10

additional free sessions.

Families, singles and couples are all welcome. Continuing beginner sessions are \$3 per adult and \$1 per child. Special families rates are negotiable.

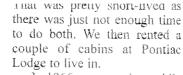
Craig or Karen Grothaus at 870-

Country gospel awards show is this week in West Plains

The International Country Gospel Music Association's annual convention and awards show will return to the West Plains Civic Center Auditorium Thursday-Saturday, Aug. 7-9. The musical event is free and open to the public. However, free tickets are needed for the evening concerts and may be picked up at the Civic Center box office, West Plains Music, the Channel 38 TV studios and


Musical showcase performances will be from 10 a.m. to 4:30 p.m., with a break for lunch from noon to 1:30 p.m. Evening concerts begin at 6 p.m. The highlight of the week, the 58th Annual Gold Cross Awards Show, will be held at 6 p.m. Saturday evening.

For additional information call Dan Duncan at 417-372-



In 1966 we moved a mobile home into the park (where the gray storage building now sits by Just Jackie's restaurant). It was very convenient, just a short walk down the hill to work. The bad thing was, it was accessible to the public. During the summer months, my brother Dan and I would sleep at the dock in the lounge area of the original office. Fishermen would come in at all hours of the night and wake us up for gas or a pack of cigarettes - or just for fun.

Jimmy Buffett always says he has a great summer For more information call job. Well, let me tell you, no one had a better summer job than Dan and I had back in the late '60s. Everyone wanted to be a beach bum. With Jan & Dean and the Beach Boys knocking out No. 1 hits left and right such as "Help Me Rhonda," "I Get Around," "Good Vibrations," "Surf City," "Little Old Lady From Pasadena" and "Dead Man's



Old office of boat dock with lounge area on left side. The photo of Bubble Masters spearfishing tournament weigh-in.

Curve," who wouldn't want to be a beach bum? We ran around all day in cut-offs, barefooted, and half the time without a shirt. Our biggest worry was who was going to get the best tan. And, of course, we were always comparing our hair to see whose had turned more bleach blond from the sun. Our first summer at the dock I was 14, and Dan was 16.

Scuba diving was a big thing in those days, as it still is today. The Bubble Masters were around in the late '60s, and they were a big presence during the holiday weekends with their spearfishing tournaments. They would have their tournament on Saturday, clean the fish after-

ward and have a big fish fry that night. Dan and I both learned to dive from members of the club.

learned!



THANK YO


write this on Monday before the have turned tomorrow's outcom Lord and whether I win or lose I


First of all I'd like to thank my w. has done. I'd also like to thank I for his support over the past 6 n

A big thank you to everyone whi me and to those who let me put: property, I cannot put into words support and encouragement has

Most of all I thank God for allow experience.

Paid for by Committee to Elect Turner Ozark County (Kenny Thomas, Treasurer







Bull Shoals Lake Master Plan Revision

Attend A Public Scoping Workshop

Please drop in at any time during the following scheduled times:

Friday, August 22, 2014 | 5 pm - 8 pm Arkansas State Sheid Center | 1600 S. College St., Mountain Home, AR

Saturday, August 23, 2014 | 10 am - 2 pm North Arkansas Community College | 303 N. Main, Harrison, AR

> Monday, August 25, 2014 | 5 pm - 8 pm Lutie School | 5802 U.S. HWY 160, Theodosia, MO

Tuesday, August 26, 2014 | 5 pm - 8 pm Forsyth Public School Cafeteria | 178 Panther Rd., Forsyth, MO

Wednesday, August 27, 2014 | 5 pm - 8 pm Flippin Middle School Cafeteria | 308 North 1st St., Flippin, AR

All facilities are accessible to persons with disabilities

The Army Corps of Engineers, Little Rock District, plans to update the Bull Shoals Lake Master Plan. The Master Plan guides the classification and management of lands around the lake edge and may affect future recreational opportunities and natural resource management. Pursuant to the National Environmental Policy Act (NEPA) an Environmental Assessment of potential impacts of the draft plan will also be prepared.

For current information and to submit comments, please visit: http://go.usa.gov/5jqx

Attend one of the five public workshops to learn the details of the master planning process and provide your input to the master plan vision for future land use and management along the shorelines of Bull Shoals Lake. An informational video will be shown continuously throughout each workshop and staff will be available to answer questions.

Your input will help define the Bull Shoals Lake Master Plan Update scheduled for public review in the summer 2015.

Comments should be submitted by September 30 to:

Dana Coburn, Chief, Environmental Branch, USACE, Little Rock District P.O. Box 867, Little Rock, AR 72203 | Fax: (501) 324-5605 | Email: CESWL-BSMasterPlan@usace.army.mil

PUBLICAUIO SPECIAL STA

LOCATION: From West Plains, SW 160 to C approx. 2 miles to Hwy. YY (left) 3 miles to Cf to auction. Bakersfield, Mo. CR 562 approx. 1

Padded couch; padded chairs; rocking c lamps; shelving; cookware; household item: set w/6 chairs; 3-pc. iron patio set; comput file cabinet & chair; 27" RCA color TV; Little hand-made German smoker; canning suppli ing equip.; cook & do-it-yourself books; 1918 leafs, matching hutch; 1948 refrigerator, wor Glo Warm ventiess wall heaters; lots of housi

CAR - TRACTOR -

1995 Mitsubishi Eclipse RS Sport, auto, ai runs & looks good; 8N Ford tractor, good rub 36" drag-type tiller w/5-HP motor; Centurion new: Airco 160 AC/DC wire welder w/access transmission jack; 2-ton folding engine hoist oxygen & acetylene torch w/tanks & cart; sm. creepers; 3x4 bolt bin, full; vise w/stand; h wheelbarrow; 20-ton bender w/dies; compac gal. lead roller & cutter; volt & amp. meters; off-road head lamps; fog lamps; halogen light stretcher; post drivers; post puller; wire & I sev. elec. motors; 4-ton Porta Power; hoses MOWERS: Like-new Craftsman GT 5000, 54' hydra, trans.; White 16-HP riding mower: Wiz parts; Sears front-tine tiller; yard cart dum made trailer; lots of shop items not mention NOTE: DeCamp have sold home 47 years of furniture & shop items!

& JULIE DO

See this auction at: www.westplainsdailyoulli.net/auction Billy Sexton 417-256-2559 · Will Jet

www.sextonauctio

Granesville Ozark Courty Times 8-6

Corp., which processes ticket transactions for airlines and more - lator said Monday he will investithan 9,400 travel agencies, including websites such as Expedia and Orbitz.

The formula for rising fares seems simple, but it eluded the airlines for years. Match the supply of seats to passenger demand.

> NEW YORK

McDonald's says meat scandal hurting sales

McDonald's said Monday that a scandal over a meat supplier in China is hurting sales in the region and its global sales forecast for 2014 is "at risk."

The world's biggest hamburger chain said in a regulatory filing that there's been "significant negative impact" in China, Japan and other affected markets. These regions make up about 10 percent of McDonald's Corp.'s revenue.

The updated guidance comes after a Chinese TV report last month showed workers at one of McDonald's meat suppliers in Shanghai using expired meat.

> NEW YORK

GM subpoenaed over subprime auto loans

GM Finance says it has received a subpoena from the U.S. Department of Justice for documents related to subprime auto loans.

The affiliate of General Motors Co. said in a filing Monday with the government that the Justice Department requested documents related to the origination andsecuritization of subprime auto loan contracts since 2007.

GM Finance said the Justice Department is considering a civil lawsuit for potential violations of the Financial Institutions Reform, Recovery and Enforcement Act, a federal law that was passed following the sayings and loan crisis in the 1980s.

PORTLAND, Ore-

Corps agrees to monitor dam pollution

For the first time in its history, the U.S. Army Corps of Engineers will have to disclose the amount of pollutants its dams are sending into waterways in a groundbreaking legal settlement that could have broad implications for the Corps' hundreds of dams nationwide.

The Corps announced in a settlement Monday that It will immediately notify the conservation group that filed the lawsuit of any oil spills among its eight dams on the Columbia and Snake rivers in Oregon and Washington.

The Corps also will apply to the Environmental Protection Agency for pollution permits, something the Corps has never done for the dams on the Columbia and Snake rivers.

The settlement filed in U.S. District Court in Portland ends the increased in June, led by demand year-old consolidated lawsuit by for aircraft, industrial machinery the conservation group Columbia Riverkeeper, which said the Corps violated the Clean Water Act with unmanitored, unpermitted oil discharges from the eight hydroelectric dams.

> LONDON

HSBC warns on global risks as profits drop

HSBC, one of the world's largest banks, warned Monday that fragile growth in the global economy and rising geopolitical tensions will keep it from taking on greater investment risks.

In its earnings update, HSBC said its net income fell 5.4 percent to \$9.46 billion in the first half ofthe year. The bank, which earns

New York's top financial regugate whether the nation's largest overseer of subprime mortgages, Ocwen Financial Corp., overcharged struggling homeowners on insurance.

Financial Superintendent

ated complex business arrange-

ments apparently to funnel as

much as \$65 million to Altisource

Portfolio Solutions S.A., a publicly

traded company led by former

Ocwen executives and partially

owned by Ocwen's executive

gations is a product called force-

don't maintain voluntary home-

At the root of New York's alle-

chairman, William Erbey.

owners' insurance.

> WASHINGTON

ernment operating.

Gov't expects to

borrow \$192B in 3Q

The U.S. Treasury Department

has raised by \$22 billion its esti-

mate of what it needs to borrow in

the third quarter to keep the gov-

Treasury said Monday that it

expects to borrow \$192 billion in

the July-September period, up

from an estimate of \$170 billion

announced in April. The borrowing

increase is mainly due to the gov-

ernment taking in less in revenue

borrow \$187 billion in the fourth

Treasury also said it expects to

The government ran a budget

surplus of \$71 billion in June, put-

ting it on course to record the low-

est annual deficit since 2008. The

June surplus followed a \$130 bit-

Linkedin to pay \$6M

Professional networking serv-

ice Linkedin has agreed to pay

nearly \$6 million in unpaid wages

and damages to 359 current and

former employees, the Labor

The U.S. Department of Labor

Department said on Monday.

said an investigation found

LinkedIn Corp. in violation of over-

time and record-keeping rules

that are part of the federal Fair

Labor Standards Act. It said the

violations occurred at company

branches in California, Illinois,

employees get paid 1.5 times their

regular hourly rates for hours they

US factory orders rise

Orders to U.S. factories

and computers and electronics,

Orders rose a seasonally

adjusted 1.1 percent compared to the previous month, the

Commerce Department reported Tuesday: Factory orders had fallen

0.6 percent in May after three

An 8.4 percent jump in

demand for commercial aircraft:

fueled the latest gains. But there

were additional increases outside

this volatile category that point to

businesses investing with the

expectation of economic growth.

Orders for machinery rose 2.9

percent, Iron and steel mills had a

1.7 percent increase in demand,

while orders for computers and

electronic products were up 2.9

percent

straight months of gains.

1.1 percent in June

Federal law requires that hourly

Nebraska and New York.

work beyond 40 per week.

WASHINGTON

in unpaid wages

than previously expected.

quarter of the year.

lion deficit in May

NEW YORK

members and others. In a letter Monday, New York Housel filed the lawsuit in May in Jasper Benjamin Lawsky said Ocwen cre-County Circuit Court, but it was moved last month to U.S. District Court's Western Missouri District. It names as defendants Home Depot USA, property owner HD Development of Maryland, Inc., and placed insurance, which servicers store designer Casco like Ocwen force struggling mort-Diversified Corp., The gage borrowers to buy if they...

store's walls. All but 10

of the 73 tilt-up panels

ripped the roof off of the

building, including some

fell after the tornado

that fell inward and

killed Housel's family

Joplin Globe reported. Home Depot USA, which is based in Atlanta, and HD Development denied all of the allegations, calling the EF-5 tornado that killed 161 people and destroyed thousands of buildings an "act of God." Because of that, imposition of liability on the defendants is prohibited, the company's attorneys said.

Casco also denies all allegations, saying the plaintiff is barred by Missouri's 10-year law

at 165 mph, plus or minus 20 mph, according to a National Institute of Standards and Technology study.

About 30 people who made it to the training room near the store's northeast corner survived because the panels fell outward, the NIST study concluded.

After the storm, engineers criticized the tilt-up wall method used to construct the store, saying such buildings are prone to collapse in high winds if the roof fails.

In response to a Kansas City Star story a month after the tornado, the Tilt-Up Concrete Association formed a committee to examine the incident and challenge claims that the building was improperly constructed.

That probe found that the building was actually overbuilt when it was constructed in 2001 under the 1996 BOCA Basic Building Code, which said the building should be able to withstand wind loads of 7.0 mph. Instead, it was designed to handle 90 mph winds.

Bull Shoals police chief to resign

BULL SHOALS (AP) — An Arkansas police chief has agreed to resign and never serve in law enforcement again in exchange for federal prosecutors dropping a charge against him.

The Baxter Bulletin reports that Bull Shoals Police Chief Daniel Sutterfield took the deal on Monday. Federal prosecutors have dropped an excessive force charge stemming from a July 2013 arrest.

A federal jury in Harrison found Sutterfield not guilty of conspiracy and filing a false report in July. The jury was deadlocked on the excessive force charge. A retrial had been set for August in Fayetteville. He faced up to 10 years in prison.

HORNADO SEASON IS HERE Be Prepared with

Tornado Storm Shelters Steel Safe Rooms, Dooms-Day Bunkers & Above/Below Ground Shelters

Call 870-997-1053

6 Person (4x6x6) 12 Person (8x6x6) 16 Person (10x6x6) \$3,49900 \$4,19900 \$4,69900

New accepting grants from the Choclaw Nation Storm Shelter Program Designed for Easy Entry | Handicap Accessible | 10 Year Warranty

Do you want to save \$\$\$ on your Medicare costs?

Medicare Saving Programs can help save you money.

The programs can pay some, or all, of your Medicare premiums.

And, they may pay your Medicare deductible and coinsurance, too. How much they pay depends on your monthly

income and resources. Even if you think you might not qualify, you should still apply. Because you just might!

Medicare Savings Programs have been around for several years, and they have helped many people save lots of money.

> Call now, for more information: 1-866-801-3435 or 1-800-224-6330





When school is out parents need a safe place for their kids to go.

The At-Risk After School Meals Programs in Arkansas provide a safe, structured, supervised and adult supported environment. The programs that serve nutritional meals or snacks draw children and teenagers into constructive activities that are safe and educational.

Learn how you can provide a program like this in your community by calling (501) 682-8869.

USDA is an equal opportunity provider and employer.



US Army Corps of Engineers® Little Rock District

Bull Shoals Lake Master Plan Revision

Attend A Public Scoping Workshop

Please drop in at any time during the following scheduled times:

Friday, August 22, 2014 | 5 pm - 8 pm Arkansas State Sheid Center | 1600 S. College St., Mountain Home, AR

Saturday, August 23, 2014 | 10 am - 2 pm North Arkansas Community College | 303 N. Main, Harrison, AR

Monday, August 25, 2014 | 5 pm - 8 pm Lutie School | 5802 U.S. HWY 160, Theodosia, MO

Tuesday, August 26, 2014 | 5 pm - 8 pm

Forsyth Public School Cafeteria | 178 Panther Rd., Forsyth, MO Wednesday, August 27, 2014 | 5 pm - 8 pm

Flippin Middle School Cafeteria | 308 North 1st St., Flippin, AR

All facilities are accessible to persons with disabilities

The Army Corps of Engineers, Little Rock District, plans to update the Bull Shoals Lake Master Plan. The Master Plan guides the classification and management of lands around the lake edge and may affect future recreational opportunities and natural resource management. Pursuant to the National Environmental Policy Act (NEPA) an Environmental Assessment of potential impacts of the draft plan will also be prepared.

For current information and to submit comments, please visit: http://go.usa.gov/5Jqx

Attend one of the five public workshops to learn the details of the master planning process and provide your input to the master plan vision for future land use and management along the shorelines of Bull Shoals Lake. An informational video will be shown continuously throughout each workshop and staff will be available to answer questions. Your input will help define the Bull Shoals Lake Master Plan Update scheduled for public review in the summer 2015.

Comments should be submitted by September 30 to:

Dana Coburn, Chief, Environmental Branch, USACE, Little Rock District P.O. Box 867, Little Rock, AR 72203 | Fax: (501) 324-5605 | Email: CESWL-BSMasterPlan@usace.army.mil

Harrison 5-6

Legal Notices

IN THE CONTRACTORS OF

TAXABLE TOPOTE ANALASIA OF THE LAUTER OF STREET, 1970 OF ALBERT IN STREET OF MANY TRANS-

SHOW IN

SCHOOL IN COME AND THE PARTY IN COME AND THE

Marion County Old Dillard Settlement Senior Center
August 11-15

August 11-15
Daily Mena, and de design of principle and the design of th

Marion County fair book available now

AND CHESTON CODE Photosis French III (1977) American (1974) (1974) July 1975 (19

TORRANGE OF PUBLISHMENT OF PUBLISHMENT OF STREET OF STRE



Bull Shoals Lake Master Plan Revision

Attend A Public Scoping Workshop

Please three in at any time during the following school and himfielder, August 22, 2514 i fi pm - F pm

American State West Centur 7 1600 S. College St., Migarcum Home, 88

Security, August 23, 2015 / 10 sec - 2 per Tearth Antonia's Community College T 1028 N. Main, Harrison, All.

Monday, August 25, 2014 | 5 pm - 4 pm. Line School | SECT H E WAY LEC. Therefore, NO

Tuesday, August 26, 2014 | 5 pm - 6 pm Funds Subsci Caletons | 176 Partter 88, Foresth, MCI

Wednesday, August 27, 2018 | 1 pm - 8 pm Tiquin levelle Scruol Calatana | Mil North Est St., Elppin. All

ACTORDOR STREET STREET, AND PARKET

For correct telestration and to subset comments, please size hegg/yes are gire/time

For example the product of the country of the country persons product on the country of the coun

Comments provided by Authorities the Supplement of the Control States, The Commission Seed, IAAC, 1999 And the Control States of Control St

ACT DWIN

Bull Shoals Lake Master Plan Revision



ATTEND A PUBLIC SCOPING MEETING

Please drop in at any time during the following scheduled times:

August 22, 2014 5:00 – 8:00 p.m. Arkansas State Sheid Center 1600 S. College St. Mountain Home, AR August 23, 2014 10:00 a.m. – 2:00 p.m. North Arkansas Community College 303 N. Main Harrison, AR August 25, 2014 5:00 – 8:00 p.m. Lutie School 5802 US HWY 160 Theodosia, MO August 26, 2014 5:00 – 8:00 p.m. Forsyth Public School Cafeteria 178 Panther Rd. Forsyth, MO August 27, 2014 5:00 – 8:00 p.m. Flippin Middle School Cafeteria 308 N. 1st St. Flippin, AR

_____All facilities accessible to persons with disabilities_____

The Army Corps of Engineers, Little Rock District, plans to revise the Bull Shoals Lake Master Plan. The Master Plan guides the classification and management of public lands around the lake and influence future recreational opportunities and natural resource management. Pursuant to the National Environmental Policy Act (NEPA), an Environmental Assessment of potential impacts of the draft plan will also be prepared.

We want to hear from you! Please attend the public scoping workshops or visit:

http://go.usa.gov/5JcW

for current information or to submit comments.

Attend one of the five public scoping open houses to learn the details of the master planning process and provide your input to the master plan vision for future land use and management along the shoreline of Bull Shoals Lake. Your input will help define the Bull Shoals Lake Master Plan Update scheduled for public review in 2015.

BUILDING STRONG



P.O. Box 867 Little Rock, AR 72203

Join us for an open house on the

Bull Shoals Lake Master Plan Revision

Friday, August 22, 2014
Arkansas State Sheid Center
1600 S. College St, Mountain Home
Saturday, August 23, 2014
North Arkansas Community College
303 N. Main, Harrison
Monday, August 25, 2014
Lutie School
5802 US HWY 160, Theodosia
Tuesday, August 26, 2014
Forsyth Public School Cafeteria
178 Panther Rd, Forsyth
Wednesday, August 27, 2014
Flippin Middle School Cafeteria
308 N. 1st St, Flippin

E-Mail Blast

Subject: BULL SHOALS LAKE MASTER PLAN REVISION (UNCLASSIFIED)

Classification: UNCLASSIFIED

Caveats: NONE

BULL SHOALS LAKE MASTER PLAN REVISION

The Army Corps of Engineers, Little Rock District, plans to revise the Bull Shoals Lake Master Plan. The Master Plan guides the classification and management of government-owned or leased lands around the lake and may affect future recreational opportunities and natural resource management.

Pursuant to the National Environmental Policy Act (NEPA) an Environmental Assessment of potential impacts of the draft plan will also be prepared.

We want to hear from you!

Please attend a meeting or visit http://go.usa.gov/5JcC for current information.

PUBLIC SCOPING WORKSHOPS

Friday, August 22, 2014

5:00 p.m. to 8:00 p.m.

Arkansas State University Sheid Center 1600 S. College St. Mountain Home, AR

Saturday, August 23, 2014

10:00 a.m. to 2:00 p.m.

North Arkansas Community College Center Campus 303 N. Main Harrison, AR

Monday, August 25, 2014

5:00 to 8:00 p.m.

Lutie School Cafeteria 5802 U.S. HWY 160 Theodosia, MO

Tuesday, August 26, 2014

5:00 to 8:00 p.m.

Forsyth Public School Cafeteria 178 Panther Rd. Forsyth, MO

Wednesday, August 27, 2014

5:00 to 8:00 p.m.

Flippin Middle School Cafeteria 308 North 1st St. Flippin, AR

-----All facilities accessible to persons with disabilities-----

Attend one of the five public scoping workshops to learn the details of the master planning process and provide your input to the master plan vision for future land use and management along the shorelines of Bull Shoals Lake.

Comments may be submitted via mail, email, or fax with attention to: Dana Coburn, Chief, Environmental Branch, Planning and Environmental, USACE, Little Rock District, P.O. Box 867, Little Rock, AR 72203. Fax: (501) 324-5605, Email: CESWL-bsmasterPlan@usace.army.mil

Written comments must be postmarked, e-mailed, faxed, or otherwise submitted by September 30, 2014.

Download our free App & connect with us on social media http://about.me/usacelittlerock



NEWS RELEASE

U.S. ARMY CORPS OF ENGINEERS

BUILDING STRONG®

Release No: 57-14 Release: Immediately Aug. 6, 2012

Contact: Jay Townsend, 501-324-5551 Randall.townsend@usace.army.mil

CORPS TO HOST WORKSHOPS FOR BULL SHOALS MASTER PLAN REVISIONS

MOUNTAIN HOME, Ark. -- The Army Corps of Engineers is hosting Bull Shoals Lake Master Plan scoping workshops Aug. 22-27 to share information about the revision process and to collect public comments concerning potential development and land use management around the lake. Anyone interested in the future development of Bull Shoals Lake is invited to drop in anytime during the workshops.

The master plan guides all use and development of the lake's public lands and waters for environmental and recreation related purposes.

Scoping Workshop Schedule:

- Aug. 22 Mountain Home, Ark., from 5 p.m. to 8 p.m. at the Arkansas State Sheid
 Center, 1600 S. College Street
- Aug. 23 Harrison, Ark., from 10 a.m. to 2 p.m. at North Arkansas Community College,
 Center Campus, 303 North Main
- Aug. 25 Theodosia, Mo., from 5 p.m. to 8 p.m. at Lutie School, 5802 U.S. Highway 160
- Aug. 26 Forsyth, Mo., From 5 p.m. to 8 p.m. at Forsyth Public School Cafeteria, 178
 Panther Road
- Aug. 27 Flippin, Ark., from 5 p.m. to 8 p.m. at Flippin Middle School Cafeteria, 308
 North First Street

--MORE--

CORPS TO HOST WORKSHOPS...

2.

Workshop attendees can view a short video on the master plan revision process that explains the multiple land classifications around the lake and the difference between a master plan and a shoreline management plan. The video will be playing continuously throughout each workshop. Afterwards, participants can interact with Corps representatives and provide input concerning the master plan revision.

The Corps encourages public input at the workshops or written comments during the public comment period. The comment period is Aug. 11 through Sept. 30. Comments can be mailed to: Army Corps of Engineers, Little Rock District, ATTN: Dana Coburn, P.O. Box 867, Little Rock, Ark., 72203. Or email your comments to CESWL-BSMasterPlan@usace.army.mil.

More information is available on the Internet at http://go.usa.gov/5Jqx.



NEWS RELEASE

U.S. ARMY CORPS OF ENGINEERS

BUILDING STRONG®

Release No: 72-14 Release: Immediately September, 11, 2014 Contact: Jay Townsend, 501-324-5551 randall.townsend@usace.army.mil

Bull Shoals Master Plan revision is underway

LITTLE ROCK, Ark. – The Army Corps of Engineers Little Rock District continues to seek public input until Sept. 30 about the Bull Shoals Lake Master Plan revision. Comments can be submitted via email, fax or regular mail. Mailed comments must be post marked no later than Sept. 30 to be included in the master plan scoping report.

Emailed to ceswl-bsmasterplan@usace.army.mil or faxed to 501-324-5605. They can also be mailed to Dana Coburn, Chief, Environmental Branch, Planning and Environmental, USACE, Little Rock District, P.O. Box 867, Little Rock, AR 72203.

The comment period follows a series of five public scoping workshops the Corps hosted Aug. 22 through 27 in communities around Bull Shoals Lake to collect comments and present details on the lake's master plan revision process. More than 776 lake users and adjacent landowners attended.

"The scoping report captures all the public comments received during the scoping process," Project Manager Tony Porter said. "The report also provides an analysis of the comments and we'll use this information to draft the new master plan."

A master plan is the guidance document that describes how the resources of the lake will be managed in the future and provides the vision for how the lake should look in the future.

-MORE-

Master plan revision is underway...

2.

The current Bull Shoals Lake Master Plan was developed more than 30 years ago and is

outdated. The master plan revision will classify public lands around the lake based on

environmental and socioeconomic considerations, public input, and an evaluation of past,

present, and future trends.

"At the heart of the draft master plan are the land and water classifications for Bull

Shoals Lake. These classifications could affect future recreational opportunities and natural

resource management," Acting Deputy Chief of Operations Dana Coburn said. "A question the

team members have been asking as they go through this process is, 'should areas stay in the

current classification or should they be changed to another classification?"

Classifications of public land and water around the lake could include:

Project operations - Includes land around Bull Shoals Dam.

High density recreation - Examples are Lakeview Park, other campgrounds, marinas and large

scale commercial operations.

Environmentally sensitive areas - Examples are areas around the lake aimed to preserve the

scenic, historical, archeological, scientific, or ecological value.

Low density recreation - These areas are designed for general hunting and fishing access and

are the only areas where private boat docks and mowing permits might be allowed through the

shoreline management plan.

-MORE-

Master plan revision is underway...

3.

Wildlife management - These areas are managed specifically for wildlife and fisheries habitat.

An example is Jones Point Wildlife Management Area.

Vegetative management - These areas are where vegetative management activities can occur

such as timber management.

Future/inactive recreation areas - Many campgrounds have been closed around the lake; some

were never developed.

New Water Surface Classifications

Restricted Areas could restrict boats near water intake structures.

Designated No-Wake Areas could be designated near Corps swim beaches.

Fish and Wildlife Sanctuary Areas could be areas that are considered 'sanctuary' to fish and

wildlife species.

Open Recreation Areas are the rest of the lake.

The planning process will include an analysis of potential effects on the natural and social

environment, including fish and wildlife, recreation opportunities, economics, land use, cultural

and historical resources, aesthetics, and public health and safety.

Once all public comments have been collected and the scoping report is made available to

the public, the Corps will begin planning focus group meetings with stakeholders, partners,

concessionaires and local interest groups.

-MORE-

Master plan revision is underway...

3.

"We'll hold focus group meetings to see if the draft master plan captures the comments

and opinions of the public, partners and stakeholders in conjunction with the missions, guidelines

and regulations of the Corps," Porter said.

The draft master plan should be complete by the summer of 2015.

"Once the draft documents are complete, we'll hold public workshops around the lake

again to let the public provide input," said Coburn. "We had tremendous interest from the public

when we started this process and we hope that will continue throughout the process.

The first Bull Shoals Master Plan was published in 1951 after the lake was impounded

and was revised in 1975. The master plan is considered a working document that can be

supplemented to fit the project's needs and public access demands.

The master plan does not address the details of how and where shoreline use permits may

be issued, however, it does set the stage for implementation of the shoreline management

program.

After the master plan is revised, the operational management plan and shoreline

management plan will be revised to be consistent with the goals identified in the master plan.

More information about the Bull Shoals Master Plan Revision project visit:

http://go.usa.gov/ynYk. Little Rock District news and recreation information can be found at

www.about.me/usacelittlerock.

--30--



NEWS RELEASE

U.S. ARMY CORPS OF ENGINEERS

BUILDING STRONG®

Release No: 80-14 Release: Immediately

Oct. 1, 2014

Contact: Jay Townsend, 501-324-5551 Randall.townsend@usace.army.mil

CORPS TO EXTEND COMMENT PERIOD FOR BULL SHOALS MASTER PLAN **REVISIONS THROUGH OCT. 8**

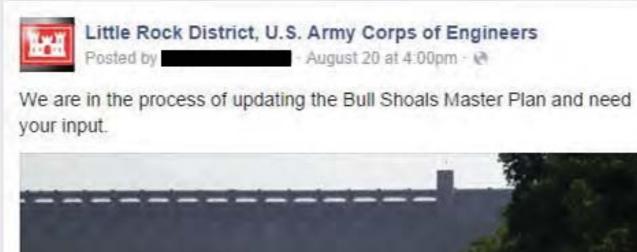
MOUNTAIN HOME, Ark. -- The Army Corps of Engineers is extending the comment period for public input concerning the Bull Shoals Lake Master Plan through Oct. 8.

Because of a computer glitch, comments emailed Aug. 11-12 to CESWL-BSMasterPlan@usace.army.mil cannot be retrieved.

"We are unsure how many comments were emailed to us on Aug. 11 and 12 but we want to ensure that everyone who commented is heard," Project Manager Dana Coburn said. "We are asking individuals who emailed their comments to us on those two days to please send us their comments again. This only affects people who emailed the Corps on Aug. 11 and 12."

Comments can be mailed to: Army Corps of Engineers, Little Rock District, ATTN: Dana Coburn, P.O. Box 867, Little Rock, Ark., 72203. Or email your comments to CESWL-BSMasterPlan@usace.army.mil.

More information is available on the Internet at http://go.usa.gov/vKfB.





Your feedback will help shape the vision for Bull Shoals Lake in the future.

SWL USAGE ARMY MIL | BY LITTLE ROCK DISTRICT



See Results

Like - Comment - Share

Privacy Act of 1974, 5 U.S.C. § 552a(b)

and 46 others

Top Comments +

(O)



Write a comment_

The communities around the lake are like ghost towns. I think more should be done to increase tourism.

Like Reply 63 August 21 at 1:04pm

Privacy Act of 1974, 5 U.S.C. § 552a(b)

Like Reply 1 - August 22 at 1:48pm

Privacy Act of 1974, 5 U.S.C. § 552a(b) The Corp has repeatedly stated over the years, that Bull Shoals is a "flood pond and will be treated as such". They do not consider it to be a recreational lake. There is too much money on Table Rock to allow it to flood.

Like Reply 1 August 21 at 3:32pm

Privacy Act of 1974, 5 U.S.C. § 552a(b)

Like - Reply - August 21 at 1:22pm

Privacy Act of 1974, 5 U.S.C. § 552a(b) welder right herd

Like Reply – August 20 at 8:21pm

Privacy Act of 1974, 5 U.S.C. § 552a(b) Privacy Act of 1974, 5 U.S.C. § 552a(b)

But trying to deal with the Core, is like trying to talk to a wall!

Man we pay tax's to fund the Core, and they act like we don't know anything.

Like Reply 1 - August 21 at 9:11pm



Your feedback will help shape the vision for Bull Shoals Lake in the future.



How would you like to see Bull Shoals Lake in 20 years?

SWLUSACE ARMY MIL | BY LITTLE ROCK DISTRICT

14,976 people reached

See Results

Like Comment Share

Privacy Act of 1974, 5 U.S.C. § 552a(b) and 41 others like Top Comments this.

6 shares



Write a comment.





Little Rock District, U.S. Army Corps of Engineers These are all great comments. Please make sure you fill out a comment card. You may also use this form to provide additional comments about how you would like to see the Bull Shoals Lake Master Plan revised or on the issues that should be studied before a decision is made on Master Plan revisions. Comment cards are here: http://go.usa.gov/5JcF



Little Rock District > Missions > Planning > Bull Shoals Lake Master Plan Revision

The official public website of the Little Rock District, U.S....

SWL USAGE ARMY MIL | BY LITTLE ROCK DISTRICT

Like Reply Remove Preview Commented on by Jay Townsend [?] - August 21 at 12:40pm

I want you to stop shutting down the long-established campgrounds that allow convenient public access to the lake. No reason for it.

Like Reply 4 - August 19 at 9:54pm

Without you involved

Like - Reply 2 - August 19 at 6:26pm

Privacy Act of 1974, 5 U.S.C. § 552a(b) Clean

Like - Reply 1 1 - August 21 at 12:51am

r leave it alone its fine the way it is Like - Reply 1 - August 20 at 9:23am



BULL SHOALS LAKE MASTER PLAN REVISION

ATTEND A PUBLIC SCOPING WORKSHOP

_____Please drop in at any time during the following scheduled times_____

Friday, August 22 5 pm – 8 pm rkansas State Universit

Arkansas State University
Sheid Center
1600 S. College St.
Mountain Home, AR

Saturday, August 23 10 am – 2 pm

North Arkansas Community College Center Campus 303 N. Main Harrison, AR

Monday, August 25

5 pm – 8 pmLutie School
Cafeteria
5802 U.S. HWY 160
Theodosia, MO

Tuesday, August 26 5 pm – 8 pm

Forsyth Public School Cafeteria 178 Panther Rd. Forsyth, MO Wednesday, August 27
5 pm – 8 pm

Flippin Middle School Cafeteria 308 North 1st St. Flippin, AR

______All facilities are accessible to persons with disabilities_____

The Army Corps of Engineers, Little Rock District, plans to update the Bull Shoals Lake Master Plan. The Master Plan guides the classification and management of lands around the lake edge and may affect future recreational opportunities and natural resource management. Pursuant to the National Environmental Policy Act (NEPA) an Environmental Assessment of potential impacts of the draft plan will also be prepared.

For current information and to submit comments, please visit:

http://go.usa.gov/5Jqx

Attend one of the five workshops to learn the details of the master planning process and provide your input to the master plan vision for future land use and management along the shorelines of Bull Shoals Lake. An informational video will be shown continuously throughout each workshop; following which, staff will be available to answer questions. Your input will help define the Bull Shoals Lake Master Plan Update scheduled for public review in the summer of 2015.

Comments should be submitted by September 30 to:
Dana Coburn, Chief, Environmental Branch,
USACE, Little Rock District, P.O. Box 867, Little Rock, AR 72203

Fax: (501) 324-5605, Email: CESWL-BSMasterPlan@usace.army.mil

Appendix D Scoping Workshop Materials

Scoping Fact Sheet **Comment Card** PowerPoint Presentation (agency meeting only)

Bull Shoals Lake Master Plan Revision

The Army Corps of Engineers, Little Rock District, is revising the Bull Shoals Lake Master plan. The master plan guides the management of the government-owned and leased lands around the lake. The Master plan affects future management of natural resources and recreational opportunities to ensure the sustainability of Bull Shoals Lake.

The master plan revision will set the stage for a later update of the Shoreline Management Plan.

This is your opportunity to let the Corps know how you would like the lake to be managed for the future.

The planning process will include an analysis of potential effects on the natural and social environment, including fish and wildlife, recreational opportunities, economics, land use, cultural and historic resources, aesthetics, and public health and safety.



About Bull Shoals Lake

The Bull Shoals Lake project on the White River is located within Southern Missouri (Taney and Ozark counties) and Northern Arkansas (Boone, Marion, and Baxter counties) and was authorized by the Flood Control Act of June 28, 1938. The lake is about 104,640 acres of land and water with 957 miles of boundary line. The lake provides many recreational opportunities, along with fish and wildlife habitat.

For More Information Visit Our Website at:

http://www.swl.usace.army.mil/ Missions/Planning/BullShoalsLake MasterPlanRevision.aspx

During high water events and flood periods, Bull Shoals Lake is operated in conjunction with other lakes in the White River Basin to prevent flood damage along the White and lower Mississippi Rivers. The dam also generates hydropower electricity.

What is a master plan?

A master plan is the guidance document that describes how the resources of the lake will be managed in the future and provides the vision for how the lake should look in the future. The master plan does not address the details of how and where shoreline use permits may be issued, however, it does set the stage for implementation of the shoreline management program. After the master plan is revised, the operational management plan and shoreline management plan would be revised to be consistent with the goals identified in the master plan.

Development of the revised master plan will include consideration of:

- Regional and ecosystem needs
- Public interests and desires

The Bull Shoals Lake Master Plan Update main objectives are:

- Conserve the resources of the lake within the current policies and guidelines of the Corps of Engineers
- Accommodate current and projected use patterns with maximum efficiency
- Identify and protect cultural and natural resources
- Attract maximum participation by the general public and local government



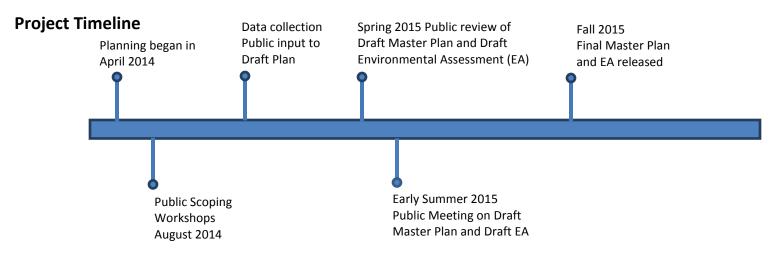
Why Update the Bull Shoals Lake Master Plan?

The current Bull Shoals Lake Master Plan was developed more than 30 years ago and is outdated. The master plan revision will classify the government lands around the lake based on environmental and socioeconomic considerations, public input, and an evaluation of past, present, and forecasted trends.

Lands may be classified into one of these categories:

- Project Operations: lands required for the dam, spillway, offices, and other areas used solely for the operation of the reservoir.
- **High Density Recreation**: lands acquired and designated for use as parks or other areas for intensive recreational activities by the visiting public. New private floating facilities would not be allowed in these areas.
- **Environmentally Sensitive Areas**: lands designated for areas where scientific, ecological, cultural, or aesthetic features have been identified. These areas are managed to protect environmental resources.
- **Multiple Resource Management Lands**: This classification allows for the designation of a predominant use with the understanding that other compatible uses may also occur on these lands; these additional uses may include:
 - Low Density Recreation: lands classified for use for activities such as hiking trails, primitive camping, limited lake access points, and other similar activities by the visiting public. New private floating facilities may be permitted in these areas in accordance with the shoreline management plan.
 - Wildlife Management: lands allocated as habitat for fish and wildlife, and are generally open for hunting and fishing.
 - Future/Inactive Recreation Areas: Lands intended for recreation, but which were never developed or have been closed.
 - Vegetative Management: Lands designated for stewardship of forest, prairie, and other native vegetative cover.
- Water Surface: For those projects that administer a surface water zoning program, this will be included in the Master plan revision process.
 - Restricted: Water areas restricted for project operations, safety, and security purposes.
 - **Designated No-Wake**: To protect environmentally sensitive shoreline areas, recreational water access areas from disturbance, and for public safety.
 - **Fish and Wildlife Sanctuary**: Annual or seasonal restrictions on areas to protect fish and wildlife species during periods of migrations, resting, feeding, nesting, and/or spawning.
 - Open Recreation: Those waters available for year round or seasonal water-based recreational use.

These land and water classifications are established in the master plan and will guide future updates to the operation management plan and shoreline management plan, which implements the master plan.



Bull Shoals Lake Master Plan Revision and Environmental Assessment



Please use this form to respond to the following three questions that will be asked in this workshop. You may also use this form to provide additional comments about how you would like to see the Bull Shoals Lake Master Plan revised or on the issues that should be studied before a decision is made on Master Plan revisions.

Feel free to take an extra form and send it back by September 30, 2014, to USACE at the addresses below.

Your Name/Organization:							
Address:						_	
						_	
E-mail:			Phone:			_	
How would	you like to see Bu	ıll Shoals Lak	e in 20 years	?			
What about	Bull Shoals Lake	is most impo	ortant to you?	What is the I	east important to you?	?	
\\\\\		van lika ta as		2			
what chang	es, ii any, would	you like to se	ee at the lake	·			
Additional c	omments on the	Master Plan I	Revision or ab	oout issues th	at should be studied:_		
, additional o		.viastor i iarri	tovision or ax	70 4 1 133 4 03 111	at onloaid bo otdalod		
	tal Branch, Planning a	and Environmen L) 324-5605, Em	ital, USACE, Little ail: <u>CESWL-BSM</u>	e Rock District, P. asterPlan@usace	tention to: Dana Coburn, Ch O. Box 867, Little Rock, AR i army.mil		
		Website	e: http://go.usa.	gov/5hGF			
Written	comments must be	postmarked, e-r	nailed, faxed, or	otherwise subm	itted by September 30, 201	4.	
Age (optional)	18 – 29	30 – 40	41 – 50	51 – 64	65 and older		

	Postage Required
Dana Coburn, Chief	
Environmental Branch, Planning and Environmental	
Little Rock District, U.S. Army Corps of Engineers P.O. Box 867	
Little Rock, AR 72203	
Little NOCK, AN 72205	

Tape ends before mailing

Bull Shoals Lake Master Plan Update





Master Plan Update Vision Statement

"Conserve the natural, cultural, and community resources in a sustainable manner to provide benefits for future generations."





Bull Shoals Lake Operation

- Flood Risk Management
- Hydroelectric Power
- Water Supply
- Fish and Wildlife
- Recreation



Overview

- 821 miles of shoreline (top of conservation pool)
- 56,388 acres of public land surrounds lake
- 22 developed parks, 12 managed by USACE
- 9 Corps campgrounds with 400 campsites
- 6 swim beaches
- 12 public marinas
- Numerous adjacent resorts
 - Resorts, Cabins & Cottages
 - Many struggling financially



Tourism and Economy

- The region draws tourists from throughout the Midwest and around the country
 - Approximately 2.6 million visitors annually
 - \$92.4 Million in visitor spending within 30 miles of Bull Shoals Lake
 - \$40.2 Million in sales within 30 miles of Bull Shoals Lake



What is a Master Plan?

- A guidance document that
 - describes how the resources of the lake will be managed, and
 - provides a vision for how the lake should look in the future



Why Update?

- Current master plan was developed in 1975
- Visitation and resource demands are greater than predicted
- Bull Shoals Lake is now a national tourist destination
- Recreational services continue to grow
- To align with current Corps policies/regulations
- Use of new technology and maps for greater accuracy and efficiency
- Respond to changing land usage
- Balance resources with partner and stakeholder interests
- Proactively prepare for resource demands from off-lake influences
- Sustainably manage the lake's resources for future generations

The Master Plan...

- Plans for visitors
- Manages natural resources
- Designates Land Uses



Land Classification

- Project Operations
- High Density Recreation
- Environmentally Sensitive Areas
- Multiple Resource Management Lands
- Water Surface



Land Classification

- Multiple Resource Management Lands may include:
 - Low Density Recreation
 - Wildlife Management
 - Future/Inactive Recreation Areas
 - Vegetative Management





Land Classification

- Water Surface may include:
 - Restricted
 - Designated No-Wake
 - Fish and Wildlife Sanctuary
 - Open Recreation



Planning and Management

Master Plan
Guidance
and Vision

Operational Management Plan (OMP)

Detailed Management and Administrative Functions

OMP Appendices

Shoreline Management Plan (SMP)

Implementation and Rules

We Want Your Input

- This is your opportunity to let USACE know how you would like the lake to be managed in the future!
- Watch for future opportunities to comment as the draft plan is developed.



We Want Your Input

 Comments may be submitted via mail, email, fax or the project website with attention to: Dana Coburn, Chief, Environmental Branch, Planning and Environmental, USACE, Little Rock District, P.O. Box 867, Little Rock, AR 72203

Fax: (501) 324-5605

Email: CESWL-BSMasterPlan@usace.army.mil

Website:

http://www.swl.usace.army.mil/Missions/Planning/BullShoalsLake
MasterPlanRevision.aspx

 Written comments must be postmarked, e-mailed, faxed, or otherwise submitted by September 30, 2014

Questions and Answers

Thank You!


For More Information Contact:

Tony Porter, Acting Chief, Environmental Branch,
Planning and Environmental,
USACE, Little Rock District

P.O. Box 867

Little Rock, AR 72203

Email: Tony.Porter@usace.army.mil



How to Comment

Comments are due by September 30, 2014

Please return your comment sheet in the comment box by the registration table before leaving OR

Mail, email, or fax comments to:
Dana Coburn, Chief,
Environmental Branch,
Planning and Environmental,
USACE, Little Rock District
P.O. Box 867
Little Rock, AR 72203

Fax: (501) 324-5605

Email: CESWL-BSMasterPlan@usace.army.mil

For more information: http://go.usa.gov/5hGF

Comments must be postmarked, e-mailed, faxed, or hand delivered by September 30, 2014



Bull Shoals Lake Master Plan Environmental Assessment

The Little Rock District is proposing to update the Bull Shoals Lake Master Plan.

The District will prepare an Environmental Assessment (EA) to evaluate the potential environmental and social effects of proposed changes to the Master Plan.

Your input is important!

Your feedback will help shape the vision for Bull Shoals Lake in the future.

Please let us know:

How would you like to see Bull Shoals Lake in 20 years? What about Bull Shoals Lake is most important to you? What changes, if any, would you like to see at the lake?





Why Revise the Master Plan?

- The current Plan was developed in 1975
- Visitation and resource demands are greater than predicted
- Bull Shoals Lake is now a national tourist destination
- Recreational services continue to grow
- To align with current Corps policies/regulations
- Use of new technology and maps for greater accuracy and efficiency
- Respond to changing land usage
- Balance resources with partner and stakeholder interests
- Proactively prepare for resource demands from offlake influences
- Sustainably manage the lake's resources for future generations





Issues Potentially Evaluated in the Environmental Assessment

- Land Use
- Recreational Facilities
- Visual and Aesthetic Impacts
- Fish and Wildlife
- Threatened and Endangered Species
- Cultural and Historic Resources
- Economic Development
- Public Safety
- Water Supply
- Flood Risk Management
- Water Quality

Please comment on these or other issues that should be considered in the environmental assessment








Operational Management Plan (OMP)

Detailed Management and Administrative Functions



OMP Appendices

Shoreline Management Plan (SMP)

Implementation and Rules

Bull Shoals Lake Master Plan Revision Timeline



Planning
began in
April 2014

Pata Collection and Public input to Draft Plan

Summer 2015
Public review of Draft Master
Plan and Draft Environmental
Assessment (EA)


Fall 2015
Final Master Plan
and EA released


August 2014

Agency and Public

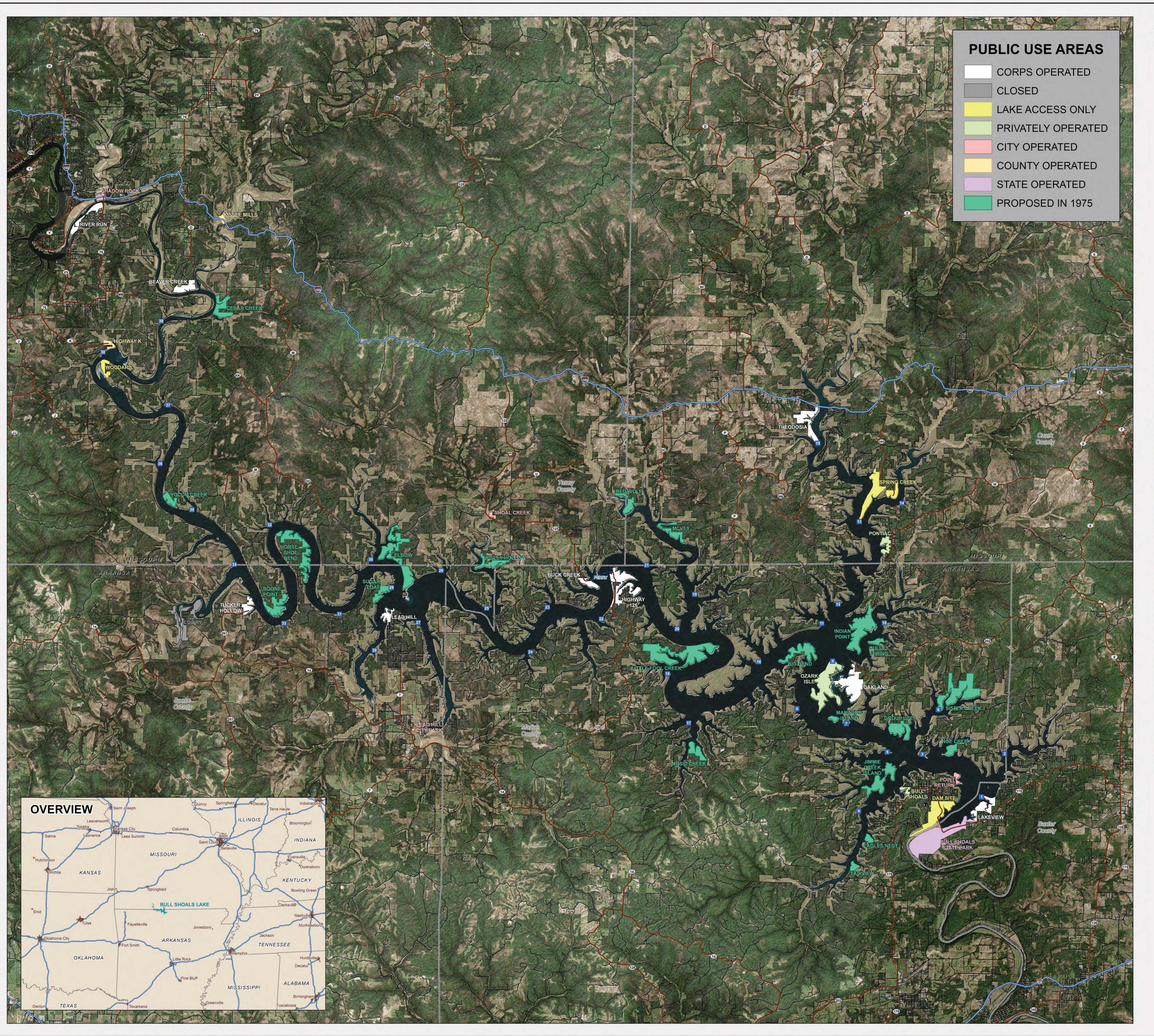
Scoping Workshops

Summer 2015
 Public Meeting on Draft
 Master Plan and Draft EA









BULL SHOALS LAKE RECREATION AREAS



NAME	OPERATED BY	ACRES
BEAVER CREEK PARK	CORPS OPERATED	128
BIG BEND PARK - FUTURE	PROPOSED IN 1975	221
BOONE POINT PARK- FUTURE	PROPOSED IN 1975	190
BUCK CREEK PARK	CORPS OPERATED	80
BULL SHOALS PARK	PRIVATELY OPERATED	37
BULL SHOALS STATE PARK	STATE OPERATED	710
CEDAR CREEK PARK- FUTURE	PROPOSED IN 1975	171
DAM SITE PARK	LAKE ACCESS ONLY	312
EAGLES NEST PARK - FUTURE	PROPOSED IN 1975	42
ELBOW PARK - FUTURE	PROPOSED IN 1975	434
FAIRVIEW PARK - FUTURE	PROPOSED IN 1975	45
GROUP USE PARK- FUTURE	PROPOSED IN 1975	185
GULLEY SPRING PARK-FUTURE	PROPOSED IN 1975	49
HIGHWAY 125 PARK	CORPS OPERATED	346
HIGHWAY K PARK	COUNTY OPERATED	40
HORSE SHOE BEND PARK - FUTURE	PROPOSED IN 1975	307
INDIAN POINT PARK- FUTURE	PROPOSED IN 1975	415
JIMMIE CREEK ISLAND PARK - FUTURE	PROPOSED IN 1975	248
KISSEE MILLS PARK	COUNTY OPERATED	31
LAKEVIEW PARK	CORPS OPERATED	182
LEAD HILL CITY PARK	CITY OPERATED	7
LEAD HILL PARK	CORPS OPERATED	74
LITTLE FOOL CREEK PARK - FUTURE	PROPOSED IN 1975	638
LOWRY PARK	CLOSED	269
MARINERS ISLAND PARK-FUTURE	PROPOSED IN 1975	29
MCVEY PARK-FUTURE	PROPOSED IN 1975	120
MUSIC CREEK PARK - FUTURE	PROPOSED IN 1975	121
NOE CREEK PARK-FUTURE	PROPOSED IN 1975	73
OAKLAND PARK	CORPS OPERATED	380
OZARK ISLE PARK	PRIVATELY OPERATED	462
POINT RETURN PARK	CITY OPERATED	31
PONTIAC PARK	PRIVATELY OPERATED	86
RED WOLF PARK- FUTURE	PROPOSED IN 1975	104
RISLEY HOLLOW PARK- FUTURE	PROPOSED IN 1975	119
RIVER RUN PARK	CORPS OPERATED	137
SHADOW ROCK PARK	CITY OPERATED	40
SHOAL CREEK PARK	CITY OPERATED	22
SISTER CREEK PARK- FUTURE	PROPOSED IN 1975	502
SPRING CREEK PARK	LAKE ACCESS ONLY	332
SUGAR LOAF PARK - FUTURE	PROPOSED IN 1975	99
THEODOSIA PARK	CORPS OPERATED	241
TUCKER HOLLOW PARK	CORPS OPERATED	94
WOODARD PARK	LAKE ACCESS ONLY	61
YOCUM CREEK PARK-FUTURE	PROPOSED IN 1975	82

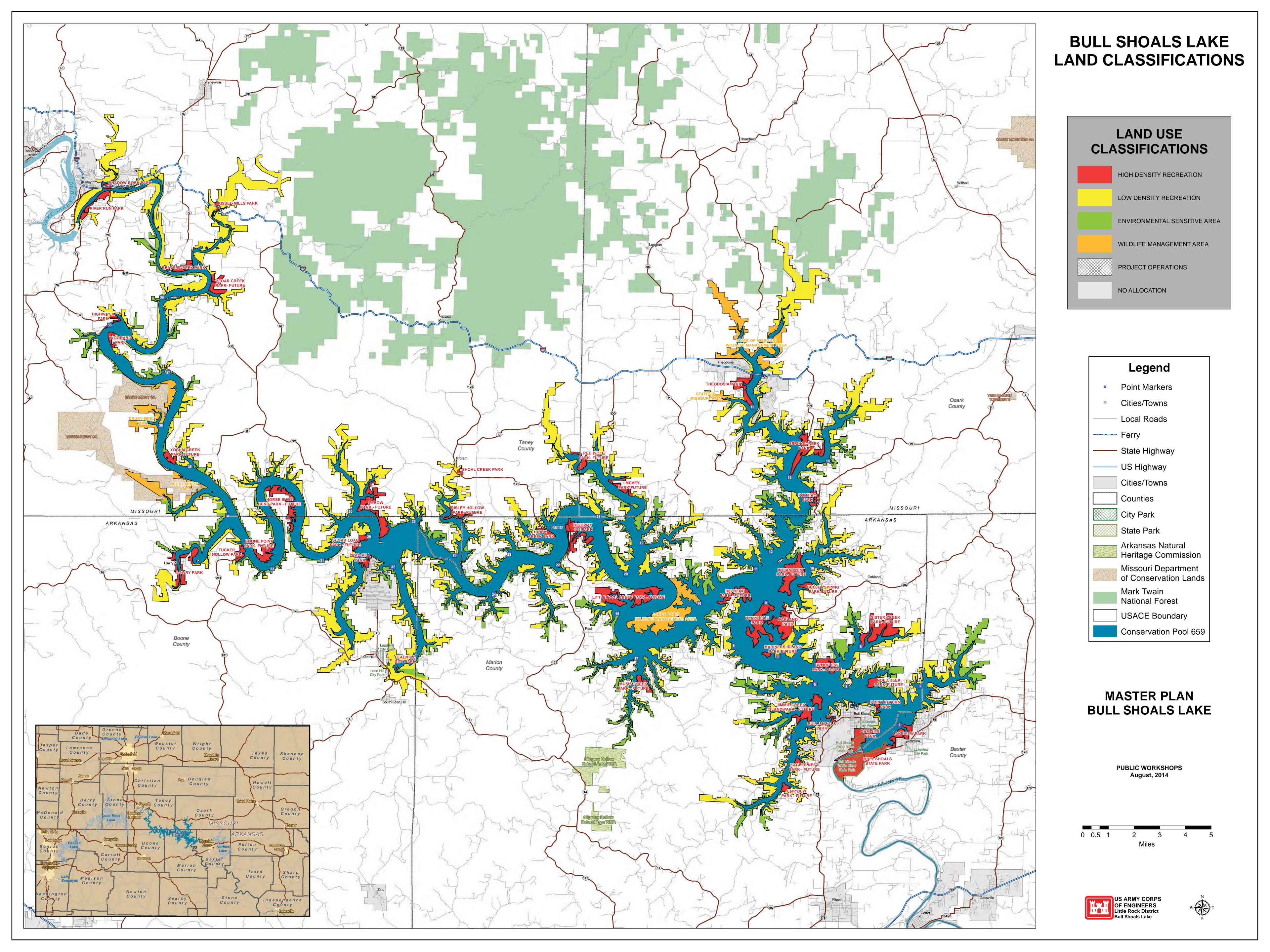
MASTER PLAN BULL SHOALS LAKE

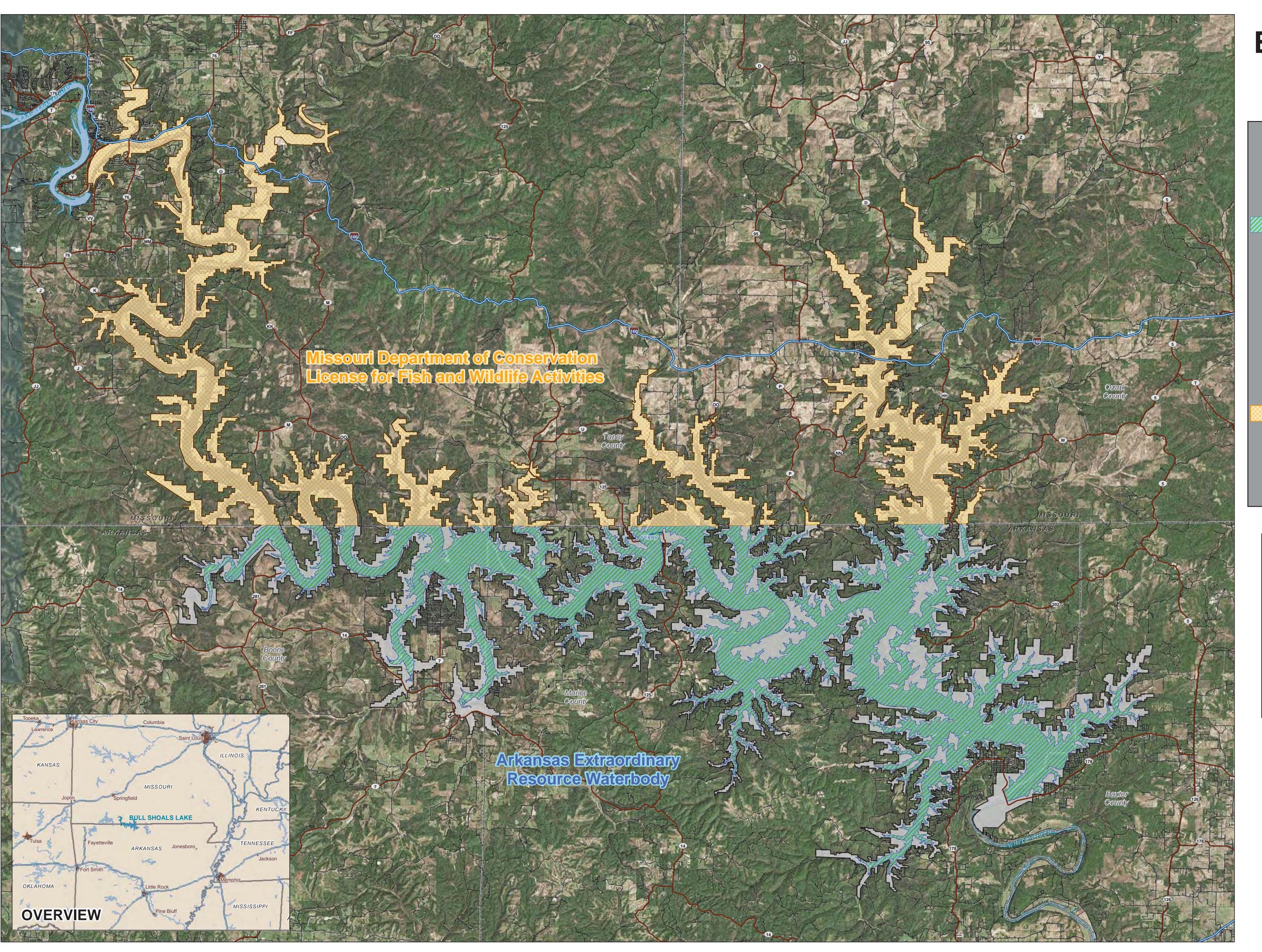
Imagery Date: 2010/2011

Miles
0 2.5 5









BULL SHOALS LAKE

LAND AND WATER STATE DESIGNATIONS AND USES

Arkansas Extraordinary
Resource Waterbody

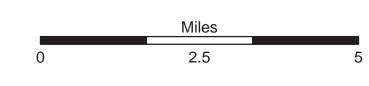
Designated by the Arkansas Pollution
Control and Ecology Commission
Extraordinary Resource Water:
This beneficial use is a combination of the chemical, physical, and biological characteristics of a waterbody and its watershed which is characterized by scenic beauty, aesthetics, scientific values, broad scope recreation potential, and intangible social values.

Missouri Department of Conservation License for Fish and Wildlife Activities

The license grants Missouri Department of Conservation non-exclusive use of lands and waters for fish and wildlife activities. For example uses may include: planting harvesting vegetation for wildlife purpose, stocking fish, habitat development, etc...

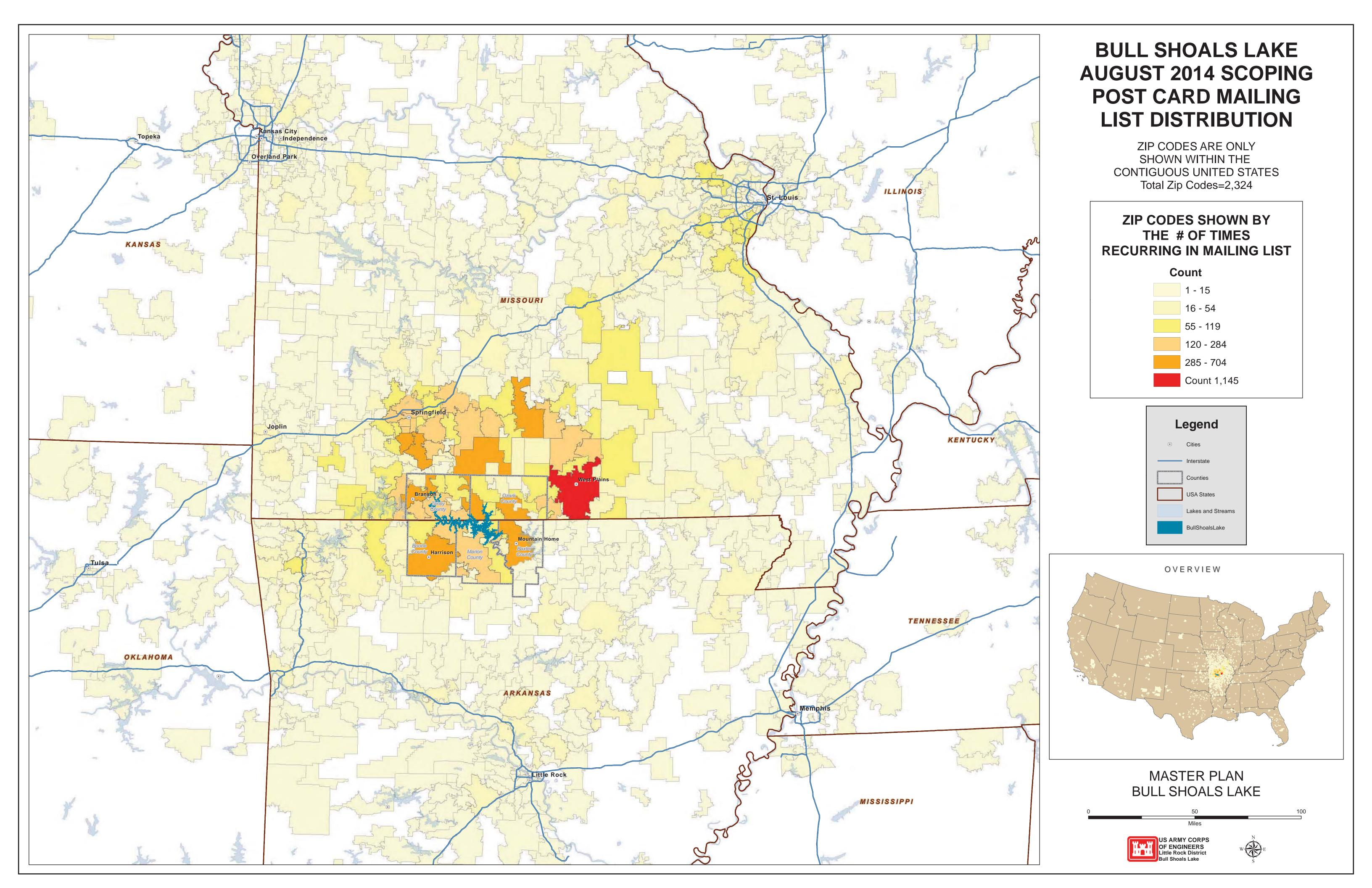
MASTER PLAN BULL SHOALS LAKE

Imagery Date: 2010/2011









Appendix F Public Scoping Comments



Please use this form to respond to the following three questions that will be asked in this workshop. You may also use this form to provide additional comments about how you would like to see the Bull Shoals Lake Master Plan revised or on the issues that should be studied before a decision is made on Master Plan revisions.

Privacy Act of 1974, 5 U.S.C. § 552a

How would yo	u like to see Bu	ıll Shoals Lak	e in 20 years	?		
- soull	bably (10	to for	the can	page of	ears but for	-ul.
What about Bu	all Shoals Lake	is most impo		What is the I	east important to you?	5
What changes	, if any, would	you like to se	e at the lake	?		
Additional con	nments on the	most		her the	at should be studied:	
We lake	and it	all go	da Oct o	Typing .	pulpe that co	ne.
	Branch, Planning	and Environmen .) 324-5605, Em a	tal, USACE, Little ail: CESWL-BSM	e Rock District, P esterPlan@usace	tention to: Dana Coburn, Chief, O. Box 867, Little Rock, AR 7220 .army.mil	
Written co	omments must be	4384 10041 100	e: http://go.usa. nailed, faxed, or		itted by September 30, 2014.	
Age (optional)	18 – 29	30 – 40	41 – 50	51 - 64	65 and older	



Please use this form to respond to the following three questions that will be asked in this workshop. You may also use this form to provide additional comments about how you would like to see the Bull Shoals Lake Master Plan revised or on the issues that should be studied before a decision is made on Master Plan revisions.

				a Alas	/ Y. // . C. 2224
CHMIIIA Sports	u like to see Bu	ull Shoals Lak park@~Ca			hing & boating
What about B		is most impo			east important to you? _
Least: 7	hat the	parksy	lake ar	NOT T	taken care of
What changes	if any would	vou like to se	e at the lake	,	
BOAT RA Additional cor	n di utai in a ments on the	Master Plan F	ned/ LACAL Revision or al	oout issues th	troled is peses at should be studied: previous by Clo
BONT RA Additional cor	maintain Inps ma	Master Plan F	ned/ LACAL Revision or al	oout issues th	at should be studied:
Additional con ASP HOW CIT	nments on the h min or Signature of the submitted Branch, Planning	Master Plan F STEIN A: Via mail, email, f	Revision or ale	cout issues the angle of the state of the st	at should be studied: Previous by Classical And They And
Additional cort	ments on the may be submitted Branch, Planning Fax: (50)	Master Plan F STEIN A via mail, email, f and Environment 1) 324-5605, Ema	Revision or ale TO NU I ax or the project tal, USACE, Little ail: CESWL-BSMa e: http://go.usa.us	t website with at e Rock District, PasterPlan@usace	at should be studied: Previous by Classical And They And



Please use this form to respond to the following three questions that will be asked in this workshop. You may also use this form to provide additional comments about how you would like to see the Bull Shoals Lake Master Plan revised or on the issues that should be studied before a decision is made on Master Plan revisions.

Feel free to take an extra form and send it back by September 30, 2014, to USACE at the addresses below.

Your Name/Organization: How would you like to see Bull Shoals Lake in 20 years? What about Bull Shoals Lake is most important to you? What is the least important to you? What changes, if any, would you like to see at the lake?_ Additional comments on the Master Plan Revision or about issues that should be studied: Come Comments may be submitted via mail, email, fax or the project website with attention to: Dana Coburn, Chief, Environmental Branch, Planning and Environmental, USACE, Little Rock District, P.O. Box 867, Little Rock, AR 72203. Fax: (501) 324-5605, Email: CESWL-BSMasterPlan@usace.army.mil Website: http://go.usa.gov/5hGF Written comments must be postmarked, e-mailed, faxed, or otherwise submitted by September 30, 2014. Age 30 - 4051 - 6465 and older 18 - 2941 - 50(optional)



Please use this form to respond to the following three questions that will be asked in this workshop. You may also use this form to provide additional comments about how you would like to see the Bull Shoals Lake Master Plan revised or on the issues that should be studied before a decision is made on Master Plan revisions.

Feel free to take an extra form and send it back by September 30, 2014, to USACE at the addresses below.

Privacy Act of 1974, 5 U.S.C. § 552a

Twould like to see an emphasis on Maintaining the lake's cleanliness and large of undereloped and peaceful shoreline. The current access areas need to be made controlled by the COE and not sold to private compenies. What about Bull Shoals Lake is most important to you? What is the least important to you?	T would I			e in 20 years		Slocalianes ca	d large a
What about Bull Shoals Lake is most important to you? What is the least important to you? Gass Fisking Pristing Geouty Protected Shoreling for wildlife (6irl watching) What changes, if any, would you like to see at the lake? Comments may be submitted via mail, email, fax or the project website with attention to: Dana Coburn, Chief, Environmental Branch, Planning and Environmental, USACE, Little Rock District, P.O. Box 867, Little Rock, AR 7220 Fax: (501) 324-5605, Email: CESWL-BSMasterPlan@usace.army.mil Website: http://go.usa.gov/5hGF Written comments must be postmarked, e-mailed, faxed, or otherwise submitted by September 30, 2014. Age							. //
What about Bull Shoals Lake is most important to you? What is the least important to you?							TO DE PIG
Protected Shoreline for wildlife / 6 in watching. What changes, if any, would you like to see at the lake? Comments may be submitted via mail, email, fax or the project website with attention to: Dana Coburn, Chief, Environmental Branch, Planning and Environmental, USACE, Little Rock District, P.O. Box 867, Little Rock, AR 7220 Fax: (501) 324-5605, Email: CESWL-BSMasterPlan@usace.army.mil Website: http://go.usa.gov/5hGF Written comments must be postmarked, e-mailed, faxed, or otherwise submitted by September 30, 2014. Age 18-29 30-40 41-50 51-64 65 and older	AND CONTIONS	ed by the car	- and hal	3010 10 pr	TOUTE COPPE	4/1/e>、	
Protected Shoreline for wildlife / 6 in watching. What changes, if any, would you like to see at the lake? Comments may be submitted via mail, email, fax or the project website with attention to: Dana Coburn, Chief, Environmental Branch, Planning and Environmental, USACE, Little Rock District, P.O. Box 867, Little Rock, AR 7220 Fax: (501) 324-5605, Email: CESWL-BSMasterPlan@usace.army.mil Website: http://go.usa.gov/5hGF Written comments must be postmarked, e-mailed, faxed, or otherwise submitted by September 30, 2014. Age 18-29 30-40 41-50 51-64 65 and older		All Care and the C	72457	111			
Protected Shoreline for wildlife / 6 in watching. What changes, if any, would you like to see at the lake? Comments may be submitted via mail, email, fax or the project website with attention to: Dana Coburn, Chief, Environmental Branch, Planning and Environmental, USACE, Little Rock District, P.O. Box 867, Little Rock, AR 7220 Fax: (501) 324-5605, Email: CESWL-BSMasterPlan@usace.army.mil Website: http://go.usa.gov/5hGF Written comments must be postmarked, e-mailed, faxed, or otherwise submitted by September 30, 2014. Age 18-29 30-40 41-50 51-64 65 and older	What about R	ull Shoals Lake	is most impo	rtant to you?	What is the	least important	to you?
Protected Shoreline for wildlife / 6ith watching. What changes, if any, would you like to see at the lake? Additional comments on the Master Plan Revision or about issues that should be studied: Comments may be submitted via mail, email, fax or the project website with attention to: Dana Coburn, Chief, Environmental Branch, Planning and Environmental, USACE, Little Rock District, P.O. Box 867, Little Rock, AR 7220 Fax: (501) 324-5605, Email: CESWL-BSMasterPlan@usace.army.mil Website: http://go.usa.gov/5hGF Written comments must be postmarked, e-mailed, faxed, or otherwise submitted by September 30, 2014. Age 18-29 30-40 41-50 51-64 65 and older			is most impo	realic to you.	Wilde is the	icase important	to you
What changes, if any, would you like to see at the lake? Additional comments on the Master Plan Revision or about issues that should be studied: Comments may be submitted via mail, email, fax or the project website with attention to: Dana Coburn, Chief, Environmental Branch, Planning and Environmental, USACE, Little Rock District, P.O. Box 867, Little Rock, AR 7220 Fax: (501) 324-5605, Email: CESWL-BSMasterPlan@usace.army.mil Website: http://go.usa.gov/5hGF Written comments must be postmarked, e-mailed, faxed, or otherwise submitted by September 30, 2014. Age 18-29 30-40 41-50 51-64 65 and older			the				
What changes, if any, would you like to see at the lake? Additional comments on the Master Plan Revision or about issues that should be studied: Comments may be submitted via mail, email, fax or the project website with attention to: Dana Coburn, Chief, Environmental Branch, Planning and Environmental, USACE, Little Rock District, P.O. Box 867, Little Rock, AR 7220 Fax: (501) 324-5605, Email: CESWL-BSMasterPlan@usace.army.mil Website: http://go.usa.gov/5hGF Written comments must be postmarked, e-mailed, faxed, or otherwise submitted by September 30, 2014. Age 18-29 30-40 41-50 51-64 65 and older				vatching.			
Comments may be submitted via mail, email, fax or the project website with attention to: Dana Coburn, Chief, Environmental Branch, Planning and Environmental, USACE, Little Rock District, P.O. Box 867, Little Rock, AR 7220 Fax: (501) 324-5605, Email: CESWL-BSMasterPlan@usace.army.mil Website: http://go.usa.gov/5hGF Written comments must be postmarked, e-mailed, faxed, or otherwise submitted by September 30, 2014.				0		"	,
Comments may be submitted via mail, email, fax or the project website with attention to: Dana Coburn, Chief, Environmental Branch, Planning and Environmental, USACE, Little Rock District, P.O. Box 867, Little Rock, AR 7220 Fax: (501) 324-5605, Email: CESWL-BSMasterPlan@usace.army.mil Website: http://go.usa.gov/5hGF Written comments must be postmarked, e-mailed, faxed, or otherwise submitted by September 30, 2014.							
Comments may be submitted via mail, email, fax or the project website with attention to: Dana Coburn, Chief, Environmental Branch, Planning and Environmental, USACE, Little Rock District, P.O. Box 867, Little Rock, AR 7220 Fax: (501) 324-5605, Email: CESWL-BSMasterPlan@usace.army.mil Website: http://go.usa.gov/5hGF Written comments must be postmarked, e-mailed, faxed, or otherwise submitted by September 30, 2014.							
Comments may be submitted via mail, email, fax or the project website with attention to: Dana Coburn, Chief, Environmental Branch, Planning and Environmental, USACE, Little Rock District, P.O. Box 867, Little Rock, AR 7220 Fax: (501) 324-5605, Email: CESWL-BSMasterPlan@usace.army.mil Website: http://go.usa.gov/5hGF Written comments must be postmarked, e-mailed, faxed, or otherwise submitted by September 30, 2014.			225	2 22 2			
Comments may be submitted via mail, email, fax or the project website with attention to: Dana Coburn, Chief, Environmental Branch, Planning and Environmental, USACE, Little Rock District, P.O. Box 867, Little Rock, AR 7220 Fax: (501) 324-5605, Email: CESWL-BSMasterPlan@usace.army.mil Website: http://go.usa.gov/5hGF Written comments must be postmarked, e-mailed, faxed, or otherwise submitted by September 30, 2014. Age 18-29 30-40 41-50 51-64 65 and older	What changes	, if any, would y	you like to se	e at the lake	?		
Comments may be submitted via mail, email, fax or the project website with attention to: Dana Coburn, Chief, Environmental Branch, Planning and Environmental, USACE, Little Rock District, P.O. Box 867, Little Rock, AR 7220 Fax: (501) 324-5605, Email: CESWL-BSMasterPlan@usace.army.mil Website: http://go.usa.gov/5hGF Written comments must be postmarked, e-mailed, faxed, or otherwise submitted by September 30, 2014. Age 18-29 30-40 41-50 51-64 65 and older							
Comments may be submitted via mail, email, fax or the project website with attention to: Dana Coburn, Chief, Environmental Branch, Planning and Environmental, USACE, Little Rock District, P.O. Box 867, Little Rock, AR 7220 Fax: (501) 324-5605, Email: CESWL-BSMasterPlan@usace.army.mil Website: http://go.usa.gov/5hGF Written comments must be postmarked, e-mailed, faxed, or otherwise submitted by September 30, 2014. Age 18-29 30-40 41-50 51-64 65 and older							
Comments may be submitted via mail, email, fax or the project website with attention to: Dana Coburn, Chief, Environmental Branch, Planning and Environmental, USACE, Little Rock District, P.O. Box 867, Little Rock, AR 7220 Fax: (501) 324-5605, Email: CESWL-BSMasterPlan@usace.army.mil Website: http://go.usa.gov/5hGF Written comments must be postmarked, e-mailed, faxed, or otherwise submitted by September 30, 2014. Age 18-29 30-40 41-50 51-64 65 and older							
Comments may be submitted via mail, email, fax or the project website with attention to: Dana Coburn, Chief, Environmental Branch, Planning and Environmental, USACE, Little Rock District, P.O. Box 867, Little Rock, AR 7220 Fax: (501) 324-5605, Email: CESWL-BSMasterPlan@usace.army.mil Website: http://go.usa.gov/5hGF Written comments must be postmarked, e-mailed, faxed, or otherwise submitted by September 30, 2014. Age 18-29 30-40 41-50 51-64 65 and older	507 XX 11 - 2 - 2						
Comments may be submitted via mail, email, fax or the project website with attention to: Dana Coburn, Chief, Environmental Branch, Planning and Environmental, USACE, Little Rock District, P.O. Box 867, Little Rock, AR 7220 Fax: (501) 324-5605, Email: CESWL-BSMasterPlan@usace.army.mil Website: http://go.usa.gov/5hGF Written comments must be postmarked, e-mailed, faxed, or otherwise submitted by September 30, 2014. Age 18-29 30-40 41-50 51-64 65 and older			***			***************************************	
Comments may be submitted via mail, email, fax or the project website with attention to: Dana Coburn, Chief, Environmental Branch, Planning and Environmental, USACE, Little Rock District, P.O. Box 867, Little Rock, AR 7220 Fax: (501) 324-5605, Email: CESWL-BSMasterPlan@usace.army.mil Website: http://go.usa.gov/5hGF Written comments must be postmarked, e-mailed, faxed, or otherwise submitted by September 30, 2014. Age 18-29 30-40 41-50 51-64 65 and older							
Environmental Branch, Planning and Environmental, USACE, Little Rock District, P.O. Box 867, Little Rock, AR 7220 Fax: (501) 324-5605, Email: CESWL-BSMasterPlan@usace.army.mil Website: http://go.usa.gov/5hGF Written comments must be postmarked, e-mailed, faxed, or otherwise submitted by September 30, 2014. Age 18-29 30-40 41-50 51-64 65 and older	Additional con	nments on the I	Master Plan F	Revision or al	out issues th	at should be st	udied:
Environmental Branch, Planning and Environmental, USACE, Little Rock District, P.O. Box 867, Little Rock, AR 7220 Fax: (501) 324-5605, Email: CESWL-BSMasterPlan@usace.army.mil Website: http://go.usa.gov/5hGF Written comments must be postmarked, e-mailed, faxed, or otherwise submitted by September 30, 2014. Age 18-29 30-40 41-50 51-64 65 and older	Additional con	nments on the I	Master Plan F	Revision or at		at should be st	udied:
Environmental Branch, Planning and Environmental, USACE, Little Rock District, P.O. Box 867, Little Rock, AR 7220 Fax: (501) 324-5605, Email: CESWL-BSMasterPlan@usace.army.mil Website: http://go.usa.gov/5hGF Written comments must be postmarked, e-mailed, faxed, or otherwise submitted by September 30, 2014. Age 18-29 30-40 41-50 51-64 65 and older	Additional con	nments on the I	Master Plan F	Revision or al		at should be st	udied:
Environmental Branch, Planning and Environmental, USACE, Little Rock District, P.O. Box 867, Little Rock, AR 7220 Fax: (501) 324-5605, Email: CESWL-BSMasterPlan@usace.army.mil Website: http://go.usa.gov/5hGF Written comments must be postmarked, e-mailed, faxed, or otherwise submitted by September 30, 2014. Age 18-29 30-40 41-50 51-64 65 and older	Additional con	nments on the I	Master Plan F	Revision or al		at should be st	udied:
Environmental Branch, Planning and Environmental, USACE, Little Rock District, P.O. Box 867, Little Rock, AR 7220 Fax: (501) 324-5605, Email: CESWL-BSMasterPlan@usace.army.mil Website: http://go.usa.gov/5hGF Written comments must be postmarked, e-mailed, faxed, or otherwise submitted by September 30, 2014. Age 18-29 30-40 41-50 51-64 65 and older	Additional con	nments on the I	Master Plan F	Revision or al		at should be st	udied:
Fax: (501) 324-5605, Email: CESWL-BSMasterPlan@usace.army.mil Website: http://go.usa.gov/5hGF Written comments must be postmarked, e-mailed, faxed, or otherwise submitted by September 30, 2014. Age 18-29 30-40 41-50 51-64 65 and older							
Website: http://go.usa.gov/5hGF Written comments must be postmarked, e-mailed, faxed, or otherwise submitted by September 30, 2014. Age $18-29$ $30-40$ $41-50$ $51-64$ 65 and older	Comments I	may be submitted v	via mail, email, f	ax or the project	t website with a	ttention to: Dana Co	oburn, Chief,
Written comments must be postmarked, e-mailed, faxed, or otherwise submitted by September 30, 2014. Age $18-29$ $30-40$ $41-50$ $51-64$ 65 and older	Comments i	may be submitted v Branch, Planning a	via mail, email, f and Environmen	ax or the project	t website with at	ttention to: Dana Co .O. Box 867, Little R	oburn, Chief,
Age 18 – 29 30 – 40 41 – 50 51 – 64 65 and older	Comments I	may be submitted v Branch, Planning a	via mail, email, f and Environmen) 324-5605, Em a	ax or the project tal, USACE, Little ail: CESWL-BSMa	t website with at e Rock District, P asterPlan@usace	ttention to: Dana Co .O. Box 867, Little R	oburn, Chief,
	Comments I	may be submitted v Branch, Planning a	via mail, email, f and Environmen) 324-5605, Em a	ax or the project tal, USACE, Little ail: CESWL-BSMa	t website with at e Rock District, P asterPlan@usace	ttention to: Dana Co .O. Box 867, Little R	oburn, Chief,
	Comments i Environmental	may be submitted v Branch, Planning a Fax: (501	via mail, email, f and Environmen) 324-5605, Ema Website	ax or the project tal, USACE, Little ail: <u>CESWL-BSMa</u> e: http://go.usa.	t website with at e Rock District, P asterPlan@usace gov/5hGF	ttention to: Dana Co .O. Box 867, Little R e.army.mil	oburn, Chief, Rock, AR 7220
optional) \bigcirc	Comments i Environmental Written co	may be submitted v Branch, Planning a Fax: (501 omments must be p	via mail, email, f and Environmen) 324-5605, Ema Website postmarked, e-n	ax or the project tal, USACE, Little ail: <u>CESWL-BSMa</u> e: http://go.usa.a nailed, faxed, or	t website with at e Rock District, P asterPlan@usace gov/5hGF otherwise subm	ttention to: Dana Co .O. Box 867, Little R e.army.mil	oburn, Chief, Rock, AR 7220
77	Comments in Environmental Written co	may be submitted v Branch, Planning a Fax: (501 omments must be p	via mail, email, f and Environmen) 324-5605, Ema Website postmarked, e-n	ax or the project tal, USACE, Little ail: <u>CESWL-BSMa</u> e: http://go.usa.a nailed, faxed, or	t website with at e Rock District, P asterPlan@usace gov/5hGF otherwise subm	ttention to: Dana Co .O. Box 867, Little R e.army.mil	oburn, Chief, Rock, AR 7220
z	Comments of Environmental Written co	may be submitted v Branch, Planning a Fax: (501 omments must be p	via mail, email, f and Environmen) 324-5605, Ema Website postmarked, e-n	ax or the project tal, USACE, Little ail: <u>CESWL-BSMa</u> e: http://go.usa.a nailed, faxed, or	t website with at e Rock District, P asterPlan@usace gov/5hGF otherwise subm	ttention to: Dana Co .O. Box 867, Little R e.army.mil	oburn, Chief, Rock, AR 7220



Please use this form to respond to the following three questions that will be asked in this workshop. You may also use this form to provide additional comments about how you would like to see the Bull Shoals Lake Master Plan revised or on the issues that should be studied before a decision is made on Master Plan revisions.

Your Na Pri	vacy <i>i</i>	Act of	1974	, 5 U.S	S.C. § 55	52a
E-mail:						
How would you	u like to see B	uli Shoals I ak	re in 20 vears	2		
					PORTUNITIES	
•					0	
What about Ru	ıll Shoale I akı	is most impo	ortant to you?	What is the l	east important to you	12
Acci	ESS TO WA	TER ACTIVIT	1165 (IE) PA	IVED ROADS, I	NAUKING/HIKING PA	THS
THERE	15 No	LEAST IMPOI	RTANT		,	
				_		
What changes,	, if any, would RESTRICT			?	WW 174	
BE MORE W		25,		DWNERS		
: TO TOWN W		Report		, in the second		
Additional com	ments on the	Master Plan I	Revision or al	out issues th	at should be studied:	
WE WOULD	LIKE TO	SEE A LOI	N DENSITY	PLAN THAT	ALLOWS FOR S	OME
MOWING DI	F CORP Prop	DERTY ALDNO	WITH GODI	Access TO	Doers + EASY	
AUAIL ABIL	ITY OF DO	CK PERMIT	3			
	Branch, Planning	and Environmen	ital, USACE, Little		ention to: Dana Coburn, (O. Box 867, Little Rock, AF army.mil	
	1000 TOO 1000 TOO 1000	153	e: http://go.usa.j	(UK-19) (C2-64)	The second second of the second secon	
Written co	omments must be			T	tted by September 30, 20	14.
Age (optional)	18 – 29	30 – 40	41-50	51 – 64	65 and older	



Please use this form to respond to the following three questions that will be asked in this workshop. You may also use this form to provide additional comments about how you would like to see the Bull Shoals Lake Master Plan revised or on the issues that should be studied before a decision is made on Master Plan revisions.

Privacy Act of 1974, 5 U.S.C. § 552a Addres E-mail
How would you like to see Bull Shoals Lake in 20 years? Quarter, NATURAL AND CLEAN
What about Bull Shoals Lake is most important to you? What is the least important to you? INSTITUTE NOISE POLLUTION CONTROLS! CONTINUE TO KEEP MOTORIZED VEHILLES, INCLUDING ATU'S, OFF CORPS LAND - PARTICULARLY ALL BUT HIGH DENSITY RECRENTION DESIGNATED AREAS
What changes, if any, would you like to see at the lake? RECLASSIFY JIMMY CREEK - FUTURE PAME AS ENVIRONMENTALLY SENATIVE OR WELCLEE MANAGEMENT AREA — ONLY ACCESS IS BY PAINATE ROAD THROUGH 3+ MILES OF CHARISON FAMILY PROPERTY. THE LAND ON EITHE SIDE OF THE ACCESS ROAD IS REFECTIVELY A PRIVATE WAS AND WILL MUST LIKELY BE PLACED IN A CONSERVANCY. ALL OF THE CURRENT ENVIRONMENTALLY SENASAIVE Additional comments on the Master Plan Revision or about issues that should be studied:
DESIGNATIONS IN THE IMMEDIATE AREA SHOULD REMAIN AS SUCH OR RECLASSIFIES
Comments may be submitted via mail, email, fax or the project website with attention to: Dana Coburn, Chief, Environmental Branch, Planning and Environmental, USACE, Little Rock District, P.O. Box 867, Little Rock, AR 72203. Fax: (501) 324-5605, Email: CESWL-BSMasterPlan@usace.army.mil Website: http://go.usa.gov/5hGF Written comments must be postmarked, e-mailed, faxed, or otherwise submitted by September 30, 2014.
Age 18-29 30-40 41-50 51-64 65 and older (optional)



Please use this form to respond to the following three questions that will be asked in this workshop. You may also use this form to provide additional comments about how you would like to see the Bull Shoals Lake Master Plan revised or on the issues that should be studied before a decision is made on Master Plan revisions.

Your Nai	ivacv	Act o	f 1974	4. 5 U.	S.C. §	552a
Address:				.,	3 - 3 - 3	0 0 _ 0
E-mail:						
				- 1	- : / 1/-	- R.,
How would yo	u like to see Bi	ull Shoals Lak ニレンニ	ke in 20 years	? /1 CL	EDN LAKE	<u> </u>
211111111111111111111111111111111111111	. <i>J.Pro</i> /CC	9, 0	050.			
What about Ri	ull Shoals I ake	is most imno	ortant to you	What is the le	east important to	vou?
QUALY OF	F WATER,	PEACE	AND QU	ièt	aust important to	,ou
	/				*	
						c
	water to the second					
What changes	, if any, would	you like to se	ee at the lake	?CHANE	USE CLASI	FICATION
CCC. AC	CESS A	7=Q.	E-7/110	MENIACY	SENSITIV	EHY
Additional con	nments on the	Master Plan	Revision or a	bout issues tha	nt should be studi	ed:
				7		
Comments	may be submitted	via mail, email.	fax or the project	t website with att	ention to: Dana Cobu	rn, Chief,
	Branch, Planning	and Environmer	ntal, USACE, Littl	e Rock District, P.	O. Box 867, Little Rock	
	Fax: (50)		e: http://go.usa	asterPlan@usace.	army.mil	
Written	omments must be			- ·	tted by September 30	. 2014.
William Co	on more be	position near to				€4750550 N
Age	18 – 29	30 – 40	41 – 50	51 – 64	65 and older	
(optional)	\bigcirc	\bigcirc	\bigcirc		\bigcirc	



Please use this form to respond to the following three questions that will be asked in this workshop. You may also use this form to provide additional comments about how you would like to see the Bull Shoals Lake Master Plan revised or on the issues that should be studied before a decision is made on Master Plan revisions.

Feel free to take an extra form and send it back by September 30, 2014, to USACE at the addresses below.

Drive ov A of A O 71 E I

Your Na Address	vacy F	ACL OI	1972	F, 5 U.	.5.0.9522
Addres.					
E-mail:					<u>, </u>
How would you	1.6			? as the	igh quality recreational
		2	5		
/ 1				1 1 11	east important to you?
					to see ATV's
	on the Co				
		` 0) ' '	7	
	m also a				, , , , , , , , , , , , , , , , , , , ,
3				\circ	limit these?
					like to see the
Jimmy Cree					
environme					a conservence in
)	Detmanent 4.	sild like monatement a rec
Additional com	ments on the l	iaster Plan R	evision or as	out issues the	at should be studied:
although	the use	of the la	eke as a	recreation	darea will increase
3.	0 11 1	0			
I am conc	erned that	a lack	of Plan	ning suere	sight will result in
					tention to: Dana Coburn, Chief,
					O. Box 867, Little Rock, AR 72203.
	Fax: (501)	324-5605, Em a	ail: CESWL-BSM	aster Plan@usace.	army.mil
		Website	: http://go.usa.	gov/5hGF	
Written co	mments must be p	ostmarked, e-n	nailed, faxed, or	otherwise submi	tted by September 30, 2014.
A	40.00	20 40	44 50	F4 C4	CF and ald-
Age (optional)	18 – 29	30 – 40	41 – 50	51-64	65 and older
			\bigcirc		



Please use this form to respond to the following three questions that will be asked in this workshop. You may also use this form to provide additional comments about how you would like to see the Bull Shoals Lake Master Plan revised or on the issues that should be studied before a decision is made on Master Plan revisions.

Feel free to take an	extra form and send	it back by Senter	mber 30, 2014, to	USACE at the addr	J.S.C. §	EEO.
Your Nar	ivacy i	ACL U	197	4, 5 L	J.S.C. 9	22
Address:						
E-mail:	J	J			0	
How would you The Lake	like to see Bu	II Shoals Lak	ce in 20 years Viable Central A	? I wo Clean PRK.	ald like for Source gw	ater
/			*		***************************************	
What about Bu Water guality	a wolify -	is most impo	ortant to you? I MON To the	What is the I	east important to you Confrol of Shore Line Ma	ou?
Least im	portant -	? 5%	ectrical	Gener	itim -	
What changes,	if any, would y	ou like to se	ee at the lake	?		
Additional com	ments on the I	daster Plan I	Revision or al	oout issues th	at should be studied	l:
				/		
	Branch, Planning a	nd Environmen	ital, USACE, Little		tention to: Dana Coburn O. Box 867, Little Rock, A .army.mil	
		Website	e: http://go.usa.	gov/5hGF		
Written co	mments must be p	oostmarked, e-r	mailed, faxed, or	otherwise subm	itted by September 30, 2	014.
Age	18 – 29	30 – 40	41-50	51 – 64	65 and older	
(optional)						



Please use this form to respond to the following three questions that will be asked in this workshop. You may also use this form to provide additional comments about how you would like to see the Bull Shoals Lake Master Plan revised or on the issues that should be studied before a decision is made on Master Plan revisions.

Your N. Priv	acy A	\ct of	1974	, 5 U.S	S.C. § 552a
Address	,			,	O
E-mail:					
How would you Look of th Surrounded	like to see B		ke in 20 years	I Lik	e the
SUBROUNDED	by AZ	156.5	/ '	0	
			- 37		
What about Rull	Shoals Lake	is most impo	ortant to you?	What is the le	east important to you?
# Hun Line	FISLE				1.2
)		J			
The BEAUL	y of M	he LAKK 9	+ TOREST	with N	o Houses
What changes, i	f any, would	you like to se	ee at the lake	?	
NONE	7.5	7			
Additional comn	nents on the	Master Plan	Revision or al	bout issues tha	nt should be studied:
y 		The state of the s		,	
y arrang and with the second arrange arrange	<u> </u>				
		:4			
	anch, Planning	and Environmer	ntal, USACE, Little		ention to: Dana Coburn, Chief, D. Box 867, Little Rock, AR 72203. army mil
			e: http://go.usa.		
Written com	ments must be		4945 - S. 5735 - 53		tted by September 30, 2014.
Age (optional)	18-29	30 – 40	41-50	51 – 64	65 and older



Please use this form to respond to the following three questions that will be asked in this workshop. You may also use this form to provide additional comments about how you would like to see the Bull Shoals Lake Master Plan revised or on the issues that should be studied before a decision is made on Master Plan revisions.

Feel free to take an extra form and send it back by September 30, 2014, to USACE at the addresses below. rivacy Act of 1974, 5 U.S.C. § 552a Address: E-mail: How would you like to see Bull Shoals Lake in 20 years? The same and is more Its lautip and severity are not found in most areas like we have What about Bull Shoals Lake is most important to you? What is the least important to you? Doating, Campany, Wildlife . Few peaple have a least emportant. Additional comments on the Master Plan Revision or about issues that should be studied: to more about it Comments may be submitted via mail, email, fax or the project website with attention to: Dana Coburn, Chief, Environmental Branch, Planning and Environmental, USACE, Little Rock District, P.O. Box 867, Little Rock, AR 72203. Fax: (501) 324-5605, Email: CESWL-BSMasterPlan@usace.army.mil Website: http://go.usa.gov/5hGF Written comments must be postmarked, e-mailed, faxed, or otherwise submitted by September 30, 2014. Age 51 - 6465 and older (optional)



Please use this form to respond to the following three questions that will be asked in this workshop. You may also use this form to provide additional comments about how you would like to see the Bull Shoals Lake Master Plan revised or on the issues that should be studied before a decision is made on Master Plan revisions.

Feel free to take an extra form and send it back by September 30, 2014, to USACE at the addresses below. vacy Act of 1974, 5 U.S.C. § 552a Address: E-mail: How would you like to see Bull Shoals Lake in 20 years? What about Bull Shoals Lake is most important to you? What is the least important to you? _____ MOST NOT LIKE CAKE OZARKSH(TURN INTO) What changes, if any, would you like to see at the lake? NDAE AS IS Additional comments on the Master Plan Revision or about issues that should be studied: Comments may be submitted via mail, email, fax or the project website with attention to: Dana Coburn, Chief, Environmental Branch, Planning and Environmental, USACE, Little Rock District, P.O. Box 867, Little Rock, AR 72203. Fax: (501) 324-5605, Email: CESWL-BSMasterPlan@usace.army.mil Website: http://go.usa.gov/5hGF Written comments must be postmarked, e-mailed, faxed, or otherwise submitted by September 30, 2014. 65 and older Age 30 - 4041 - 50(optional)



Please use this form to respond to the following three questions that will be asked in this workshop. You may also use this form to provide additional comments about how you would like to see the Bull Shoals Lake Master Plan revised or on the issues that should be studied before a decision is made on Master Plan revisions.

Your Na	acv A	ct of	1974	. 5 U.	S.C. §	552a
Address						
E-mail:						
How would you the SA Itish Da	like to see Bul me Bu nsity to	I Shoals Lak + May the	e in 20 years; be Cha WILL	rge s fe man	how De one of agrimat	nsity the area
What about Bull Keeping is mort	Shoals Lake is my Doct	s most impo lc+ Ma ant	ertant to you?	What is the I	east importan fath pe	t to you?
Everythe	ig about	- the	luh is	impor	tait	
What changes, i	f any, would y	ou like to se	e at the lake?	S Ame	As gr	uestrout 1
Additional comn	nents on the M	laster Plan R	Revision or ab	out issues th	at should be s	tudied:
				j		
	y be submitted viranch, Planning ar Fax: (501)	nd Environment 324-5605, Em a		Rock District, P. sterPlan@usace	O. Box 867, Little	
Written com	ments must be po	ostmarked, e-n	nailed, faxed, or	otherwise subm	itted by Septemb	er 30, 2014.
Age (optional)	18 – 29	30 – 40	41-50	51-64	65 and older	



Please use this form to respond to the following three questions that will be asked in this workshop. You may also use this form to provide additional comments about how you would like to see the Bull Shoals Lake Master Plan revised or on the issues that should be studied before a decision is made on Master Plan revisions.

Your Nar 2 7 Address:	ıvacy <i>F</i>	Act of	19/4	, 5 U.	S.C. § 552a
E-mail:					
19-0	55				
How would you	u like to see Bu	ıll Shoals Lak	ce in 20 years	?	
	1	•	C 11	1 1	
Keep	low-al	nely	(gellon) Alega	e
Funn	the Ro	1 that	lines mat	heen don	cloped time
into e	vildlig	ema	nagna	ent orea	
			//		east important to you?
Keepin	g Oslay	path a	ud me	dock a	and keep pallet
dock p	ternet !				
<i>V</i>			27		
all the	Lake U	impo	oriani	to muse	
What shanges	if any would	vou like te se	o at the lake	2	
What changes,	, ii aliy, would	you like to se	se at the lake	r	
Same	as ?	one			
Additional com	ments on the l	Master Plan I	Revision or al	out issues th	at should be studied:
			MANAGER 1		
West of the second control of the second con	ould be			• • • • • • • • • • • • • • • • • • •	7
	ock on				area - and
0 - 1	path yo	u coul			out of the
Compa	" "	D like		[14] - [14] [14] [14] [14] [14] [14] [14] [14]	estacks.
					tention to: Dana Coburn, Chief, .O. Box 867, Little Rock, AR 72203.
chinomichan			ail: CESWL-BSMa	an namatatatan mataban mes <u>a</u> na m	1 1 menter de la companya de la comp
	77	7 33	e: http://go.usa.		
Written co	mments must be p		77 - 70 - 71		itted by September 30, 2014.
Age	18 – 29	30 – 40	41 – 50	51-64	65 and older
(optional)	\bigcirc	\bigcirc	\bigcirc	\bigcirc	0



Please use this form to respond to the following three questions that will be asked in this workshop. You may also use this form to provide additional comments about how you would like to see the Bull Shoals Lake Master Plan revised or on the issues that should be studied before a decision is made on Master Plan revisions.

Your Na	vacv A	ct of '	1974.	5 U.S	s.C. § 552a	
Address			•			
E-mail:						
How would you	u like to see Bu	ıll Shoals Lak	e in 20 years?	The	tame As	
	The state of the s		reion d	The same state of the same sta	east important to you?_)ement Cleanli	<u>ne</u> s
Dawi	ng per	pp 40	out la	Le		
	if any, would the 1975 e buil-				e developm	ent
Additional com	ments on the	Master Plan F	Revision or abo	out issues th	at should be studied:	
				./		
A CONTRACTOR OF THE CONTRACTOR						
	Branch, Planning	and Environmen .) 324-5605, Em a		Rock District, P terPlan@usace	ttention to: Dana Coburn, Chief, .O. Box 867, Little Rock, AR 7220 e.army.mil	
Written co	mments must be				itted by September 30, 2014.	
Age (optional)	18 – 29	30 – 40	41 – 50	51 – 64	65 and older	



Please use this form to respond to the following three questions that will be asked in this workshop. You may also use this form to provide additional comments about how you would like to see the Bull Shoals Lake Master Plan revised or on the issues that should be studied before a decision is made on Master Plan revisions.

Your N Priv	acy A	ct of	1974,	5 U.S	S.C. § 552	2a
E-mail						
How would you from the	I like to see Bi	ull Shoals Lak	e in 20 years	? Abon	t the same. amiled commer	cisl
What about Bu	Cleanlin	is most impo	rtant to you?	What is the I	east important to you?	?
What changes,	if any, would	you like to se	e at the lake	?		
					at should be studied:_ opsed dwelopm duness feeling	aty The
Environmental 8	Fax: (501	and Environmen L) 324-5605, Ema Website	tal, USACE, Little ail: <u>CESWL-BSMa</u> e: http://go.usa.g	e Rock District, P. asterPlan@usace gov/5hGF	tention to: Dana Coburn, Cl O. Box 867, Little Rock, AR .army.mil itted by September 30, 201	72203.
Age (optional)	18-29	30 – 40	41 – 50	51 – 64	65 and older	



Priva	cy A	ct of	1974,	, 5 U.S	S.C. §	552a
Addre						
E-mail						
How would you like 15 NOW. AS ENVIRONMEN NC ENCROACE	e to see Bull NATURA 'FIRST- CHUMENT	Shoals Lake Ley MAI PEOPLE AT	e in 20 years? W tAINED SECOND V type	PRETTY AS POS UE LIC.	much AS SIBLE.	s , /
What about Bull Sh Most - the AREAS SHOW	NATUR	4/BEAL	ITY. THE	= FRAILS	AND H	IKING
What changes, if a	ny, would yo	u like to see	e at the lake? タルミン ロタ	THE DAY	M OVER/OC	L PARK
Additional commer IF TLE GOA NEED to GE feople Does	1 15 to	ENCOURG	IRE ADDIT	ADDITION	E - then	Effects 2
Environmental Brand	ch, Planning and Fax: (501) 3	Environment 24-5605, Ema Website:	al, USACE, Little il: <u>CESWL-BSMas</u> : http://go.usa.go	Rock District, P.C sterPlan@usace. ov/5hGF		k, AR 72203.
Age (optional)	18 – 29	30 – 40	41 – 50	51-64	65 and older	



Please use this form to respond to the following three questions that will be asked in this workshop. You may also use this form to provide additional comments about how you would like to see the Bull Shoals Lake Master Plan revised or on the issues that should be studied before a decision is made on Master Plan revisions.

Your Na Dr	ivacy A	\ct of	1974,	5 U.S	.C. § 552a
Address:			·		
4					
E-mail:					
How would you	u like to see Bı	ull Shoals Lak	ce in 20 vears	? Unch	ineed:
IK hea	official 1	and luc	nderfu	el the ux	all it is
It's a c	liamona	L in to	he rolla	h. Not	all diamonds
		polis	hed a	nd ma	de into a
penda	MX				
		2			
What about Bu	Ill Shoals Lake	is most impo	ortant to you?	What is the le	ast important to you?
Its pri	SINE , Y	Campas	DEAUTI	1 & the	wildbije
· · · · · · · · · · · · · · · · · · ·		State			V
		2		301030410300100	
A second	7		(A)		
What changes,	. if any, would	vou like to se	ee at the lake	· Nor	26
	,, ,			-	
7					
				# 1 To 1	
Additional com	ments on the	Master Plan I	Revision or al	oout issues tha	t should be studied:
					
	MANAGEM V VIII				
				***	Missing Control of the Control of th
				3 10 10 10	
Comments n	nay be submitted	via mail, email, t	fax or the projec	t website with atte	ention to: Dana Coburn, Chief,
Environmental			병에 열 이번 느낌을 하지 않았다. 비트리를 하고보였다.		D. Box 867, Little Rock, AR 72203.
	Fax: (501			asterPlan@usace.a	army.mil
			e: http://go.usa.		
Written co	mments must be	postmarked, e-r	mailed, faxed, or	otherwise submit	ted by September 30, 2014.
Age	18 – 29	30 – 40	41 – 50	51 – 64	65 and older
(optional)					



Feel free Pr	vacv	Act of	1974	1 5 U	.S.C. § 552) =
Your Na	vacy i	101 01	101	.,	.0.0.3002	
Addres						
E-mail:						
How would you past. —	u like to see Bo	ull Shoals Lak Le water u Erom	se in 20 years Line trol-fic Main S	clear than n	Water like in	<u> </u>
What about B	ull Shoals Lake	is most impo	ortant to you?	What is the I	east important to you? ago - NO MONE cr core bullsho - no LAKE OF OT	e
Table co	ok wat	erase	ptic sec	page		
fimit no	umber 0	FRU	balks -	engine	er core bull she	202/9
IMIT NO	mber o-	F Privar	e pool	COCKS	- NO LAKE DE COT	AR
Red mor	e GOAM	P Service	CE FOI R	Vark	s - Water Mook Up.	<u>S-</u> -
What changes	, if any, would	vou like to se	e at the lake	?		
More nk	ce swin	areas	like La	KEVIEW.	Beach - Very	
pice						
Additional con	nments on the	Master Plan I	Revision or al	oout issues th	at should be studied:	

	Branch, Planning	and Environmen 1) 324-5605, Em	2.5	Rock District, P esterPlan@usace	tention to: Dana Coburn, Chief, O. Box 867, Little Rock, AR 72203 army.mil	•
Written co	omments must be	postmarked, e-r	mailed, faxed, or	otherwise subm	itted by September 30, 2014.	
Age (optional)	18-29	30 – 40	41 – 50	51-64	65 and older	


921.

Bull Shoals Lake Master Plan Revision and Environmental Assessment



Please use this form to respond to the following three questions that will be asked in this workshop. You may also use this form to provide additional comments about how you would like to see the Bull Shoals Lake Master Plan revised or on the issues that should be studied before a decision is made on Master Plan revisions.

Your I Pri\ Addre	acy A	ct of	1974,	5 U.S	S.C. § 552a	
E-mai						
How would yo	u like to see Bu	ıll Shoals Lak	e in 20 years	? <u>as W</u>	is taly	
M. P. M. A. M.	- Investment				J	
		Y				_
What about Bu	ull Shoals Lake	is most impo	ortant to you?	What is the I	east important to you?	
						_
What changes	, if any, would	you like to se	e at the lake	Tool the	lalo, you are	
day as	nad jod!			141	0	=
Additional con	nments on the	Master Plan F	Revision or at	out issues th	at should be studied:	
NAME OF THE OWNER OWNER OF THE OWNER OWNE				,	1	
						_
N						
	Branch, Planning	and Environmen	tal, USACE, Little		tention to: Dana Coburn, Chief, O. Box 867, Little Rock, AR 72203.	
		Website	e: http://go.usa.	gov/5hGF		
Written co	omments must be	postmarked, e-n	nailed, faxed, or	otherwise subm	itted by September 30, 2014.	
Age (optional)	18 – 29	30 – 40	41-50	51-64	65 and older	



Ladies and gentlemen I come before you as a Patriot whose ONLY purpose is the restoration of the Constitution and the rule of law as provide for in that Constitution.

I have been a student my entire life of US history, government, Constitution, civic duty and human psychology and behavior. I know when and under whom the EPA was

could be farther from reality.

As you may know, there is currently discussion in Congress concerning the abolition of, or defunding of, not only the FDA, but also the ATF, BLM, DOE, etc., all for reneated transgressions against the People, and all of which DO NOTE. WILL be addressed and corrected one day, or this Republic will fall and be no more.

Agenda 21 was rolled out at the Earth Summit in Rio Dejanero in 1994 and the previously mentioned agencies, and many others, have been on the march ever since to push Agenda 21 programs. (Common Core being only the latest social engineering program currently being forced down everyone's throat). AND IT NEEDS TO BE STOPPED.

The thrust of the Agenda 21's US initiative is to relocate ALL rural people to 11 major population dense regions in the US by 2050. It's called the "America 2050 Plan". Under the 2050 Plan they intend to take over ALL land and water and including ALL elements of nutrition, sustenance and necessity. (THEY HAVE DECLARED THAT FOOD AND WATER WILL BE USED AS A WEAPON in this relocation program, "AMERICA 2050". The White River Blueway Project was certainly one of those attempts and should be adequately and seriously considered for its dangers to our National, State Republics and individual sovereignty. You see I know what the agenda is. Most people unfortunately do not. I would however be willing to help them learn of these dangers.

Card. He We now have 2 presidents and 2 secretaries of state that have, unconstitutionally declined. attempted to sign away our National, Republic and individual sovereignties under UN Agenda 21 treaties, the first being the UN treaty on Climate Change, which obama currently maintains that he will initiate WITHOUT Congress, and the other one is the UN Same R Fich SMALL ARMS TREATY. These treaties have provisions that will negate and destroy OUR CONSTITUTION AND BILL OF RIGHTS. Additionally, 3 presidents have signed so called free trade agreements, unconstitutionally, and other usurpations and unlawful travesties have taken place, like the NORTH AMERICAN UNION, which you see now being implemented by the open border. The Federal government and ALL of its agencies declare, decree and promulgate unlawful administrative codes, statutes and regulations ad-nauseum. Just remember Oct. 2013 when the "government shutdown" occurred. Only 16% of the government was shut down though, that would be the 16% that the People can actually take advantage of using. Our dear friends from the US park service were so kind and thoughtful of us that they installed paramilitary contractors, (policing powers not being provided for in their mission statements, franchises or charters), at the accesses to

traclifornal forum meeting. Spent 30 lishening to his concerns couraging him to go on the record with the reporter or file a comment

> (Asst. Dist Counsel CESUL-OC 8-27-2014

the Buffalo river, the same Buffalo River that many of us have been on for over 50 years, long before the Fed took it away from Fred Derst.

Or the arbitrary actions taken by the Corp around 2010 in which hard to see 'NO CAMPING" signs were placed in the wilderness camping areas on the lake. This was nothing more than an attempt to force campers into the revenue stream of the Parks and to generate revenue from fines of unwitting and unknowing citizens. WILDERNESS CAMPING IS A BIRTHRIGHT of not only Arkansans but every living, breathing, flesh and blood individual of the planet. And, those individuals care more about the land and take better care of, and exercise greater stewardship over.

Federal agencies ALWAYS forget that the government is owned by the People, who it logically follows, are the true owners and benefactors of this land. Government's ONLY purpose is to perpetuate itself and grow larger. (And it has become highly proficient at it). Government has no concern about the People's comforts or inclinations. History has shown that government and ALL of its agencies ALWAYS lie about its intended purposes, ALWAYS usurps more power, ALWAYS destroys more liberty and ALWAYS overreaches the purvues and parameters initially described. And, agency bureaucrats ALWAYS exercise their ASSUMED POWER over the People with arrogance and hubris. George Washington said it best when he stated, "government is like fire, at best, it is a tenuous servant and it is ALWAYS a horrible master".

So, knowing that due to your own personal agendas and the compartmentalization of ALL government agencies and further knowing that you WILL NOT and CAN NOT step outside of the talking points prescribed by the OVERLORDS you serve, which most assuredly IS NOT THE PEOPLE, I have but one question that is paramount and I desperately need it answered. Only those of you that have turned that corner CAN answer the question. How do you get a decent red blooded American to initiate, perpetuate and promulgate active agendas that serve ONLY to undermine the "life, liberty and pursuit of happiness" of your neighbors and countrymen, undermine the Constitution, and act to destroy the sovereignty of the Nation and the Republics. By what metric do you justify such acts of, in my opinion, TREASON AND SEDITION?

The Federal government is lawless and has been for a long, long time. So long in fact, that the lawlessness has crept into virtually ALL other underlying government structures and agencies. If we are truly a Nation of Laws we MUST return to the limited powers of government and resurrect this Republic by restoring the Constitution.

Thank you for your time!



Feel free to take ar	extra form and send	it back by Septer	mber 30, 2014, to	USACE at the addr	esses below.	
Your Na	vacy <i>F</i>	ACT OF	1974	F, 5 U	.S.C. § :	552a
Address						
E-mail:						
		, ,		_	C	
How would yo	ou like to see Bu		te in 20 years アセs en ナ		ground an	D
Doat la	unch Pa	ecilitie	5:	Carry	ground an	<i>[</i>
		, -	/ /	/	east important to y	
	reat lake	- 10 fis		M	s Whigh	ntors
	inimum -				come an ov	er.
populat	ed lake	(ie /	ake of	th T	10 6	Darks)
			,	J		
				1///	1.7	PII
	s, if any, would y					<u>e Vubl</u> ic Miss
out on	The yno		utiful	time n	F the Hea	
Campin	6	douts w	/ / ^	ed 50050	n could be	
Additional cor	બી ને તે વ્યવસાય nments on the M	g ୍ର ଅଧ୍ୟ Mini Master Plan <u>I</u>	Revision or al	7. oout issues th	at should be studie	d:
Wa are	proud	OF BU	ull Sho	ak Lak	e and the	
Fine 4	Jork tha	('orp	has di	on a scoff	?+.	
We liv	e on Tab	la Rock	Lake	and	Nava Been	
Pishing	0	ping o	n Bull	5 knots	Por 30 Wea	
Comments		, , , , , , , , , , , , , , , , , , , ,	ax or the project	t website with at	tention to: Dana Coburr	
Environmenta					O. Box 867, Little Rock,	AR 72203.
	Fax: (501)		e: http://go.usa.	aster Plan@usace	.army.mii	
Written	omments must he r				itted by September 30,	2014.
willell	omments must be p	Joseffalkeu, e-1	nanca, raxea, or	other wise subili	itted by September 30,	
Age	18 – 29	30 – 40	41-50	51 – 64	65 and older	
(optional)		\bigcirc				



Please use this form to respond to the following three questions that will be asked in this workshop. You may also use this form to provide additional comments about how you would like to see the Bull Shoals Lake Master Plan revised or on the issues that should be studied before a decision is made on Master Plan revisions.

Privacy Act of 1974, 5 U.S.C. § 552a	
Addres	
E-mail:	
How would you like to see Bull Shoals Lake in 20 years? Not like table ruk. Have Boat docks hanted to community Dois, less place a small boat docks. This happower arinetics more hiking trails	
What about Bull Shoals Lake is most important to you? What is the least important to you?	
keep Natural Jook. Development should be	
(0-101/1) 11 N 100 C C C C A A A A A A A A A A A A A A A	
Way offer with wast which of the party of	
the beauty of the lake - bike trails Nature an	1
would the Ogood to the kill	
What changes, if any, would you like to see at the lake? Your the Aumenous	e
trais trucki down on the shores.	
Additional comments on the Master Blan Bayisian or about issues that should be studied:	
Additional comments on the Master Plan Revision or about issues that should be studied:	
Save the lake- Just it to be	
the table rock	
Comments may be submitted via mail, email, fax or the project website with attention to: Dana Coburn, Chief,	
Environmental Branch, Planning and Environmental, USACE, Little Rock District, P.O. Box 867, Little Rock, AR 72203.	
Fax: (501) 324-5605, Email: CESWL-BSMasterPlan@usace.army.mil Website: http://go.usa.gov/5hGF	
Written comments must be postmarked, e-mailed, faxed, or otherwise submitted by September 30, 2014.	
Age 18 – 29 30 – 40 41 – 50 51 – 64 65 and older (optional)	



Please use this form to respond to the following three questions that will be asked in this workshop. You may also use this form to provide additional comments about how you would like to see the Bull Shoals Lake Master Plan revised or on the issues that should be studied before a decision is made on Master Plan revisions.

reer free to take an extra form and send it back by september 30, 2014, to OSACE at the dadresses below.
Privacy Act of 1974, 5 U.S.C. § 552a
E-mail:
How would you like to see Bull Shoals Lake in 20 years? Like it is would be OK with ME. I don't distille limited development, I do test it should be accessable to all not just priveleded few.
What about Bull Shoals Lake is most important to you? What is the least important to you?
What changes, if any, would you like to see at the lake? I think utilizing existing dock zoned areas and accessibility to the lake by land owners is important. Make the PROCESS Easier.
Additional comments on the Master Plan Revision or about issues that should be studied:
Don't Know yet? I see No proposed changes
Comments may be submitted via mail, email, fax or the project website with attention to: Dana Coburn, Chief, Environmental Branch, Planning and Environmental, USACE, Little Rock District, P.O. Box 867, Little Rock, AR 72203. Fax: (501) 324-5605, Email: CESWL-BSMasterPlan@usace.army.mil Website: http://go.usa.gov/5hGF
Written comments must be postmarked, e-mailed, faxed, or otherwise submitted by September 30, 2014.
Age 18 – 29 30 – 40 41 – 50 51 – 64 65 and older (optional)



Please use this form to respond to the following three questions that will be asked in this workshop. You may also use this form to provide additional comments about how you would like to see the Bull Shoals Lake Master Plan revised or on the issues that should be studied before a decision is made on Master Plan revisions.

Privacy Act of 1974, 5 U.S.C. § 552a
E-mail:
How would you like to see Bull Shoals Lake in 20 years? I'm tea Boat Docks, I'm tea Houses Around the shores, Don't let Bull Shoals Find up & like Table Rock lake, we need to have Bull Shoals to Stay a get away place with out the city Feel.
What about Bull Shoals Lake is most important to you? What is the least important to you?
least: I don't have a least
What changes, if any, would you like to see at the lake? More fish Releace
Additional comments on the Master Plan Revision or about issues that should be studied:
I don't think a commercial lake like Table Rock lake would be a good thing for Bull Shoals lake,
Comments may be submitted via mail, email, fax or the project website with attention to: Dana Coburn, Chief,
Environmental Branch, Planning and Environmental, USACE, Little Rock District, P.O. Box 867, Little Rock, AR 72203. Fax: (501) 324-5605, Email: CESWL-BSMasterPlan@usace.army.mil
Website: http://go.usa.gov/5hGF
Written comments must be postmarked, e-mailed, faxed, or otherwise submitted by September 30, 2014.
Age 18-29 30-40 41-50 51-64 65 and older (optional)



Please use this form to respond to the following three questions that will be asked in this workshop. You may also use this form to provide additional comments about how you would like to see the Bull Shoals Lake Master Plan revised or on the issues that should be studied before a decision is made on Master Plan revisions.

Privacy Act of 1974, 5 U.S.C. § 552a	A
E-mail:	
How would you like to see Bull Shoals Lake in 20, years? Main good	
water footing, une 10,000 The part system (po	
how dround the lake and put a for restriction	
on posts og the Course whether Yisling engichering.	
	-
What about Bull Shoals Lake is most important to you? What is the least important to you?	
Firshing coudily, swingering, and DEKATO ava Cruy	
insoffeet.	
What changes, if any, would you like to see at the lake? We good Like to see	;
or AP restriction on the like you have woods the	
campi, abound the late, WE would Is Un to SBR it	
con (Wuzip Lat wayou Enlargued as is possible.	
Additional comments on the Master Plan Revision or about issues that should be studied:	
Would Lilly to Sin con Douls open logur in	
Tall it possible.	
You are soin a good job;	
() () Thrault You	
Comments may be submitted via mail, email, fax or the project website with attention to: Dana Coburn, Chief, Environmental Branch, Planning and Environmental, USACE, Little Rock District, P.O. Box 867, Little Rock, AR 72203 Fax: (501) 324-5605, Email: CESWL-BSMasterPlan@usace.army.mil	3.
Website: http://go.usa.gov/5hGF	
Written comments must be postmarked, e-mailed, faxed, or otherwise submitted by September 30, 2014.	
Age 18 – 29 30 – 40 41 – 50 51 – 64 65 and older (optional)	



Please use this form to respond to the following three questions that will be asked in this workshop. You may also use this form to provide additional comments about how you would like to see the Bull Shoals Lake Master Plan revised or on the issues that should be studied before a decision is made on Master Plan revisions.



Please use this form to respond to the following three questions that will be asked in this workshop. You may also use this form to provide additional comments about how you would like to see the Bull Shoals Lake Master Plan revised or on the issues that should be studied before a decision is made on Master Plan revisions.

Your Na Pri	vacy A	ct of	1974,	5 U.S	S.C. § 552a
Address					
E-mail:				,	
How would yo	u like to see Bu	II Shoals Lak	e in 20 years?	·	
I hope	the fak	d Can	he Kee	pt cho	an and
Preser	-ved +	OC 947	11/10	onerat	inus.
What about Bu	ull Shoals Lake	is most impo	rtant to you?	What is the le	east important to you?
+15hin	g and	SWIM	MING		
	7				
				- P	10111 +
What changes	, if any, would	you like to se	e at the lake?	I Mouse	ld like to see
		0/ +15hi	ng tran	Ful To	and in Forsyth
area.	HSD WIDW			7210	nave a beach
arau to	// /	in this		<u> </u>	
Additional con	nments on the l	Master Plan F	Revision or ab	out issues tha	t should be studied:
					
	,	, ,			ention to: Dana Coburn, Chief, D. Box 867, Little Rock, AR 72203.
Environmental				sterPlan@usace.	
	(501		: http://go.usa.g		- Company Control Control
Mitton	ammonte must be			-	tted by September 30, 2014.
whiten co	omments must be p	Jostiliai Keu, e-fi	naneu, raxeu, or	otilei wise subilli	tted by September 30, 2014.
Age	18 – 29	30 – 40	41 – 50	51 – 64	65 and older
(optional)		55 40			(Z)
		\bigcirc			\checkmark



Please use this form to respond to the following three questions that will be asked in this workshop. You may also use this form to provide additional comments about how you would like to see the Bull Shoals Lake Master Plan revised or on the issues that should be studied before a decision is made on Master Plan revisions.

Your Nat Priv	acy A	ct of	1974,	5 U.S.	.C. § 552a
E-mail:	·				
How would you li quality. (recreation	ike to see Bu	ll Shoals Lak	e in 20 years?	Maintai es. Imp	n / Improve Wafer rove camping / Fimily
					east important to you?
	***************************************	411			
SO AMP S family rec Marinas	reation. Can be	Reep G. Better Operat	Control Control ed year	of lake round,	
		ers to 1		Both	an work together
Environmental Bra	anch, Planning a Fax: (501	nd Environmen) 324-5605, Ema Website	tal, USACE, Little ail: <u>CESWL-BSMas</u> e: http://go.usa.go	Rock District, P.C sterPlan@usace.a ov/5hGF	ention to: Dana Coburn, Chief, D. Box 867, Little Rock, AR 72203. army.mil tted by September 30, 2014.
Age (optional)	18 – 29	30 – 40	41 – 50	51 – 64	65 and older



Please use this form to respond to the following three questions that will be asked in this workshop. You may also use this form to provide additional comments about how you would like to see the Bull Shoals Lake Master Plan revised or on the issues that should be studied before a decision is made on Master Plan revisions.

Your Na Pri	vacy A	act of	1974,	5 U.S	S.C. § 5	52a
Address						
E-mail:						
How would yo	u like to see Bu	ıll Shoals Lak	e in 20 years	? Clear	rasit is	Λοω.
What about Bu	ıli Shoals Lake	is most impo	rtant to you?	What is the le	east important to	you?
Water,	Dark,					
						*
			 			
What changes	if any would	vou like to se	o at the lake	50 0m	Samulas	a +
Campsit	Mast	All Deu	ver Cam	ners Rec	o Service of Wire 50 Am Samp and os Almost D	<u>α. </u>
Dut The	Courtesu	DOCK TO	The Side	of The	Samo and	Keen
it pulled	inande	ut The 4	Pater Leve	1. Change	S ALMOST D	ailu.
					at should be studi	
Thore n	mients on the	BP 1 (POUR ASP	12 Dock	at Biver	- Run
andred a sunt and a description of the sunt and the sunt				5		<u></u>
	Branch, Planning a	and Environmen	tal, USACE, Little		tention to: Dana Cobu O. Box 867, Little Rock	
	rax. (501				.army.mii	
Written co	omments must be		e: http://go.usa.g nailed, faxed, or		tted by September 30	, 2014.
Age (optional)	18 – 29	30 – 40	41 – 50	51 – 64	65 and older	
-						



Please use this form to respond to the following three questions that will be asked in this workshop. You may also use this form to provide additional comments about how you would like to see the Bull Shoals Lake Master Plan revised or on the issues that should be studied before a decision is made on Master Plan revisions.

Your N: Pri	vacy A	ct of 1	1974.	5 U.S	.C. § 55	52a
Addres	w would you like to see Bull Shoals Lake in 20 years? I wouldn't hange and thing, we you do a fantastic job. Thank, ou! I do wish the lake lake beaters would slow down and enjoy it. Too fast. at about Bull Shoals Lake is most important to you? What is the least important to you? I t's ramote been beauty. at changes, if any, would you like to see at the lake? I wouldn't hike you raise the level a faw more fact. ditional comments on the Master Plan Revision or about issues that should be studied: Thank you so much for the chance to					
E-mail:						
How would vo	u lika ta saa B	ull Shools Lak	o in 20 voors	, T	would 't	
1		1 . 1				ic job.
1		. 0	I do		the 19	kp"
b	oaters '			own 90	id enjoy	it,
		700	8 9 2 1 7			
				What is the l	east important t	o you?
I+'s	ramote	beres	beauty.			
What changes	if any, would	vou like to se	e at the lake	? T	wouldn't	Like
you ro	1830 th	e leve	1 a 4	ow more	o feet,	
					2001 NO. 100 N	
Additional con	umanta an tha	Master Dlan F	Povision or al	ant issues th	at should be stu	
talk	and (om mant	, Co.	od/4ck	in the	future.
				, , , , , , , , , , , , , , , , , , ,		
	Balanca - and material and the second				tention to: Dana Col O. Box 867, Little Ro	
LIIVIIOIIIIEIItai		1) 324-5605, Em a				CK, AN 72203.
		Website	: http://go.usa.	gov/5hGF		
Written co	omments must be	postmarked, e-n	nailed, faxed, or	otherwise subm	itted by September 3	30, 2014.
Age	18 – 29	30 – 40	41 – 50	51 – 64	65 and older	*
(optional)						



Please use this form to respond to the following three questions that will be asked in this workshop. You may also use this form to provide additional comments about how you would like to see the Bull Shoals Lake Master Plan revised or on the issues that should be studied before a decision is made on Master Plan revisions.

Feel free to tak	ke an extra form and send	d it back by Septe	mber 30, 2014, to	USACE at the add	resses below.
	P	rivacy A	ct of 1974	I. 5 U.S.0	C. § 552a(b)
	Privacy Act of 1974, 5 U.S.C. § 2a(b)		_	<i>'</i>	
			<u> </u>		
			- 1		
E	Privacy A	ct of 19	74 5 U	SC 8	552a(h)
	T TIVACY / C		7-1, 0-0.	0.0.3	302a(b)
	you like to see Bu	ıll Shoals Lak	e in 20 years	?	
	The second state of the se				
	e il degener				
What abou	t Bull Shoals Lake	is most impo	rtant to you?	What is the	least important to you?
Dur Co	palition's m	issian is	to one	we rede.	quete lay-tern
W6-ter	supply for	5.w.M.	cowi. W	e have	not looked with
any de	tail' det 1301	11 shoels	· Lake	SEW6	ter supply lake,
P 11 126	are gener	ally inte	rested in	it KS K	potential totive
water	supplyo It	it were	to 20	dentobr	dasa sovered
BAPLIC 9	rinking wa	HAR SU	py, an	intoll	, or more thand
	ges, if any, would			on i	ntale, would be
requir.	ed. Ow Co	aliti a	respec	ttolly or	equests that
Consid	exation,	1 ming	the Mr	2+6/151	al process be
Siven	40 108212	Ce 1/04	alle sic	shets - a	-d that potentia
Additional	comments on the	Master Plan I	Revision or ab	out issues th	at should be studied:
Sicht	s be desig	nated	in sud	L ~ w	as that their
300	tent of	to deli	12 Ju	nking	water to
Ew m?	mg s.w.	Missow	COMM	~ ties	be preserved.
	mta manu ha auchmaittad i	de medit emell d		ahaitaith a	theuties to Dana Column Chief
			7 0		ttention to: Dana Coburn, Chief, .O. Box 867, Little Rock, AR 72203.
Liivii Oiliile			ail: CESWL-BSMa		
	(1) (1) (1) (1) (1) (1) (1) (1) (1) (1)		e: http://go.usa.g		<u>*</u> * * * *
Writte	en comments must be				nitted by September 30, 2014.
		, , , , , , , , , , , , , , , , , , , ,	,,		, , , , , , , , , , , , , , , , , , , ,
Age	18 – 29	30 – 40	41 – 50	51-64	65 and older

(optional)



Please use this form to respond to the following three questions that will be asked in this workshop. You may also use this form to provide additional comments about how you would like to see the Bull Shoals Lake Master Plan revised or on the issues that should be studied before a decision is made on Master Plan revisions.

Privacy Act of 1974, 5 U.S.C. § 552a	
E-mail:	
How would you like to see Bull Shoals Lake in 20 years? Water Kept clean, lots of fish nice marinass with both room facility and gas pumps. & parks.	i'es
What about Bull Charle Labe is most investigated to usua What is the least investigated to usua	
What about Bull Shoals Lake is most important to you? What is the least important to you?	
Least important -?	
What changes, if any, would you like to see at the lake? Better facilities	
Additional comments on the Master Plan Revision or about issues that should be studied:	
At Cedar Creek - AB Fines boat dock we do not have	
any bathroom facilities. Families swim and use	
their boat docks with out any both rooms. 50	
where do they relieve theirselnes? - You Know!	
Comments may be submitted via mail, email, fax or the project website with attention to: Dana Coburn, Chief, Environmental Branch, Planning and Environmental, USACE, Little Rock District, P.O. Box 867, Little Rock, AR 7220 Fax: (501) 324-5605, Email: CESWL-BSMasterPlan@usace.army.mil)3.
Website: http://go.usa.gov/5hGF	
Written comments must be postmarked, e-mailed, faxed, or otherwise submitted by September 30, 2014.	
Age 18-29 30-40 41-50 51-64 65 and older (optional)	



Please use this form to respond to the following three questions that will be asked in this workshop. You may also use this form to provide additional comments about how you would like to see the Bull Shoals Lake Master Plan revised or on the issues that should be studied before a decision is made on Master Plan revisions.

a
OUI.
ef,
of, 203.



Please use this form to respond to the following three questions that will be asked in this workshop. You may also use this form to provide additional comments about how you would like to see the Bull Shoals Lake Master Plan revised or on the issues that should be studied before a decision is made on Master Plan revisions.

Privacy Act of 1974, 5 U.S.C. § 552a
E-mail:
How would you like to see Bull Shoals Lake in 20 years? Mostly the same as it is. I might like there to be a few more primative ramping locations, but nothing major.
What about Bull Shoals Lake is most important to you? What is the least important to you? Keeping it a quiet and to tranquil lake. Spending alot to make a huge increase in commercial properties.
What changes, if any, would you like to see at the lake? Leave it like it is.
Additional comments on the Master Plan Revision or about issues that should be studied:
Comments may be submitted via mail, email, fax or the project website with attention to: Dana Coburn, Chief, Environmental Branch, Planning and Environmental, USACE, Little Rock District, P.O. Box 867, Little Rock, AR 72203. Fax: (501) 324-5605, Email: CESWL-BSMasterPlan@usace.army.mil Website: http://go.usa.gov/5hGF Written comments must be postmarked, e-mailed, faxed, or otherwise submitted by September 30, 2014.
Age 18 – 29 30 – 40 41 – 50 51 – 64 65 and older (optional)



Please use this form to respond to the following three questions that will be asked in this workshop. You may also use this form to provide additional comments about how you would like to see the Bull Shoals Lake Master Plan revised or on the issues that should be studied before a decision is made on Master Plan revisions.

Your N Pri\ Addres	/acy A	ct of 1	1974,	5 U.S	.C. § 552a	
E-mail:						
How would you	u like to see Bu	' ull Shoals Lak	e in 20 years	· SAN	ne asit is.	
						_
		· · · · · · · · · · · · · · · · · · ·				
		A			east important to you?	
						- 1
What changes,	if any, would	you like to se	e at the lake	We li	ould Like To R. DOCK.	
					em NATURE.	
Additional com	ments on the	Master Plan I	Revision or al	out issues th	at should be studied:	
)		
Formation and the second secon						
Environmental	Branch, Planning Fax: (502	and Environmen 1) 324-5605, Ema Website	tal, USACE, Little ail: CESWL-BSMa e: http://go.usa.	e Rock District, P asterPlan@usace gov/5hGF		
Written co	mments must be	postmarked, e-r	nailed, faxed, or	otherwise subm	itted by September 30, 2014.	
Age (optional)	18-29	30 – 40	41-50	51-64	65 and older	



Please use this form to respond to the following three questions that will be asked in this workshop. You may also use this form to provide additional comments about how you would like to see the Bull Shoals Lake Master Plan revised or on the issues that should be studied before a decision is made on Master Plan revisions.

Your Na	ivacy <i>A</i>	CT OT	1974,	5 U.S	.U. § 552a	
Address			•			
						W7
E-mail:						at
How would yo	ou like to see Bu	II Shoals Lak	e in 20 years?			
Open 1	o the pul	lie and	l water	, qual	ty a privity.	
	Q				0 / 0	
What about B	ull Shoals Lake	is most impo	rtant to you?	What is the I	east important to you? _	
-12	0.0				10 01	
Being		The state of the s	and i		the lake for	-
- whose	0,		and I			
Be all	e to mow	the gro	ess at	the end	of MM ludway	
/	rbyville, Mi				0 0	
What changes	s, if any, would y	ou like to se	e at the lake?			
		A1 1242				
Additional cor	nments on the I	laster Plan I	Revision or ab	out issues th	at should be studied:	
Ro	14150 +	allo =	10. On		te arous to	
Jre .	taken ca	re D	ly cites	en T	o reduce	
Snak	es, rodent	, Aire	The etc).			
Comments					tention to: Dana Coburn, Chief	
					O. Box 867, Little Rock, AR 722	53
	Fax: (501	5	ail: <u>CESWL-BSMa</u>		.army.mil	
14/ 1			: http://go.usa.g			•
written c	omments must be p	oostmarked, e-r	nailed, taxed, or	otnerwise subm	itted by September 30, 2014.	
Age	18 – 29	30 – 40	41 – 50	51 – 64	65 and older	
(optional)	\bigcirc	\bigcirc		\bigcirc	\bigcirc	



Your N Addres E-mail:	acy A	ct of	1974	, 5 U.	S.C. § 55	28
How would you like	· · · · /	a mare	new ho	atramps	free and clear or recreations a of Taney	n!
Keep the	Ag lea	se at	the end o	of Missio	ast important to you?_ n Lane as is want any publ	lic
What changes, if a	ny, would y	ou like to se	ee at the lake?	None!		
				out issues that	t should be studied: <u><i>Nc</i></u> ss; b/e !!	<u>)</u>
Environmental Bran	ch, Planning ar Fax: (501)	nd Environmen 324-5605, Em Website	tal, USACE, Little ail: <u>CESWL-BSMa</u> e: http://go.usa.g	Rock District, P.O sterPlan@usace.a ov/5hGF	ention to: Dana Coburn, Chief, . Box 867, Little Rock, AR 7220 rmy.mil ted by September 30, 2014.	
Age (optional)	18 – 29	30 – 40	41-50	51 – 64	65 and older	



Please use this form to respond to the following three questions that will be asked in this workshop. You may also use this form to provide additional comments about how you would like to see the Bull Shoals Lake Master Plan revised or on the issues that should be studied before a decision is made on Master Plan revisions.

Your Na	ivacv <i>f</i>	Act ot	1974	. 5 U.	S.C. § 552a
Address		.010.		, • • •	0.0.3 0020
					u.
E-mail:					
1 1 1 1 1 1 1 1 1 1 1 1 1 1 1 1 1 1 1				D half.	in all in the things
	ou like to see Bu wded and				much as it is today
7007 0700	outed -card	shango a c	and time	J. J.	
	managemeni	t of walk	A A	Sureli	we don't have to
put up	with of	loods	the Co	rps ha	s allowed in the
What about P	4=78 gra	is most imme		What is the	location catanta a van2
1 10	peace +		rtant to you?	wnat is the	least important to you?
What change	s, if any, would	you like to se	e at the lake?	when a	reas are opened,
	nage them	1			earlage piles
CAUS, 1	to marker	Imon!	tor the	activitie	hecause no one
Additional so	mments on the	Master Plan I		Marketin and the second	nat should be studied:
10	ou open		t ener	out issues ti waa	bublic, use
00		~	-, -,	,00	
Then	menage +	hem. De	ont just	turna	blind eye to the
blight	that fall	ows u	ncarina	Users.	The areas to be managed
Comments	, , , ,				ttention to: Dana Coburn, Chief,
Environmenta			tal, USACE, Little ail: <u>CESWL-BSMa</u>		O. Box 867, Little Rock, AR 72203.
	Fax: (501		: http://go.usa.g		e.army.mii
Written o	comments must be a		,	18 212 Lov	nitted by September 30, 2014.
	¥				,
Age	18 – 29	30 – 40	41 – 50	51 – 64	65 and older
(optional)	\bigcirc	\bigcirc	\bigcirc	\bigcirc	\bowtie



Feel free to take an extra form and send it back by September 30, 2014, to USACE at the addresses below.	
Your Na Privacy Act of 1974, 5 U.S.C. § 5	52a
Address	
E-mail:	ut.
How would you like to see Bull Shoals Lake in 20 years? AS PRISTINES (LEAN AS TODAY- ON GOING CONTROLS TO EN CROCHMENT ON LAND ALT WATERS EDGE 15 FRULY A "DIAMOND IN THEROUGH" AND S BE IZELT THAT WAY.	AND LIMIT E. THIS HOULD
What about Bull Shoals Lake is most important to you? What is the least important to	vou?
CLEAN, CLEAR WATER OVALITY. ALLOW L	AND
DUNGIS A REASONABLE CELANING TOR a PA	11/2/
JOCK IN 11 COURS NOT ON 11/9/10 C/19/0	NAC
What changes, if any, would you like to see at the lake? MOUS CAMPI.	154
PAMILY USE PAC. CITICS	
Additional comments on the Master Plan Revision or about issues that should be stud	ied:
THE POPULATION GROWTH IN THE US IS FOR	POING
MARK OHMOWER DUTPOPA FACILITIES WILL	1 BF
REQUIRED THUSE NEED TO BE INCRED.	SED AND
MONITORED.	
Comments may be submitted via mail, email, fax or the project website with attention to: Dana Cobu Environmental Branch, Planning and Environmental, USACE, Little Rock District, P.O. Box 867, Little Rock	
Fax: (501) 324-5605, Email: CESWL-BSMasterPlan@usace.army.mil	K, AN 72203.
Website: http://go.usa.gov/5hGF	
Written comments must be postmarked, e-mailed, faxed, or otherwise submitted by September 30	0, 2014.
Age 18 – 29 30 – 40 41 – 50 51 – 64 65 and older	
(optional)	



Please use this form to respond to the following three questions that will be asked in this workshop. You may also use this form to provide additional comments about how you would like to see the Bull Shoals Lake Master Plan revised or on the issues that should be studied before a decision is made on Master Plan revisions.

Your Na Pri	vacy A	ct of '	1974,	5 U.S	.C. § 552a	
E-mail:						
problems	u like to see Bu The bigges when we ever spok	t problem		ever Tra	d uns perfect d uns personalit ny thing. Any on- bad altitudes.	the y
Zebrar	nussels	need L	90			_
	t as pristi				east important to you?	le
	<u> </u>					
	-3-70-100000130		100	100		
	e managed				Id like for the us the two years	##
Additional com I'm Aot to a bunce what ever Master f		ere wha	Revision or all	out issues the series of all of the series of all of the series of the s	at should be studied: about. I've liste I have heard is to to do with this ext year when yo	ned hat
					tention to: Dana Coburn, Chief,	
Environmental				sterPlan@usace	O. Box 867, Little Rock, AR 7220 .army.mil	13.
			: http://go.usa.g	155		
Written co	mments must be	postmarked, e-n	nailed, faxed, or	otherwise subm	itted by September 30, 2014.	
Age (optional)	18-29	30 – 40	41-50	51 – 64	65 and older	,



Feel free t	vacy	Act of	f 1974	1 5 1	J.S.C. § 552a
Your Na	vacy i	101 0	101-	r, O C	3.0.0. 3 002a
Address					
COLOR OF STREET, AND AND SERVICE					
E-mail:					
		44.E. K		ag.	,
How would yo	u like to see Bu	ıll Shoals Lak	ce in 20 years?	-CLEA	AN ShOVE LINES
	suddition		dor tre		mits, it would
	TREES	/	Able to		ACED IN the
IAKE	COTEA N		7.19 Charles (Charles and Arthur 1977)	1 / 1	(itional boat
Slips	ESPECIA	Ally ho	vse boos	1 skip	5.
What about B	ull Shoals Lake	is most impo	ortant to you?	What is the	least important to you?
- Most	import	art is	that it	is K	Spt Clisan And
SOFE	" - LEDS	t imp	ort ANT	BrE	the trout. WE
a M'w	MONIA	ou" W	BS EVER	- the	icht OF.
	707- 11.		DE LUKE	77700	7
1		1 - 1 - 1 - 1 - 1 - 1 - 1 - 1 - 1 - 1 -			AMMAN AMMAN
What changes	, if any, would	you like to se	ee at the lake?	IMP	rove but do
Not	INCIE	ASE C	oublic A	CCESSO	MANY OF the
- love	ChES AN	/ ///	11 1 -	1~ 100	or repair. Some
DOAF	OCOCKS S		HINE DE	PEPAIR	EN OF CONNEMEN.
, ,	nments on the		/ /		hat should be studied:
14/4	+ bx 1 R	N GrEN	t ShupE	WE BIE	
MAST	LEV PLAN	it 100	Ks to 12	E work	, , , , , , , , , , , , , , , , , , , ,
•	rove MEN	to in	the pres		public ACCESS bon
_ doc	ks And	Shore 1	ins cla	arlines	S. Thanks!
					attention to: Dana Coburn, Chief,
Environmental			ail: CESWL-BSMa		P.O. Box 867, Little Rock, AR 72203.
		S) S	e: http://go.usa.g		
Written co	omments must be i				nitted by September 30, 2014.
who connect year red 7 1.49 th		e concerna de a de alementa a de la cida de			4 10 10 10 10 10 10 10 10 10 10 10 10 10
Age	18 – 29	30-40	41 - 50	51 – 64	65 and older
(optional)	\bigcirc	\bigcirc	1	\bigcirc	\bigcirc
Age (optional)	18 – 29	30-40	41 - 50	51-64	65 and older



Feel free t Dri	vacy A	ct of	1974	5115	S.C. § 552a
Your Na	vacy /		101 - 1,	0.0.0	.o. 3 002a
Addres					
E-mail:					
How would yo	u like to see Bu	ıll Shoals Lak	e in 20 years	? Kee	NO BLUE
water	- 444	From	oav	WATER	700 15000
		*			
			AGE AGE		
What about B	uli Shoals Lake	is most impo	rtant to you?	What is the	least important to you?
1. Keep	IT clean	45 pos	sible	12 2 1 T 1 2 1	a way,
2 /01/0	tog 4 14	chey - CH	CAMPILLE	10 = 9 m of G	unet Spots
), Love	190	siring	Caripin		ara of the
		(M)			
(2) (2) (3) (4) (4) (4) (4) (4) (4) (4) (4) (4) (4				- 0	the enn
What changes	s, if any, would	you like to se	e at the lake	? Open	the corp
- Love p	January	NUZI	y		
		- N	10-0		
Additional cor	nments on the	Master Plan I	Revision or a	oout issues th	at should be studied:
		100			
		10.380			
Comments	may be submitted	via mail, email, f	fax or the projec	t website with a	ttention to: Dana Coburn, Chief,
Environmenta				e Rock District, P asterPlan@usace	O. Box 867, Little Rock, AR 72203.
	Fax: (50.	5 5	e: http://go.usa.		e.army.mn
Written c	omments must be			MODELLINY-DOFENS	nitted by September 30, 2014.
Age	18 – 29	30 – 40	41 – 50	51 – 64	65 and older
(optional)					\otimes



Please use this form to respond to the following three questions that will be asked in this workshop. You may also use this form to provide additional comments about how you would like to see the Bull Shoals Lake Master Plan revised or on the issues that should be studied before a decision is made on Master Plan revisions.

Your Na Address	ivacy A	ct of	1974,	5 U.S	S.C. § 552a
E-mail:	,				
How would yo	ou like to see Bul	Shoals Lake	e in 20 years?	Kept tatel	Just as it is-
Bull Sho	Mestic or	of the	ever bel	s wemo	ast important to you? oved to this area, policial gain to er water than
and Sectors	s, if any, would y the Carp C Cumpanun Ling the C	eamp (or ds Can be	rounds tu	inded wit	amping Space h Alhkansas tax Mona the area and for
	mments on the N	aster Plan R	Revision or all	out issues that That	nt should be studied: N Volves Ar Kansas
Comments Environmenta	al Branch, Planning a	nd Environmen	tal, USACE, Little	t website with att Rock District, P.G asterPlan@usace.	ention to: Dana Coburn, Chief, D. Box 867, Little Rock, AR 72203. army.mil
Written	comments must be p		e: http://go.usa. nailed, faxed, or		tted by September 30, 2014.
Age (optional)	18 – 29	30 – 40	41 – 50	51-64	65 and older



Feel free Pri	vacy A	ct of '	1974,	5 U.S	S.C. § 552a
Your N	,		,		
Addres					
E-mail:	95				
How would you	u like to see Bu	II Shoals Lak	e in 20 years?	Left	to Nature very few
What about Bu	ıll Shoals Lake	is most impo	rtant to you?	What is the le	east important to you? _A
TAIGE TAKE	401 /EC/E	41100, 1.	MING AR	/ RULLING	
	and the same of th	and a province of the second s	area manifest challe from the land of the	San New Transmission and Security and American	
- Maria - AMA					
What changes	, if any, would	you like to se	e at the lake?	Allow Pr	ivate docks in remote
Hreas - E	NIROMENT	Al Sens	SitiVo B	ICAS_	
			-		
Additional con	nments on the	Macter Plan F	Revision or ab	out issues th	at should be studied:
Keep it			(CVISION OF UB		
				Mark I	
				-	
Comments r	may be submitted	via mail, email, f	fax or the project	website with at	tention to: Dana Coburn, Chief,
Environmental	Branch, Planning	and Environmen	tal, USACE, Little	Rock District, P.	O. Box 867, Little Rock, AR 72203.
	Fax: (501		ail: <u>CESWL-BSMa</u> e: http://go.usa.g		e.atmy.tmi
Written co	omments must be				itted by September 30, 2014.
Age	18 – 29	30 – 40	41 – 50	51 – 64	65 and older
Age (optional)	()	35 40		\otimes	



Please use this form to respond to the following three questions that will be asked in this workshop. You may also use this form to provide additional comments about how you would like to see the Bull Shoals Lake Master Plan revised or on the issues that should be studied before a decision is made on Master Plan revisions.

Addres	vacy A	ici oi	1314,	5 0.3	5.C. 8 552a
E-mail:					
How would you	u like to see Bu	ull Shoals La	ke in 20 years Kら おと	? NO Abhe	New LOCK PER to UPDATE SA
					east important to you?
			200		
Additional com	nments on the	Master Plan	Revision or al		at should be studied:
NAME OF THE OWNER OWNER OF THE OWNER OWNE	- 	V-00	987		
	Branch, Planning a	and Environmer) 324-5605, Em	ntal, USACE, Little	Rock District, P. esterPlan@usace	tention to: Dana Coburn, Chief, O. Box 867, Little Rock, AR 72203. .army.mil
Written co	mments must be			S 1277	itted by September 30, 2014.
Age (optional)	18-29	30 – 40	41-50	51-64	65 and older



Please use this form to respond to the following three questions that will be asked in this workshop. You may also use this form to provide additional comments about how you would like to see the Bull Shoals Lake Master Plan revised or on the issues that should be studied before a decision is made on Master Plan revisions.

Privacy Act of 1974, 5 U.S.C. § 552a
E-mail:
How would you like to see Bull Shoals Lake in 20 years? As BEAUTIFILL AS IT is today !!! We have been on other lake with frash floating and mucky water, and I would hate to see our beautiful lake in that condition. Pleas fightfor this beautiful lake!
What about Bull Shoals Lake is most important to you? The hearty + cleanliness of the lake is most important! Least important is now resort areas. We need to support and encourage the resorts we have.
What changes, if any, would you like to see at the lake? I would like the resort owners to have the ability to promote their resorts with 3ki courses and flahing tour ham ents.
Additional comments on the Master Plan Revision or about issues that should be studied: I can't say it enough. We have a wonderful lake and I want to share it with my children, my grandchildre and all who come after us.
Comments may be submitted via mail, email, fax or the project website with attention to: Dana Coburn, Chief, Environmental Branch, Planning and Environmental, USACE, Little Rock District, P.O. Box 867, Little Rock, AR 72203. Fax: (501) 324-5605, Email: CESWL-BSMasterPlan@usace.army.mil Website: http://go.usa.gov/5hGF Written comments must be postmarked, e-mailed, faxed, or otherwise submitted by September 30, 2014.
Age 18-29 30-40 41-50 51-64 65 and older (optional)



Please use this form to respond to the following three questions that will be asked in this workshop. You may also use this form to provide additional comments about how you would like to see the Bull Shoals Lake Master Plan revised or on the issues that should be studied before a decision is made on Master Plan revisions.

Address	acy A	CT OF	1974,	5 U.S	.C. § 552a
E-mail:					
How would you lik	e to see Bu	II Shoals Lak	te in 20 years	?	
And Also	11KE 40	Contin	49 40	A of allo	owner W New Pleasts.
What about Bull S	noals Lake i	s most impo	rtant to you?	What is the le	east important to you?
			0		
			58500 - 0:		
What changes, if a	ny, would y	ou like to se	e at the lake?	?	
7.				Ti	
Additional comme	nts on the N	laster Plan F	Revision or ab	out issues tha	at should be studied:
	•				
	/A				
5.5	ch, Planning a	nd Environmen 324-5605, Em a	tal, USACE, Little ail: <u>CESWL-BSMa</u>	Rock District, P.o. sterPlan@usace	cention to: Dana Coburn, Chief, O. Box 867, Little Rock, AR 72203. army.mil
Written comme	ents must be p		e: http://go.usa.g nailed, faxed, or	- 65	tted by September 30, 2014.
Age (optional)	18-29	30 – 40	41-50	51-64	65 and older



Please use this form to respond to the following three questions that will be asked in this workshop. You may also use this form to provide additional comments about how you would like to see the Bull Shoals Lake Master Plan revised or on the issues that should be studied before a decision is made on Master Plan revisions.

be studied before a decision is made on Master Plan revisions. Feel free to take an extra form and send it back by September 30, 2014, to USACE at the addresses below. vacy Act of 1974, 5 U.S.C. § 552a Addres E-mail: How would you like to see Bull Shoals Lake in 20 years? What about Bull Shoals Lake is most important to you? What is the least important to you? _ What changes, if any, would you like to see at the lake? Additional comments on the Master Plan Revision or about issues that should be studied:

Comments may be submitted via mail, email, fax or the project website with attention to: Dana Coburn, Chief, Environmental Branch, Planning and Environmental, USACE, Little Rock District, P.O. Box 867, Little Rock, AR 72203.

Fax: (501) 324-5605, Email: CESWL-BSMasterPlan@usace.army.mil

Website: http://go.usa.gov/5hGF

Written comments must be postmarked, e-mailed, faxed, or otherwise submitted by September 30, 2014.

Age	18 - 29	30 - 40	41 - 50	51 - 64	65 and olde
(optional)					\odot



	a form and send it	ct of 1	974,	5 U.S.	C. § 552a
Address:					
manage	6 KOOK	t Reso	910av	prices	ed with more under corp. and recover
What about Bull The AVE INCOME INCOME AAAAA MATURAL RE GRANDPA KOEP This What changes, if FAMILY	FAMIL FAMIL SAURCES They Me Primilig any, would y	place place Some od to u e for	ed our to tak are Ha use to	e their he sen Missour	PARICS AS A PLANE Children + enjoy of -MANY TAKE GRAND TOR PASSES, PLEASE
Additional comm	nents on the N	Master Plan R	evision or al	out issues tha ドルシル	at should be studied:
Environmental Br	ranch, Planning a Fax: (501	nd Environment 324-5605, Em a Website	al, USACE, Little iil: <u>CESWL-BSM:</u> : http://go.usa.	e Rock District, P. asterPlan@usace gov/5hGF	tention to: Dana Coburn, Chief, O. Box 867, Little Rock, AR 72203. c.army.mil
Age (optional)	18-29	30 – 40	41 – 50	51 – 64	65 and older



Feel free to Privacy Act of 1974, 5 U.S.C. § 552a Your Na Address
E-mail:
How would you like to see Bull Shoals Lake in 20 years? Stocked with more GAME FISH # FISH HABITAT,
What about Bull Shoals Lake is most important to you? What is the least important to you?
What changes, if any, would you like to see at the lake? More Camping, And
improvements in CAMP grounds
Additional comments on the Master Plan Revision or about issues that should be studied:
tlease donot sell or least out camp grounds pecause
the morrande FAMILY CANT AFFORD higher camping fees Plus
Pontine Camp Iground has been degraded not as nice as
it was when corps operated it , And camping fees Are more
Comments may be submitted via mail, email, fax or the project website with attention to: Dana Coburn, Chief, Environmental Branch, Planning and Environmental, USACE, Little Rock District, P.O. Box 867, Little Rock, AR 72203. Fax: (501) 324-5605, Email: CESWL-BSMasterPlan@usace.army.mil
Website: http://go.usa.gov/5hGF
Written comments must be postmarked, e-mailed, faxed, or otherwise submitted by September 30, 2014.
Age 18 – 29 30 – 40 41 – 50 51 – 64 65 and older
(optional)



Please use this form to respond to the following three questions that will be asked in this workshop. You may also use this form to provide additional comments about how you would like to see the Bull Shoals Lake Master Plan revised or on the issues that should be studied before a decision is made on Master Plan revisions.

Address Address
E-mail:
How would you like to see Bull Shoals Lake in 20 years? Good water quality good fishing beautiful yews with more trateful discreet respets tucked in.
What about Bull Shoals Lake is most important to you? What is the least important to you? The NATURAL ENGIRONMENT, fishing quality a beauty of the AREA is the most important asjoint of living Herr to us. We over look the lake in do not want to see A buge Rosept Ruin our view.
What changes, if any, would you like to see at the lake? The low wind a sum! ANOUNT of Levelopment but people come trere to fish mostly. Large Annuals of books Ruin watch quality beguty.
Additional comments on the Master Plan Revision or about issues that should be studied: We don't want our Area to be overdeveloped like Lake Of The Drarks. We don't want any large corporations Win charge of Leveloping our area for their own Agendas. We would like to see local people/corps. in charge of Levelopment. What about benning 2 stroke notors on the lake? (Canada lid) Comments may be submitted via mail, email, fax or the project website with attention to: Dana Coburn, Chief,
Environmental Branch, Planning and Environmental, USACE, Little Rock District, P.O. Box 867, Little Rock, AR 72203. Fax: (501) 324-5605, Email: CESWL-BSMasterPlan@usace.army.mil
Website: http://go.usa.gov/5hGF
Written comments must be postmarked, e-mailed, faxed, or otherwise submitted by September 30, 2014.
Age 18-29 30-40 41-50 51-64 65 and older (optional)



Please use this form to respond to the following three questions that will be asked in this workshop. You may also use this form to provide additional comments about how you would like to see the Bull Shoals Lake Master Plan revised or on the issues that should be studied before a decision is made on Master Plan revisions.

Your Nat Address:	ivacy <i>P</i>	ct of	1974,	5 U.S	S.C. § 552a	
E-mail:						
How would yo	u like to see Bu	ill Shoais Lak	ce in 20 years	Thron	gh My eyes - Iwi	<u>//</u> be _
Re-ope	N SPrIN	16 cre	ek PA	ek	4	
Better A	ACCESS	To Pri	UATE D	DES LUC	ery difficult for in	Arm
What about Bu	ıll Shoals Lake	is most impo	ortant to you?	What is the	east important to you?	
BOATIN	og -Sw.	mmins	3 - A//	recre	4tion	
fishing	2 -					
What changes,	, if any, would	you like to se	e at the lake?	Detter	ACCESS TO	-
Privare	e Docs	- ATU	ACCESS	for	s old folks	_
Additional com	ments on the I	Master Plan I	Revision or ab	out issues th	at should be studied:	
100					A-W.	_
						_
	Branch, Planning a	nd Environmen	tal, USACE, Little	Rock District, P.	tention to: Dana Coburn, Chief, O. Box 867, Little Rock, AR 72203.	
	Fax: (501)		ail: <u>CESWL-BSMa</u> e: http://go.usa.g		.army.mii	
Written co	mments must be p				itted by September 30, 2014.	
Age (optional)	18 – 29	30 – 40	41-50	51 - 64	65 and older	



Privacy Act of 1974, 5 U.S.C. § 552a
E-mail:
How would you like to see Bull Shoals Lake in 20 years? More dock point ted Re-open parts that were closed under President Clinton like Spring creek Park at the end of Htt.
What about Bull Shoals Lake is most important to you? What is the least important to you?
What changes, if any, would you like to see at the lake? Paths down to the ake. It ATV prohibitions for dock accept. Confine Unting of Fishing.
Additional comments on the Master Plan Revision or about issues that should be studied:
Comments may be submitted via mail, email, fax or the project website with attention to: Dana Coburn, Chief, Environmental Branch, Planning and Environmental, USACE, Little Rock District, P.O. Box 867, Little Rock, AR 72203. Fax: (501) 324-5605, Email: CESWL-BSMasterPlan@usace.army.mil Website: http://go.usa.gov/5hGF Written comments must be postmarked, e-mailed, faxed, or otherwise submitted by September 30, 2014.
Age 18 – 29 30 – 40 41 – 50 51 – 64 65 and older optional)



Please use this form to respond to the following three questions that will be asked in this workshop. You may also use this form to provide additional comments about how you would like to see the Bull Shoals Lake Master Plan revised or on the issues that should be studied before a decision is made on Master Plan revisions.

Your N Pri	vacy A	ct of	1974,	5 U.S	S.C. § 552a
Addres					
E-mail:					
			•		
155-	open sp	RNG CR	88/2		
·			······································		
				77114	
What about B	ull Shoals Lake	is most impo	ortant to you	? What is the I	east important to you?
,					

What changes	, if any, would	you like to se	ee at the lake	?	
	74.	- Herry was		· · · · · · · · · · · · · · · · · · ·	
Additional con	nments on the	Master Plan I	Revision or a	bout issues th	at should be studied:
WHY CA	JUT WE	DRIVE			ATU'S DOWN
70	OUR DO	ock ??.			
	Branch, Planning	and Environmen	tal, USACE, Littl		tention to: Dana Coburn, Chief, O. Box 867, Little Rock, AR 72203.
	,		e: http://go.usa		
Written co	omments must be	postmarked, e-r	mailed, faxed, o	otherwise subm	itted by September 30, 2014.
Age	18 – 29	30 – 40	41 – 50	S1-84	65 and older
(optional)				\bigotimes	
		,			



Please use this form to respond to the following three questions that will be asked in this workshop. You may also use this form to provide additional comments about how you would like to see the Bull Shoals Lake Master Plan revised or on the issues that should be studied before a decision is made on Master Plan revisions.

Your Na Priv	vacy A	ct of	1974.	5 U.S	S.C. § 55	2a
Address	, , , ,		,		5	
E-mail:						
How would you	like to see Bu	ıll Shoals Lak	ce in 20 years	?		
5,	AMER	AS 1T	15 NO	13 - 13 p	AUTTI-46	***
What about Bul	l Shoals Lake	is most impo	ortant to you?	What is the	least important to yo	u?
F151	HING +	- BOH	TING			
		AA*				
What changes,	if any, would	you like to se BUCK	ee at the lake	MOR	K. BOATAN	TUNCH
					at should be studied	
S MAN	· Wh	DVIFE	SANO	TUNKY	S WAULD	<u> </u>
	ranch, Planning	and Environmen) 324-5605, Em	tal, USACE, Little ail: <u>CESWL-BSM</u>	e Rock District, P asterPlan@usace	tention to: Dana Coburn, O. Box 867, Little Rock, A army.mil	
Written con	nments must be		e: http://go.usa. mailed, faxed, or	-	itted by September 30, 20	014.
Age (optional)	18 – 29	30 – 40	41-50	51 – 64	65 and older	



Feel free to take a	V2CV	Ct Of	1071	5 I	S.C. § 5	52a
Your Na	ivacy r	tot of	1317	, J C.	0.0.30	JZa ,
Address						
E-mail:						
Have would w	u liko to coo Bu	ll Chaple I al	o in 20 vones	Carel	in limited	
Share Lu	ou like to see Bu	Mondais Lak	e in 20 years:	cord St	nove line to	rest
thined				7		
What about B	ull Shoals Lake	is most impo	rtant to you?	What is the	least important to you	u?
CICARE	steat look	we and	+oresi v	Straigh	ent, try to	Madain
Or Carli Si	T-ESW COOK	4 /6()41	3 Druger	sian via	g (Como Cas VI	1-4-21
Electric	geneurofic	Ои				
-				/¥	/ ' ' ' ' ' / '	1
					afrem with la	nd
OWNERS.	borderia	77	att and	000000	eur e Stad	<u>resoe</u> a
The 00	& torest	to dea	th_	arreur.	ance stop	coomg
Additional cor	nments on the l	Master Dian G	Pavision or ah	out issues th	at should be studied:	
	innents on the i	-laster Flam I	CVISION OF UD	out issues th	at should be studied.	-
			5			
					1	
		-				
Comments	may be submitted v	ia mail, email, f	ax or the project	website with at	tention to: Dana Coburn, (Chief,
	l Branch, Planning a	nd Environmen	tal, USACE, Little	Rock District, P	.O. Box 867, Little Rock, AF	
	Fax: (501		il: CESWL-BSMas		e.army.mil	
112-711-7			: http://go.usa.go	•	tarad b., C a	4.4
Written c	omments must be p	oostmarked, e-n	nailed, taxed, or (otnerwise subm	itted by September 30, 20	14.
Age	18 – 29	30 – 40	41 – 50	51 - 64	65 and ølder	
(optional)					\boxtimes	



Please use this form to respond to the following three questions that will be asked in this workshop. You may also use this form to provide additional comments about how you would like to see the Bull Shoals Lake Master Plan revised or on the issues that should be studied before a decision is made on Master Plan revisions.

Your Na Pri	vacy A	ct of '	1974,	5 U.S.	.C. § 552	a
E-mail:						
How would yo	u like to see Bu E. THE OF THE (Ill Shoals Lak LAST TO DZARKS	te in 20 years	PAS PANTIS	UNCHANGEL	0 AS
What about Bu	ull Shoals Lake	is most impo	ortant to you	What is the I	east important to yo アルベナル約7	u?
LEASTL	VANTED	15 B10	BOAT.	1 Big B	USINESS	
What changes	, if any, would y	you like to se	ee at the lake	BET	TER FISHI	rg
Additional com		Master Plan F	Revision or al	oout issues th	at should be studied:	
	•	. ,			tention to: Dana Coburn,	-
Environmental				e Rock District, P. asterPlan@usace	O. Box 867, Little Rock, Al <u>army.mil</u>	R 72203.
,,		Website	: http://go.usa.	gov/5hGF		
Written co	mments must be p	oostmarked, e-r	nailed, faxed, or	otherwise submi	tted by September 30, 20)14.
Age (optional)	18-29	30 – 40	41-50	51 – 64	65 and older	



Please use this form to respond to the following three questions that will be asked in this workshop. You may also use this form to provide additional comments about how you would like to see the Bull Shoals Lake Master Plan revised or on the issues that should be studied before a decision is made on Master Plan revisions.

Feel free to take an extra form and send it back by September 30, 2014, to USACE at the addresses below.
Privacy Act of 1974, 5 U.S.C. § 552a
E-mail:
How would you like to see Bull Shoals Lake in 20 years? Same as today: Keep Ha Cocos Lake - no new Businesses, Boat Docks, Marina's, etc - NO NEW Businesses. no Lake front Properties -
What about Bull Shoals Lake is most important to you? What is the least important to you?
Most in portant - the environment - Wildlife - The Beautiful
Natural Shore lines - the Clean Qir + Clean Clear Lake-
Keen as is - & like want it to Be a Pontion Boat lake.
- no more Boot Docks - ton many already
Least im portant is a Commercial Business that Brings
in Juppies + Big Boats-
What changes, if any, would you like to see at the lake? Moving a dock at the lake? Moving a dock at the lake end of our Boad more lacked to be a careful to the lake been hamble this lear - lake needs more work on Eco systems shore lines need to be a cleaned up more specially when a ke goes up the Additional comments on the Master Plan Revision or about issues that should be studied; then these keep The lake the same - Dont add any more then the poes that Density areas - we need more Environmentally sensitive Back areas - More Green - Less Ded - Dow
Comments may be submitted via mail, email, fax or the project website with attention to: Dana Coburn, Chief, Environmental Branch, Planning and Environmental, USACE, Little Rock District, P.O. Box 867, Little Rock, AR 72203. Fax: (501) 324-5605, Email: CESWL-BSMasterPlan@usace.army.mil
Website: http://go.usa.gov/5hGF
Written comments must be postmarked, e-mailed, faxed, or otherwise submitted by September 30, 2014.

41 - 50

51 - 64

65 and older

Age

(optional)

18 - 29

30 - 40



Please use this form to respond to the following three questions that will be asked in this workshop. You may also use this form to provide additional comments about how you would like to see the Bull Shoals Lake Master Plan revised or on the issues that should be studied before a decision is made on Master Plan revisions.

Your N Addres	vacy A	Ct Of T	974,	ა U.S	o.C. § 5	52a
E-mail						
SE 12 1	ou like to see Bul WORK OF TO W THE BE	ih BANK		SAT	NoulD LIK, LEAST THAT ARE	6 10 30' 48 148aF
WATED AND TO	Bull Shoals Lake in RASH HAR	15 Ujea			TOO MUCH	
ABCH IN A NOT AL	es, if any, would y fr Gr T PRICT OWKN, 604	Ratio	FARR NO	FROM PISET B	THRAN OPT SHOW	
Environmenta	may be submitted vi al Branch, Planning ar Fax: (501) comments must be pe	nd Environment 324-5605, Ema Website:	al, USACE, Little il: <u>CESWL-BSMa</u> : http://go.usa.g	Rock District, P sterPlan@usace gov/5hGF	.O. Box 867, Little F e.army.mil	Rock, AR 72203.
Age (optional)	18 – 29	30 – 40	41 – 50	51-64	65 and older	



Privacy Act of 1974, 5 U.S.C. § 552a
Your Na Privacy Act Of 1914, 5 U.S.C. 8 3328
Address
E-mail:
How would you like to see Bull Shoals Lake in 20 years? More user friendly, with the acknowledgement that the public funded the construction and continue
to fund the operation via tax dollars.
I would also like to see the areas that were once available to the public
re-opened for public use, both by foot and motorized vehicle use.
What about Bull Shoals Lake is most important to you? What is the least important to you? Fishing and recreation, along with flood control
Least important is the placement of noxious weeds, dead trees and brush
having a higher priority than the public.
What changes, if any, would you like to see at the lake? Re-opening the closed access roads and trails for general public use.
Additional comments on the Master Plan Revision or about issues that should be studied: Additional training for the Rangers to acknowledge that the public have
a Constitutional right to the presumption of innocence until proven guilty
Comments may be submitted via mail, email, fax or the project website with attention to: Dana Coburn, Chief, Environmental Branch, Planning and Environmental, USACE, Little Rock District, P.O. Box 867, Little Rock, AR 722 ⁰³ . Fax: (501) 324-5605, Email: CESWL-BSMasterPlan@usace.army.mil
Website: http://go.usa.gov/5hGF
Written comments must be postmarked, e-mailed, faxed, or otherwise submitted by September 30, 2014.
Age 18 – 29 30 – 40 41 – 50 51 – 64 65 and older
(optional)



Please use this form to respond to the following three questions that will be asked in this workshop. You may also use this form to provide additional comments about how you would like to see the Bull Shoals Lake Master Plan revised or on the issues that should be studied before a decision is made on Master Plan revisions.

rivacy Act of 1974, 5 U.S.C. § 552a

E-mail:
How would you like to see Bull Shoals Lake in 20 years? Exact, the way It is Now. The Corp. dogs A great job Leeping B.S. CLEAN & Oviet in I I tell folks how beautiful it is a most can't believe it. It Approviate All you do to keep it pristing?
What about Bull Shoals Lake is most important to you? What is the least important to you? MOST-WODDS, ROCK-CIEAR WATER-PITASE DONT CHANGE LEAST-WOMONG RETAINANTS, ELECTRIC. NOISE. LET Those Folks go to OZANKS NO BIG CONDOS
What changes, if any, would you like to see at the lake? MAY by JUST Thing Too Wor Live it get 40 Pt high That was toogh, But if you can't I Additional comments on the Master Plan Revision or about issues that should be studied: Again - I'm youd with this horized As it is
Comments may be submitted via mail, email, fax or the project website with attention to: Dana Coburn, Chief, Environmental Branch, Planning and Environmental, USACE, Little Rock District, P.O. Box 867, Little Rock, AR 72203. Fax: (501) 324-5605, Email: CESWL-BSMasterPlan@usace.army.mil Website: http://go.usa.gov/5hGF Written comments must be postmarked, e-mailed, faxed, or otherwise submitted by September 30, 2014.
Age (optional) 30-40 41-50 51-64 65 and older (optional) O O O O O O O O O O O O O O O O O O O



Feel free to take an	extra form and send	it back by Septer	mber 30, 2014, to l	JSACE at the add	resses below.	
Your N Pri	vacy A	ct of	1974,	5 U.S	S.C. § 552	<u>2</u> a
Addres						
E-mail:		,				
	u like to see Bu		e in 20 years?	Close	to the way	<u>i+</u>
		· · · · ·		Allelining		
-						
					,	
What about Bu Keep it Roads	III Shoals Lake i	is most impo	rtant to you?	What is the I	east important to you?	ke_
		-				
	The state of the s					
What changes,	if any, would y	ou like to se	e at the lake?	Sce (sommit below	١
,	<u> </u>				1/	
					· V	
					at should be studied:_	
The 200	distance.	from you	r owned	resident	I property to	the 1
lake to	obtain	a dock	Permi	+ 15 1	diculous. There	Should
be more		o satist			ers who help	
	ne COVAS		1. 1			oor brobar
	•				tention to: Dana Coburn, Ch	nief,
Environmental I					O. Box 867, Little Rock, AR 7	72203.
	Fax: (501)		oil: <u>CESWL-BSMa</u> : http://go.usa.g		.arrny.mu	
Written co	mments must be p		,		itted by September 30, 2014	4.
		, , ,			,,,,	
Age	18 – 29	30 – 40	41 – 50	51 – 64	65 and older	
(optional)		\bigcirc	\bigcirc			



Please use this form to respond to the following three questions that will be asked in this workshop. You may also use this form to provide additional comments about how you would like to see the Bull Shoals Lake Master Plan revised or on the issues that should be studied before a decision is made on Master Plan revisions.

	Privacy Act of 1974, 5 U.S.C. § 552a							
	Address							
	E-mail:							
	How would you like to see Bull Shoals Lake in 20 years? Just like it is today I don't keep it at current niver level for Clard confus!							
+	What about Bull Shoals Lake is most important to you? What is the least important to you? Clean water, management of safe booting including debris removal cluving Stood of tage. Stop optimizing table Rock and to lunters - ignoring needs of Bull Shoals resulted beside - Fishing control.							
	What changes, if any, would you like to see at the lake? More affection to septic systems I drainage into lake, More consist lake level manage ment.							
	Additional comments on the Master Plan Revision or about issues that should be studied:							
	Leep were limit on part size to 28 ft							
	Comments may be submitted via mail, email, fax or the project website with attention to: Dana Coburn, Chief, Environmental Branch, Planning and Environmental, USACE, Little Rock District, P.O. Box 867, Little Rock, AR 72203. Fax: (501) 324-5605, Email: CESWL-BSMasterPlan@usace.army.mil							
	Website: http://go.usa.gov/5hGF							
	Written comments must be postmarked, e-mailed, faxed, or otherwise submitted by September 30, 2014.							
	Age 18 – 29 30 – 40 41 – 50 51 – 64 65 and older (optional)							



Please use this form to respond to the following three questions that will be asked in this workshop. You may also use this form to provide additional comments about how you would like to see the Bull Shoals Lake Master Plan revised or on the issues that should be studied before a decision is made on Master Plan revisions.

Your Na Address	ivacy <i>P</i>	ct of	1974,	5 U.S	.C. § 552a	
E-mail:						,
AS F		GBS AS	POSSIS	16 · WG	HAVE A BEAUTIFU S BEAUTIFIX PEACE	
	Bull Shoals Lake				east important to you?	
What changes	s, if any, would	you like to se	e at the lake	vory F	(e)	
Additional co	mments on the	Master Plan F	Revision or at	out issues th	at should be studied:	_
Environmenta	l Branch, Planning a Fax: (501	and Environmen) 324-5605, Ema Website	tal, USACE, Little ail: <u>CESWL-BSMa</u> e: http://go.usa.g	Rock District, P. sterPlan@usace ov/5hGF	tention to: Dana Coburn, Chief, O. Box 867, Little Rock, AR 72203 army.mil tted by September 30, 2014.	
Age (optional)	18-29	30 – 40	41 – 50	51-64	65 and older	



	nail: w would you like to see Bull Shoals Lake in 20 years? Not Like LAKE of Ozam) Any Be More Comping Ricas opened Back UP- at about Bull Shoals Lake is most important to you? What is the least important to you? Lan Water No Big Sigar Baatso Masive Paputation					
Address						
E-mail:						
How would you	ou like to see Br	ull Shoals Lak	e in 20 years	opened	Like LAK	of Ozaki
What changes	s, if any, would	you like to se	e at the lake	? Aight Campa	NOW This	ncy use
Additional con	mments on the	Master Plan F 16g Kap K 1ag Chap	Revision or al	oout issues th	at should be studi would Lik	ed:
Environmenta	l Branch, Planning Fax: (501	and Environmen 1) 324-5605, Ema Website	tal, USACE, Little ail: <u>CESWL-BSMa</u> e: http://go.usa.	e Rock District, P asterPlan@usace gov/5hGF	tention to: Dana Cobu O. Box 867, Little Rock army mil itted by September 30	, AR 72203.
Age (optional)	18 – 29	30 – 40	41-50	51 – 64	65 and older	



Please use this form to respond to the following three questions that will be asked in this workshop. You may also use this form to provide additional comments about how you would like to see the Bull Shoals Lake Master Plan revised or on the issues that should be studied before a decision is made on Master Plan revisions.

Your Na Address						
E-mail:						
How would yo	u like to see B	ull Shoals Lak	ce in 20 years	? <u>195</u>	15	
					47,00	
What about B	ull Shoals Lake	is most impo	rtant to you?	What is the le	east important to you?	
PPACE +	- QuieT					
Prople w	Th Docks	SIGNLD	Be Able	TO hove	nt should be studied:	
	Branch, Planning	and Environmen L) 324-5605, Em	tal, USACE, Little	Rock District, P.0 sterPlan@usace.	ention to: Dana Coburn, Ch D. Box 867, Little Rock, AR 7 army.mil	-
Written co	omments must be	postmarked, e-r 30 – 40	nailed, faxed, or 41 – 50	otherwise submi 51 – 64	tted by September 30, 2014	l.
(optional)						



Your Na Privacy Act of 1974, 5 U.S.C. § 552a
Address
E-mail:
How would you like to see Bull Shoals, Lake in 20 years? Better Control: 10.55 e. catic, water level Changes.
What about Bull Shoals Lake is most important to you? What is the least important to you?
Rid the take of Tyson Farms pallation from their Poultry Farms?
Everyone who can help; should in regard to the Zebra MUSSEll's problem. Call me with any ideas for cont What changes, if any, would you like to see at the lake? The more 10 foot
unter level changes overnight.
Additional comments on the Master Plan Revision or about issues that should be studied:
Anyone who once had a dock permit should be able to go to the front of the line to reapply!
Comments may be submitted via mail, email, fax or the project website with attention to: Dana Coburn, Chief, Environmental Branch, Planning and Environmental, USACE, Little Rock District, P.O. Box 867, Little Rock, AR 72203. Fax: (501) 324-5605, Email: CESWL-BSMasterPlan@usace.army.mil
Website: http://go.usa.gov/5hGF
Written comments must be postmarked, e-mailed, faxed, or otherwise submitted by September 30, 2014.
Age (optional) 30 – 40 41 – 50 51 – 64 65 and older



Please use this form to respond to the following three questions that will be asked in this workshop. You may also use this form to provide additional comments about how you would like to see the Bull Shoals Lake Master Plan revised or on the issues that should be studied before a decision is made on Master Plan revisions.

Addres						
E-mail	£)				,	
How would vo	u like to see Bu	II Shoale I ake	in 20 years?	NOT	MUCH DIFF	EREALT
THAN IT	15 Now.		TO KEE		BEST-KEPT	
IN THE C	DZARKS.	WE DON		B16	BOATS NOR	A WHOLE
LOT MORE	PWC 5.					
	Table 1971 - Was die	N 84 25 E				10
	-	10 Table 1			east important to y	AND THE RESIDENCE OF THE PARTY
STAYS CO	LEAN, RELI	ATIVELY S	FFIC	USED-	THE TO S	VEF THE
WATER LEV	IEL'S STA	BILILE	- NOT	50 MI	Ve It FWCTUAT	TION).
1 WANT	TO KEEL	MY	FLECTRIC	ITY SE	ERVICE AT	MY DOCK
MOT FOR	CED TO	SOF TO	SOLAR			
		· · ·			2 7/2 00	
What changes	AND PUIC	ou like to see	at the lake?	TEWE	R BIG SPI	EED_
BOITIS /	HIVD FUI	<u> </u>		93		
	- : : : : : : : : : : : : : : : : : : :		10. (0-1. (0-1. (0-1. (0-1. (0-1. (0-1. (0-1. (0-1. (0-1. (0-1. (0-1. (0-1. (0-1. (0-1. (0-1. (0-1. (0-1. (0-1. (0-1. (0-1. (0-1. (0-1. (0-1. (0-1. (0-1. (0-1. (0-1. (0-1. (0-1. (0-1. (0-1. (0-1. (0-1. (0-1. (0-1. (0-1. (0-1. (0-1. (0-1. (0-1. (0-1. (0-1. (0-1. (0-1. (0-1. (0-1. (0-1. (0-1. (0-1. (0-1. (0-1. (0-1. (0-1. (0-1. (0-1. (0-1. (0-1. (0-1. (0-1. (0-1. (0-1. (0-1. (0-1. (0-1. (0-1. (0-1. (0-1. (0-1. (0-1. (0-1. (0-1. (0-1. (0-1. (0-1. (0-1. (0-1. (0-1. (0-1. (0-1. (0-1. (0-1. (0-1. (0-1. (0-1. (0-1. (0-1. (0-1. (0-1. (0-1. (0-1. (0-1. (0-1. (0-1. (0-1. (0-1. (0-1. (0-1. (0-1. (0-1. (0-1. (0-1. (0-1. (0-1. (0-1. (0-1. (0-1. (0-1. (0-1. (0-1. (0-1. (0-1. (0-1. (0-1. (0-1. (0-1. (0-1. (0-1. (0-1. (0-1. (0-1. (0-1. (0-1. (0-1. (0-1. (0-1. (0-1. (0-1. (0-1. (0-1. (0-1. (0-1. (0-1. (0-1. (0-1. (0-1. (0-1. (0-1. (0-1. (0-1. (0-1. (0-1. (0-1. (0-1. (0-1. (0-1. (0-1. (0-1. (0-1. (0-1. (0-1. (0-1. (0-1. (0-1. (0-1. (0-1. (0-1. (0-1. (0-1. (0-1. (0-1. (0-1. (0-1. (0-1. (0-1. (0-1. (0-1. (0-1. (0-1. (0-1. (0-1. (0-1. (0-1. (0-1. (0-1. (0-1. (0-1. (0-1. (0-1. (0-1. (0-1. (0-1. (0-1. (0-1. (0-1. (0-1. (0-1. (0-1. (0-1. (0-1. (0-1. (0-1. (0-1. (0-1. (0-1. (0-1. (0-1. (0-1. (0-1. (0-1. (0-1. (0-1. (0-1. (0-1. (0-1. (0-1. (0-1. (0-1. (0-1. (0-1. (0-1. (0-1. (0-1. (0-1. (0-1. (0-1. (0-1. (0-1. (0-1. (0-1. (0-1. (0-1. (0-1. (0-1. (0-1. (0-1. (0-1. (0-1. (0-1. (0-1. (0-1. (0-1. (0-1. (0-1. (0-1. (0-1. (0-1. (0-1. (0-1. (0-1. (0-1. (0-1. (0-1. (0-1. (0-1. (0-1. (0-1. (0-1. (0-1. (0-1. (0-1. (0-1. (0-1. (0-1. (0-1. (0-1. (0-1. (0-1. (0-1. (0-1. (0-1. (0-1. (0-1. (0-1. (0-1. (0-1. (0-1. (0-1. (0-1. (0-1. (0-1. (0-1. (0-1. (0-1. (0-1. (0-1. (0-1. (0-1. (0-1. (0-1. (0-1. (0-1. (0-1. (0-1. (0-1. (0-1. (0-1. (0-1. (0-1. (0-1. (0-1. (0-1. (0-1. (0-1. (0-1. (0-1. (0-1. (0-1. (0-1. (0-1. (0-1. (0-1. (0-1. (0-1. (0-1. (0-1. (0-1. (0-1. (0-1. (0-1. (0-1. (0-1. (0-1. (0-1. (0-1. (0-1. (0-1. (0-1. (0-1. (0-1. (0-1. (0-1. (0-1. (0-1. (0-1. (0-1. (0-1. (0-1. (0-1. (0-1. (0-1. (0-1. (0-1. (0-1. (0-1. (0-1. (0-1. (0-1. (0-1. (0-1. (0-1. (0	10200	2. 2. 2. 2. 2. 2. 2. 2. 2. 2. 2. 2. 2. 2	
Additional com	nments on the M	laster Plan Re	evision or abo	out issues th	at should be studie	d:
I'D LIKE	MORE	ON-LINE	ACCES	3 70	DOCK PER	MITTING
ZONES -	- MAP THI	AT'S USI	ED AT	THE OF	FICE SHO	ULD BE
ONLINE-	CHANGE	5 70	THE MA	PNEE	D TO BE	APPROVE
I THINK	ANYONE U	WHO HAS	RICHTC	TOTH	F SHOELING	TE INKE
Comments n	nav be submitted vi	a mail, email, fa	c or the project v	website with at	tention to: Dana Coburr	Chief. Pur
					O. Box 867, Little Rock,	
04 10	Fax: (501)	324-5605, Emai			.army.mil	3
	255 vol. 125		http://go.usa.go			
Written co	omments must be p	ostmarked, e-ma	ailed, faxed, or o	therwise subm	itted by September 30,	2014.
Age	18 – 29	30 – 40	41-50	51 – 64	65 and older	
(optional)				0	A CHARLET	41)
	\smile	$\overline{}$		$\overline{}$		



Your Na	Privacy Act of 1974, 5 U.S.C. § 552a address -mail: ow would you like to see Bull Shoals Lake in 20 years? Much the Same as it is trady Recentional apportunities—but not high construction density. What about Bull Shoals Lake is most important to you? What is the least important to you? What about Bull Shoals Lake is most important to you? What is the least important to you? What about Bull Shoals Lake is most important to you? What is the least important to you? What is the least important to you? What is the least important to you? What is the least important to you? What is the least important to you? What is the least important to you? What is the least important to you? What is the least important to you? What is the least important to you? What is the least important to you? What is the least important to you? What is the least important to you? What is the least important to you? What is the least important to you? What is the least important to you? What is the least important to you? What is the least important to you? What is the least important to you? What is the least important to you? What is the least important to you? What is the least important to you? What is the least important to you? What is the least important to you? What is the least important to you? What is the least important to you? What is the least important to you? What is the least important to you? What is the least important to you? What is the least important to you? What is the least important to you? What is the least important to you? What is the least important to you? What is the least important to you? What is the least important to you? What is the least important to you? What is the least important to you? What is the least important to you? What is the least important to you? What is the least important to you? What is the least important to you? What is the least important to you? What is the least important to you? What is the least important to you? What is the least					
Address						
E-mail:		J		,		
Recreation	iu like to see Bi	III Shoals Lal	ke in 20 years -but no	is Much t high d	the same as it	ensity.
Worter C	larity ru habensi	ral asper	ct, tish &	- wildlife ownd the	HWY TAS MY	urtumities Arina & Buck
What changes	, if any, would	you like to se	ee at the lake	?		THE RESERVE AND A STREET AND ASSESSMENT ASSE
don't tury coats. Re- Corps has	nitinto a evaluate captures	Late OF	the Or	ground)	to make sure	Digger
	Branch, Planning a	and Environmen	tal, USACE, Little		tention to: Dana Cob O. Box 867, Little Roc aarmy.mil	
Written co	omments must be		e: http://go.usa. nailed, faxed, or		itted by September 3	0, 2014.
Age (optional)	18 – 29	30-40	41-50	51 – 64	65 and older	



Address:					
E-mail:					
BULL SHOPLS S MIGH DENSIT! REGURRDING L THEY LEASE A THEY REMAIN What about Bull Shoa	TAY THE WAY I P DEVELOPMEN EASE ING TO L PROPERTY WITH OPEN TO THE Ils Lake is most impor	T IS CUR VT. I WOUL BRGE ITV OEVELOP PUBLIC BT tant to you? W	RENTY 9. 1. 10 PLSO L. ESTORS STORE	WITH NO IKE TO SEE ATING THE F. BOAT RAME RG-E ast important to	MORE STIPULATION OF IF Sylvania
2. ITS ALL I	MPARN TANT	TO ME.			
LIKE TOHAVE	A BOAT DOCK	BUT NAT	AT THE	COST OF B	ULL
Additional comments <u>GET MORE INI</u> <u>EXISTING P</u>	PUT FROM LOCK	L PEOPLE	ABOUT L	DEVELOPIN	v 6-
		4.4.4.4.4.4.4.4.4.4.4.4.4.4.4.4.4.4.4.4.	, and a second s		
Environmental Branch, I	bmitted via mail, email, fa Planning and Environmenta Fax: (501) 324-5605, Emai	al, USACE, Little R	ock District, P.O.	Box 867, Little Roo	
Written comments	Website: must be postmarked, e-ma	http://go.usa.gov ailed, faxed, or ot		ed by September 3	0, 2014.
Age 18 (optional)	-29 30-40	41 – 50	51 – 64	65 and older	



Please use this form to respond to the following three questions that will be asked in this workshop. You may also use this form to provide additional comments about how you would like to see the Bull Shoals Lake Master Plan revised or on the issues that should

be studied before a decision is made on Master Plan revisions. Feel free to take an extra form and send it back by September 30, 2014, to USACE at the addresses below.

Privacy Act of 1974, 5 U.S.C.	§ 552a
E-mail:	
How would you like to see Bull Shoals Lake in 20 years? Lake of OZARKS. Clean Water	e the
What about Bull Shoals Lake is most important to you? What is the least impor	tant to you?
Swimming, fishing	
What changes, if any, would you like to see at the lake?	
Additional comments on the Master Plan Revision or about issues that should be	e studied:
Comments may be submitted via mail, email, fax or the project website with attention to: Date Environmental Branch, Planning and Environmental, USACE, Little Rock District, P.O. Box 867, L Fax: (501) 324-5605, Email: CESWL-BSMasterPlan@usace.army.mil	
Website: http://go.usa.gov/5hGF	
Written comments must be postmarked, e-mailed, faxed, or otherwise submitted by Septe	ember 30, 2014.
Age 18 – 29 30 – 40 41 – 50 51 – 64 65 and of optional)	lder



Please use this form to respond to the following three questions that will be asked in this workshop. You may also use this form to provide additional comments about how you would like to see the Bull Shoals Lake Master Plan revised or on the issues that should be studied before a decision is made on Master Plan revisions.

Your Na Pr Address E-mail:	ivacy <i>i</i>	Act of	1974	4, 5 U	.S.C.	§ 552a
How would y	ou like to see Bi スタスピケ	ıll Shoals Lak	ce in 20 years	? <u>No</u> .	t Like	LAKE
	1 - 1 - 1 - 1 - 1 - 1 - 1 - 1 - 1 - 1 -					
	Bull Shoals Lake	•	ortant to you?	What is the	least important	to you?
	Boat -		ţ.			
	s, if any, would MOR 包		e at the lake	?		
Additional co	mments on the				at should be st	ıdied:
Tha	NK YOU	fork	, AS	King	OUR C	pied
	may be submitted Il Branch, Planning a Fax: (501	and Environmen) 324-5605, Em	tal, USACE, Little	e Rock District, P asterPlan@usace	.O. Box 867, Little R	
Written o	comments must be		,		itted by September	30, 2014.
Age (optional)	18 – 29	30 - 40	41-50	51 – 64	65 and older	



Privacy Act of 1974, 5 U.S.C. § 552a	
Your Name of the Your N	1
Address:	
E-mail:	
How would you like to see Bull Shoals Lake in 20 years? Kalping lake and Surrounding area much as it is -	
What about Bull Shoals Lake is most important to you? What is the least important to you?	_
To not want commercial business - Such as RESORTS, Raturant, built to draw in the party ground - like SHELL Knob.	
What changes, if any, would you like to see at the lake?	
Removable of marines sells of a lotol To keep lakes safe and	
for Panily activity.	—
Additional comments on the Master Plan Revision or about issues that should be studied:	
	—
Comments may be submitted via mail, email, fax or the project website with attention to: Dana Coburn, Chief, Environmental Branch, Planning and Environmental, USACE, Little Rock District, P.O. Box 867, Little Rock, AR 7220	3.
Fax: (501) 324-5605, Email: CESWL-BSMasterPlan@usace.army.mil	



Please use this form to respond to the following three questions that will be asked in this workshop. You may also use this form to provide additional comments about how you would like to see the Bull Shoals Lake Master Plan revised or on the issues that should be studied before a decision is made on Master Plan revisions.

Your Nar Address:	ivacy <i>P</i>	Act of	1974,	5 U.S	.C. § 552a	
E-mail:				,		
How would you wo	w like to see Bu	all Shoals Lak	e in 20 years	words. The	camp grown	15. 14.5
What about Burney	ull Shoals Lake	is most impo	rtant to you?	What is the I	east important to you?	
What changes 54/15 / 54/24/24	if any, would now bog; and lavi	you like to se	e at the lake Thesto Som of	Memoriants	ral e (acoho) L'élouren 15 La reolize	<u> </u>
Additional con	nments on the	Master Plan F Alexant Pl M De	Revision or al	out issues the Augustian A	at should be studied:	<u>—</u> Buh
Environmental	Branch, Planning a Fax: (501	and Environmen) 324-5605, Ema Website	tal, USACE, Little ail: <u>CESWL-BSMa</u> e: http://go.usa.g	e Rock District, P. asterPlan@usace gov/5hGF	tention to: Dana Coburn, Chief, O. Box 867, Little Rock, AR 7220 army.mil	
Age (optional)	18 – 29	30 – 40	41-50	51 – 64	65 and older	



Please use this form to respond to the following three questions that will be asked in this workshop. You may also use this form to provide additional comments about how you would like to see the Bull Shoals Lake Master Plan revised or on the issues that should be studied before a decision is made on Master Plan revisions.

Your Na Pr	ivacy <i>F</i>	Act of	1974	, 5 U.S	S.C. § 552a
E-mail:					
Preserved	ou like to see Bo	of pen	in also	af com	Olhe to sait ping arens adop
What about B	uli Shoals Lake	is most impo	ortant to you?	What is the	least important to you?
	clonen an	, e	, -	4	
Can't supe	ar it is	+ petrol	De proper	er. yeur	will have slott
of fire	in Take 1	gionn	· Set si	sell de	elvy depital as
well as	I ha be	ally .			
Teast in	fortont to	one is	3 mohin	giff a	fusiness instead
of please	va.				
	s, if any, would		ee at the lake	? Alme	
Leve-	il alon	0		<u> </u>	·
					·
		١ ,		,	at should be studied:
	Branch, Planning	and Environmen 1) 324-5605, Em	ital, USACE, Little ail: <u>CESWL-BSM</u>	e Rock District, P asterPlan@usace	ctention to: Dana Coburn, Chief, O. Box 867, Little Rock, AR 72203. e.army.mil
			e: http://go.usa.		
Written co	omments must be	postmarked, e-r	mailed, faxed, or	otherwise subm	itted by September 30, 2014.
Age	18 – 29	30 – 40	41 – 50	51 – 64	65 and older
(optional)					



Your NAddres	Vacy A	Ct Of	1974,	5 U.S	S.C. § 5	552a
E-mail						
How would yo	u like to see B	uil Shoals Lak	ce in 20 years	?		
		-				
What about Bu	ıll Shoals Lake	is most impo	ortant to you?	What is the	east important to	you?
Fish	ngt be	ating			-	
				140-140-140-140-140-140-140-140-140-140-		
		-				<u> </u>
What changes	. if any, would	you like to se	e at the lake	2 hotte	ould like	to the
Tike	Some	ATV	trailes	- dw	ould like	1
see in	one pa	bralos				
Additional con	ments on the	Master Plan I	Revision or al	out issues th	at should be stud	ied:
	•					

	Branch, Planning	and Environmen 1) 324-5605, Em	ital, USACE, Little ail: CESWL-BSM	e Rock District, P asterPlan@usace	tention to: Dana Cobo O. Box 867, Little Roc army.mil	
Written co	omments must be		e: http://go.usa.g mailed, faxed, or		itted by September 3	0, 2014.
Age (optional)	18 – 29	30 – 40	41 – 50	51 – 64	65 and older	



Please use this form to respond to the following three questions that will be asked in this workshop. You may also use this form to provide additional comments about how you would like to see the Bull Shoals Lake Master Plan revised or on the issues that should be studied before a decision is made on Master Plan revisions.

be studied before a decision is made on Master Plan revisions. Feel free to take an extra form and send it back by September 30, 2014, to USACE at the addresses below. ivacy Act of 1974, 5 U.S.C. § 552a **Address** E-mail: How would you like to see Bull Shoals Lake in 20 years? THE SAME! No more boot docks! Please limit the size of boots. What about Bull Shoals Lake is most important to you? What is the least important to you? _ We like the peace! Wildlife is great! We do not see want to see more boat docks, restrurants or bars! east-Tourism! What changes, if any, would you like to see at the lake? Like it the way it is! Additional comments on the Master Plan Revision or about issues that should be studied: Why do you want to develop! Comments may be submitted via mail, email, fax or the project website with attention to: Dana Coburn, Chief, Environmental Branch, Planning and Environmental, USACE, Little Rock District, P.O. Box 867, Little Rock, AR 72203. Fax: (501) 324-5605, Email: CESWL-BSMasterPlan@usace.army.mil Website: http://go.usa.gov/5hGF Written comments must be postmarked, e-mailed, faxed, or otherwise submitted by September 30, 2014. Age 18 - 2930 - 4041 - 5051 - 6465 and older

(optional)



Please use this form to respond to the following three questions that will be asked in this workshop. You may also use this form to provide additional comments about how you would like to see the Bull Shoals Lake Master Plan revised or on the issues that should be studied before a decision is made on Master Plan revisions.

	ivacy i	Act of	1974	-, 5 U	S.C. §	552a
Address						
E-mail:						
Clear o		1 mas	hamer a		it is now	
The o	leanless	en		The remaining many wast —	east important	
Lenet -	emportani	into	enim			
What changes	s, if any, would	you like to se	ee at the lake	?More	fish	
Additional cor	nments on the	Master Plan I	Revision or al	oout issues th	at should be stu	died:

	Branch, Planning	and Environmen 1) 324-5605, Em	tal, USACE, Little ail: <u>CESWL-BSM</u>	e Rock District, P esterPlan@usace	tention to: Dana Co O. Box 867, Little Ro army.mil	
Written co	omments must be		e: http://go.usa. nailed, faxed, or		itted by September	30, 2014.
Age (optional)	18 - 29	30 – 40	41 – 50	51 – 64	65 and older	



Your Na Address						552a
E-mail:						
How would you for for f	like to see Bu	ill Shoals Lak Shorlin	e in 20 years と desc	? fust lopmen	as it	15
What about Bu	ll Shoals Lake	is most impo	rtant to you? Undes el	What is the lo	east important モのら	to you?
Least	<u> </u>	ngolece,	rent			
What changes,	if any, would	you like to se	e at the lake?	passibly	e a few) more
Additional com	ments on the I	Master Plan F	Revision or ab	out issues tha	at should be st	udied:
	ranch, Planning a	nd Environmen) 324-5605, Ema		Rock District, P. sterPlan@usace.	tention to: Dana Co O. Box 867, Little F army.mil	
Written cor	nments must be p				tted by Septembe	r 30, 2014.
Age (optional)	18 – 29	30 – 40	41-50	51-64	65 and older	



Please use this form to respond to the following three questions that will be asked in this workshop. You may also use this form to provide additional comments about how you would like to see the Bull Shoals Lake Master Plan revised or on the issues that should be studied before a decision is made on Master Plan revisions.

Your Na Dr Address	ivacy <i>P</i>	Act of	1974,	.5 U.S	S.C. § 5	52a
E-mail:						
relatively	ou like to see Bu undersloped ant like the	asitism	now. Id	onotwan	ellike to see i t to see comm e Ozarhs	t rencial
Water gu of water	44[]	relatively to be lo	sonconge.	rted use of ad limited. when by l		#
	i, if any, would impart of				d like to see	
*			11	bout issues th	at should be stud	ied:
anoul o	over deve	lopment	40			
	NAME OF THE PARTY	***********				
Environmental	Branch, Planning a Fax: (501	and Environmen) 324-5605, Em a Website	tal, USACE, Littl ail: <u>CESWL-BSM</u> e: http://go.usa	e Rock District, P. asterPlan@usace .gov/5hGF	5.80	k, AR 72203.
Written co	omments must be	postmarked, e-n	nailed, faxed, o	r otherwise subm	itted by September 30	0, 2014.
Age (optional)	18 – 29	30 – 40	41-50	51 – 64	65 and older	



Please use this form to respond to the following three questions that will be asked in this workshop. You may also use this form to provide additional comments about how you would like to see the Bull Shoals Lake Master Plan revised or on the issues that should be studied before a decision is made on Master Plan revisions.

Feel free to take an extra form and send it back by September 30, 2014, to USACE at the addresses below. ivacy Act of 1974, 5 U.S.C. § 552a Address E-mail: How would you like to see Bull Shoals Lake in 20 years? What about Bull Shoals Lake is most important to you? What is the least important to you? _____ What changes, if any, would you like to see at the lake? Those boat socks if Additional comments on the Master Plan Revision or about issues that should be studied: Comments may be submitted via mail, email, fax or the project website with attention to: Dana Coburn, Chief, Environmental Branch, Planning and Environmental, USACE, Little Rock District, P.O. Box 867, Little Rock, AR 72203. Fax: (501) 324-5605, Email: CESWL-BSMasterPlan@usace.army.mil Website: http://go.usa.gov/5hGF Written comments must be postmarked, e-mailed, faxed, or otherwise submitted by September 30, 2014. Age 18 - 2930 - 4041 - 5051 - 6465 and older (optional)



Please use this form to respond to the following three questions that will be asked in this workshop. You may also use this form to provide additional comments about how you would like to see the Bull Shoals Lake Master Plan revised or on the Issues that should be studied before a decision is made on Master Plan revisions.

Act of 1071 5119 C 8 5520

Address Address	
E-mail:	
How would you like to see Bull Shoals Lake in 20 years? I'm 74 yearsold. I'm just be glad if I can see the lake at all. But if I make it that long I hope to see it as clean and free of any more docks than exist now. I pray that there will be a size limit to power boats to prevent the mess seen at Lake Ozarks	- - - - -
What about Bull Shoals Lake is most important to you? What is the least important to you?	_
I fish the lake, therefore the fishery aspect	
is my 1st concern, my 2nd concern and my	_
last concern. I realize flood control was a	-
primary reason for it's construction but this affects	-
me the least. I hope to see hirdo electric generation	_
more widely used someday to reduce fossil fuel use.	_
What changes, if any, would you like to see at the lake? Twish for more	-
Consideration be given toward the tishing as peut	
of lake use. In the past I've seen the lake drawde leaving the spawning beds to dry; killing the eggs.	_
	-
Additional comments on the Master Plan Revision or about issues that should be studied: We	-
need more policing in the Corps parks. Park SHEDDANTS are not able to control some of the	-
Campers who get drunk and abuse other campers	
with bad behavior. 19150, let's keep it as natual	-
as possible. We do not need more docks!	_
Comments may be submitted via mail, email, fax or the project website with attention to: Dana Coburn, Chief, Environmental Branch, Planning and Environmental, USACE, Little Rock District, P.O. Box 867, Little Rock, AR 72203. Fax: (501) 324-5605, Email: CESWL-BSMasterPlan@usace.army.mil	-
Website: http://go.usa.gov/5hGF	
Written comments must be postmarked, e-mailed, faxed, or otherwise submitted by September 30, 2014.	
Age 18-29 30-40 41-50 51-64 65 and older	
(optional)	



Please use this form to respond to the following three questions that will be asked in this workshop. You may also use this form to provide additional comments about how you would like to see the Bull Shoals Lake Master Plan revised or on the issues that should be studied before a decision is made on Master Plan revisions.

Your N. Pri	vacy A	ct of 1	1974,	5 U.S.	.C. § 552	la.
E-mail:	arrilika ta san Du	di Chasia Lak	o in 20 vone	a Ratta	v Fishing -	First of Financia Sales
Less -	ou like to see Bu & kying \$	Bootin	e ili 20 years g —	of Dence	6 4 20 X 20 Mg	
***	00	\mathcal{C}				
					east important to yo	ou?
Most	mportant.		The state of the s		1 / A	
Least-	Gortre	++1 . 1	ns-vove			lys
senoin	rg me cu	lations,	for live	le thing.		Att that yet
What changes	s, if any, would	you like to se	e at the lake	Have Co	rp. accept disa	ble
Presmit	A	, , , , , , , , , , , , , , , , , , , ,	0	ved to drie	1 1 1	
Corp los	N les g es 1	o my do	R. WIN	ch is 100	Vicom apry 110	use.
						
Additional cor The Coy	// //	<i>i</i>	//	A	at should be studied we they cession	
	nger, Weles	ne been	A here of	ince 197	7.	0 -0
	7					
				-		
	l Branch, Planning a	ınd Environmen	tal, USACE, Little		tention to: Dana Coburn, O. Box 867, Little Rock, A army.mil	
		Website	: http://go.usa.	gov/5hGF		
Written co	omments must be p	oostmarked, e-n	nailed, faxed, or	otherwise submi	tted by September 30, 2	014.
Age (optional)	18-29	30 – 40	41 - 50	51-64	65 and older	



	i aecision is maae on					
Your N	vacy A	Act of	1974	, 5 U	.S.C. § 5	552a
Addres						
E-mail	,				The second of the second	, i
	,			_		
<i>y</i>) *	ou like to see Bu		e in 20 years	?		
	7 0					
					esot Imp	nong
// MS 4/ \	ull Shoals Lake	•	rtant to you?		east important to yo	ou?
Most	Important		2 n Force		on Meth	- Dryus
1 intra	57vnorine		ngo su		as et	DN 131.1mg
What changes	e Areuse e CVine	you like to se	e at the lake		Drug M Dend Handi	eth Tale
Additional con		Master Plan F	Revision or ab	out issues th	at should be studied	l:
	Branch, Planning	and Environmen		Rock District, P.	tention to: Dana Coburn, O. Box 867, Little Rock, A	
		Website	: http://go.usa.g	ov/5hGF		
Written co	omments must be	postmarked, e-n	nailed, faxed, or	otherwise subm	itted by September 30, 2	014.
Age (optional)	18 – 29	30 – 40	41 – 50	51 – 64	65 and older	



Please use this form to respond to the following three questions that will be asked in this workshop. You may also use this form to provide additional comments about how you would like to see the Bull Shoals Lake Master Plan revised or on the issues that should be studied before a decision is made on Master Plan revisions.

Your Na Pr Address	ivacy A	ct of '	1974,	5 U.S	.C. § 552	2a
E-mail:						
	ou like to see Bu	ull Shoals Lak	e in 20 years	? Clean	, elean wa	ter
Do	esil get		e with		east important to y Noisy by a Kake of	ou?
all re	turns to	nshar fake	dine Rans	ister Sthe	ssible Clarent Clarent Control	ear when the when when the site of the second conting to the second continue
DOES IN 11'S Publ	WATER WIM AR I'C Pleas	eas">>	Checkes MAKE I LIKE	REPORT TO EAT	UNIY FOR E TAVAILAB UNCONTAMI	-COLI LE TOTHE NATED FI
Environmenta	al Branch, Planning a Fax: (501	and Environmen) 324-5605, Em Website	tal, USACE, Little ail: <u>CESWL-BSMa</u> e: http://go.usa.g	Rock District, P. sterPlan@usace gov/5hGF		AR 72203.
Written of Age (optional)	18 – 29	30 – 40	41 – 50	otherwise subm	itted by September 30, 65 and older	2014.



Your Na Privacy A	Act of 197	74.5 11.5	S C 8 552a
Address	101 01 101	1, 0 0.0	J.O. 3 002a
E-mail:	-	- In a second second	
How would you like to see Bu	ull Shoals Lake in 20	years? <u>JUST</u>	LIKE IT IS NOW
ACTIVICATION OF THE STREET, ACTIVITIES OF TH		377, 3 × 10, 2, 407	
What about Bull Shoals Lake	is most important to	you? What is the	least important to you?
CLEAN CLEAR	WATER		
What changes, if any, would	you like to see at the	lake? <u>STO</u>	CK MORE BASS
Additional comments on the	Master Plan Revision	or about issues t	nat should be studied:
26 FT LENGT	H LIMIT	ON BOATS	5
NOISE LIMIT ON	OPEN EX	HAUST PI	PES
Environmental Branch, Planning		, Little Rock District, F	ttention to: Dana Coburn, Chief, P.O. Box 867, Little Rock, AR 72203. e.army.mil
*	Website: http://g	38 × 1821 × 18	
Written comments must be	postmarked, e-mailed, fax	ed, or otherwise subn	nitted by September 30, 2014.
Age 18 – 29 (optional)	30 – 40 41 –	50 51-64	65 and older

BULL SHOALS LAKE MASTER PLAN REVISION U.S. ARMY CORPS OF ENGINEERS August 25, 2014, Theodosia, MO

Statement of Privacy Act of 1974, 5 U.S.C. § 552a

Comment 1. Privacy Act of 1974, 5 U.S.C. § 552a own property that join Corps of Engineers lands along Privacy Act of 1974, 5 U.S.C. § 552a Bull Shoals Lake. In addition, I am the Privacy Act of 1974, 5 U.S.C. § 552a we be actively involved in the master planning process. As subsequent comments indicate, we have substantial hydrologic and biologic data related to development of an adequate and accurate master plan and any associated EA or EIS.

Comment 2. Privacy Act of 1974, 5 U.S.C. § 552a

Ozark Underground Laboratory Privacy Act of 1974, 5 U.S.C. § 552a

The cave is a designated National Natural Landmark because it has the most diverse cave fauna of any cave west of the Mississippi River.

Comment 3. Tumbling Creek Cave (TCC) provides habitat for three federally endangered species listed under the provisions of the Endangered Species Act (ESA). These are the Tumbling Creek Cavesnail (*Antrobia culveri*), The Grey Bat (*Myotis grisescens*) and the Indiana Bat (*Myotis sodalis*). In addition, the cave provides habitat for the Northern Long-eared Bat (*Myotis septentrionalis*), which has been proposed for federal listing and is likely to be listed.

Comment 4. The management of lands and waters controlled by the Army Corps of Engineers (ACE) significantly impacts bat populations in Tumbling Creek Cave. Big Creek and the Big Creek Arm of Bull Shoals Lake are critical foraging areas for the Gray Bat and the Northern Long-eared Bat. Operation of the lake and management of vegetation on ACE lands impact food availability for these two bat species. This cave is a maternity site for the Gray Bat and nearby food availability may be especially important to juvenile bats. Peak summer populations of Gray Bats in Tumbling Creek Cave are now about 40,000 to 50,000; in the past they have been as large as 150,000.

Comment 5. White Nose Syndrome (WNS) is a fungal disease that has killed several million bats in the eastern United States since it first appeared in New York a few years ago. The fungus associated with the disease appears to have come from Europe and Asia. WNS has spread to the Ozarks in the last year or so and must be expected to cause significant mortality among bats that hibernate in caves. WNS has significantly increased the need for protecting cave-dwelling bat species. Tumbling Creek Cave is an extremely important habitat for bats.

Comment 6. The Tumbling Creek Cavesnail is known to exist only in Tumbling Creek Cave and in the karst groundwater system that connects the cave to springs on Big Creek and in downstream portions of Bear Cave Hollow. These lands are owned exclusively by Tom and Cathy Aley, TCCF, and ACE.

Comment 7. The population of the Tumbling Creek Cavesnail in Tumbling Creek Cave was about 15,000 in 1973 (Greenlee 1974). The current population is about 150. Causes for the decline identified in the Recovery Plan (McKenzie 2003) included deposition of sediment derived from eroding pastureland, and sewage from on-site sewage systems. A subsequently identified problem is predation by the invasive Ringed Crayfish (*Orconeactes neglectus neglectus*).

Comment 8. Tumbling Creek Cave is drained by 20 to 25 springs located along Big Creek and Bear Cave Hollow. The following are important elevations:

- The lowest elevation spring draining the cave is at 670.7 feet msl on Big Creek.
- All springs on Big Creek that drain the cave are inundated by lake water at elevations above 681.0 feet msl. Powerline Spring is at this elevation.
- The highest elevation spring draining the cave is at the natural entrance and is at an elevation of 722.1 feet msl.
- The elevation at which groundwater discharges from the Karst Window is 708.9 feet.
- USACE (2004) showed that the average difference in elevation between lake levels in Big Creek and at Bull Shoals dam was 0.31 feet.

Comment 9. Ringed Crayfish movement into Tumbling Creek Cave is at least enhanced, and perhaps largely due to water levels in the lake in excess of 670.7 feet msl. This is the elevation of the lowest spring that discharges water from Tumbling Creek Cave. The extent of crayfish invasion increases as lake elevations increase up to their maximum of 695 feet.

Comment 10. Capture and removal of the Ringed Crayfish began in June 2011. The program is continuing, and to date in excess of 1,250 crayfish have been captured and removed from the cave. The capture and removal has been funded by TCCF and the Missouri Department of Conservation (MDC). The annual cost is about \$10,000; the program needs to continue. The crayfish are reproducing in the cave and some gravid females have been captured and removed.

Comment 11. Critical Habitat for the Tumbling Creek Cavesnail was designated by the U.S. Fish and Wildlife Service (FWS) and published in the Federal Register for June 28, 2011. The designated Critical Habitat Area encompasses 25 acres and immediately borders ACE lands along Big Creek.

Comment 12. Based on Groundwater Trace TCC-04-01 mean groundwater flow rates for the first arrival of tracer dyes under conditions when lake levels were not inundating any of the springs were as follows; the tracing was conducted when the flow

of the cave stream at the weir in the Big Room was 3.85 cfs (mean annual flow based on 9 years of record is about 4.81 cfs):

- First Right Hand Passage in TCC to Karst Window. 1,250 ft. with first arrival about 90 minutes = 13.9 feet per minute. This is all within the Critical Habitat Area.
- Karst Window to Powerline Spring. 2,650 ft. with first arrival at 205 minutes = 12.9 feet per minute. Much of this is within the Critical Habitat Area.

Comment 13. Groundwater velocities are decreased anytime the lake level exceeds about 670.7 feet. Decreases in groundwater velocity substantially increase sediment deposition within designated Critical Habitat areas for the Cavesnail and reduce the ability of the water to flush sediment through the system. Sedimentation is identified in the Recovery Plan as one of the factors responsible for dramatic decreases in the Cavesnail population. A rule of thumb in sediment transport work is that the ability of water to transport sediment varies with the sixth power of the velocity. In simple terms, if the groundwater velocity is cut in half then 63/64th of the sediment being transported is deposited within the groundwater system. Impacts of this magnitude or greater occur within portions of the Critical Habitat area when lake levels on Bull Shoals are high.

Comment 14. Reallocation of five feet of storage in Bull Shoals Lake to increase downstream flows below the dam will increase lake elevations above 670 feet from an average of 28.4 days to 38.8 days per year. This will increase the adverse impacts that the operation of Bull Shoals Lake has on habitat for the Tumbling Creek Cavesnail.

Comment 15. Operation of the lake in such a manner such that Powerline Spring was never inundated must be evaluated. This spring is at an elevation of 681.0 feet (equivalent to a lake level measured at the dam of 680.7 feet). This approach would ensure minimization of sediment deposition in a major portion of the Critical Habitat Area. A companion, or perhaps alternate, strategy would be a permanently funded program that would ensure essentially no unnatural rates of erosion in the 5,773 acre recharge area for Tumbling Creek Cave.

Comment 16. When ACE management allows lake levels to exceed about 670.7 feet (670.4 feet measured at the dam) the ACE actions decrease the natural groundwater gradient. In the Critical Habitat Area owned by the TCCF the aquifer inhabited by the Cavesnail is confined by a massive chert bed and under moderate to high flow conditions functions as an artesian aquifer. Discharge from this confined aquifer within the Critical Habitat Area occurs from the Karst Window and, to a lesser degree, nearby springs. Especially at elevations greater than 681.0 feet (680.7 feet as measured at the dam) the high levels of the lake unnaturally divert water through the Karst Window and onto the property of the TCCF. ACE has no flowage easement permitting this diversion of water onto our property, and it is our view that this is an unlawful diversion of water which should be ended. Furthermore, this diversion significantly impacts one of the core purposes of the TCCF.

Thank you for your consideration.

References

Greenlee, R.E. 1974. Determination of the range of the Tumbling Creek Cavesnail. Missouri Speleology, 14(3), pp. 9-11.

McKenzie, Paul M. 2003. Tumbling Creek Cavesnail (*Antrobia culveri*) recovery plan. Region 3, U.S. Fish and Wildlife Service. 97p.

U.S. Army Corps of Engineers. 2004. Biological assessment for impacts to the Tumbling Creek Cavesnail (*Antrobia culveri*) Gray Bat (*Myotis grisescens*) and Indiana bat (*Myotis sodalis*) relative to the White River Minimum Flow Project. Little Rock, Arkansas District. 19p. + appendix.

Privacy Act of 1974, 5 U.S.C. § 552a

1	THE BULL SHOALS LAKE MASTER PLAN REVISION
2	AND ENVIRONMENTAL ASSESSMENT
3	
4	
5	U.S. ARMY CORPS OF ENGINEERS
6	LITTLE ROCK, DISTRICT
7	
8	
9	COMMENTS TAKEN AT THE FORSYTH PUBLIC HEARING
10	AUGUST 26 TH , 2014
11	
12	
13	COMMENTS
14	GIVEN ($1^{ m ST}$) Privacy Act of 1974. § 552a
14 15	GIVEN (1 ST) Provacy Act of 1974. Section Conversation With James Fisher.
	GIVEN (I)
15	GIVEN (I)
15 16	GIVEN (I)
15 16 17	GIVEN (I)
15 16 17 18	GIVEN (I)
15 16 17 18	CONVERSATION WITH JAMES FISHER.
15 16 17 18 19	CONVERSATION WITH JAMES FISHER. PATRICIA L. NORRIS, CCR
115 116 117 118 119 220	CONVERSATION WITH JAMES FISHER. PATRICIA L. NORRIS, CCR CERTIFIED COURT REPORTER
115 116 117 118 119 220 221	CONVERSATION WITH JAMES FISHER. PATRICIA L. NORRIS, CCR CERTIFIED COURT REPORTER 545 CR 846
115 116 117 118 119 220 221 222	CONVERSATION WITH JAMES FISHER. PATRICIA L. NORRIS, CCR CERTIFIED COURT REPORTER 545 CR 846 OMAHA, ARKANSAS 72662

1 This is the Forsyth, Missouri Corps of Engineer Hearing 2 August 26th, 2014 3 4 WHEREUPON, MR. JAMES FISHER: We are going to go on the record with 5 Privacy Act of 1974, 5 U.S.C. § 552a the K Dock Marina, Privacy Act of 1974, 5 U.S.C. § 552a 6 wacy Act of 1974, 5 U.S.C. § 552a my name is James Fisher, and I'm with the Office of Counsel for Little 8 Rock District of the U.S. Army Corps of Engineers. And you 9 were telling me a moment ago, before we went on the record, 10 that you are experiencing some flooding since the lake levels 11 were raised for the White River Minimum Flows? 12 Privacy Act of 1974, 5 U.S.C. § 552a Correct. Right. 13 14 MR. JAMES FISHER: Give us as much detail as possible 15 about what's going on. We're located at Privacy Act of 1974, 5 U.S.C. § 552a 16 Α If you head around that boat launch there's access around the bluff that 21 takes you around to the boat launch. This was raised, I would 22 say probably five years ago, due to the Minimum Flow Act and 23 they had raised the level up four (4) feet on that road to 24

accommodate us up to 659.

25

- 1 COURT REPORTER: You're going to have to speak
- 2 really loud, because it's really loud back here. The sound is
- 3 horrible.
- 4 MR. JAMES FISHER: The background noise.
- 5 A You bet, you bet. And, to accommodate it up to 659,
- 6 and that had been working for us just fine until this year
- 7 when the level suddenly jumped above 659, the minimum was then
- 8 set at 61, it then went to 62.
- 9 Q (MR. FISHER) 661 and 662?
- 10 A Right. At that point, access has now gone to the road
- 11 going around to the boat launch. If you will look at the way
- 12 those levels are set, that puts you right into the spring
- 13 coming up on early summer and that's when our boating activity
- 14 starts. And access to Bull Shoals on our end is fairly
- 15 limited with the high bluffs, so the K Dock area does get used
- 16 quite a bit for recreation. At this point, larger boats, even
- 17 smaller boats will call and want to know if the access road is
- 18 open going to the boat launch. And most of the time this
- 19 year it was not until late summer, it was finally, you know,
- 20 down low enough so we could use it so then people would have
- 21 to choose to go all the way to Forsyth. With the boats
- 22 possibly under the bridge at Forsyth or try to access at the
- 23 Beaver Creek Marina area. And that really took down a lot of
- 24 people that could have been spending money at our location
- 25 with the store and everything that we have, with our nightly
- 26 rentals that we offer at K Dock. People just have no choice.

- 1 They have to choose another access location. So I would just
- 2 like to get an answer from, if it's Arkansas Game and Fish or
- 3 who it is, on if this is going to be addressed, if we can get
- 4 our access back during these high water conditions. And, I
- 5 mean, technically you wouldn't call them high water
- 6 conditions. It sounds like the regular water levels have now
- 7 been increased on top of the minimums. That have taken us up
- 8 to the 662 range. This now puts us at eight (8) different
- 9 stages that I've tried to explain to people where normal is on
- 10 Bull Shoals Lake now, which is very confusing when I'm the
- 11 main source to go to for hundreds and hundreds of people on my
- 12 website and telephone. We're trying to explain all the months
- 13 change now during this and there will be different water
- 14 levels. And unfortunately we are now limited on access for
- 15 several of those months. We have a lot of months we are
- 16 limited now on use for our boat launch.
- 17 MR. JAMES FISHER: Let me just clarify. Now, when the
- 18 lake level is at 661 and 662, your ramp is completely
- 19 inundated, there's no way to launch your boat?
- 20 A No, well, you may have access coming down another road
- 21 to, up to maybe hold up to five vehicles, but it's really
- 22 almost impossible to turn around unless you're using nothing
- 23 more than maybe a seventeen (17) foot boat.
- 24 Q What would you like to see be done in order to correct
- 25 the situation?

- 1 A With the amount of rock there is, mainly this can be
- 2 brought back down the same way they raised it up years ago,
- 3 they scraped the rock off the hill and they raised this road
- 4 up. If we can get the road up above 662, that's still going
- 5 to create access coming around. There's plenty, in my
- 6 opinion, plenty of room. However, then at that point, this
- 7 road will now be above where the boat launch is. So we would
- 8 have to bring in some equipment and more concrete to raise
- 9 the ramp up the way it is. At this point right now, the
- 10 access point is leased to Taney County. I work with the
- 11 Privacy Act of 1974, 5 U.S.C. § 552a(b) , they have just done
- 12 a great job. They have helped us raise our level up to where
- 13 we can get in and out of K Dock now. They raised it up a
- 14 couple of years ago. The Corps' leased it to Taney County, I
- 15 know for five (5) years and I would also like to know, if
- 16 that's going to continue, to see if they're also going to be a
- 17 point of reference for me, if I need anything done or if any
- 18 of our boaters need something done down there.
- 19 Q Okay. And one other thing I think would be helpful to
- 20 us, if we could get some photographic documentation.
- 21 A Sure.
- 22 Q And showing visually what the situation is. I know the
- 23 water has probably come back down.
- 24 A Right. Right.

- 1 Q But, after the next high water event, if you would
- 2 photograph that and then show that the ramp is completely
- 3 inundated when it's at 661 and 662.
- 4 A Absolutely.
- 5 Q It would be very helpful and then we will look into this
- 6 and try to get you an answer as soon as possible.
- 7 A Right. Absolutely, that would be great. Like I said,
- 8 we've become pretty popular now, we're 9 miles from the
- 9 Branson Landing, Bass Pro is sending a lot of people down to
- 10 test drive boats and it's pretty main point for people that
- 11 have never seen Bull Shoals before coming out of Branson,
- 12 Missouri, you know, and being the closest spot. So,
- 13 hopefully we can get this addressed and I'll do everything I
- 14 can. I can get photos for you, whenever we start going up to
- 15 spring, not a problem.
- 16 Q Anything else you'd like to tell us this evening?
- 17 A I believe that should be all for now. I appreciate all
- 18 you guys' help. I have enjoyed it.
- MR. FISHER: All right. Thank you Privacy Act of 1974, 5 U.S.C. § 5522
- 20 A Thank you.

21

22 ************

23

24

25

26

1	
2	REPORTER CERTIFICATE
3	
4	I, Patricia L. Norris, Certified Court Reporter of and
5	for the States of Arkansas and Missouri, do hereby certify
6	that I was present and took down the verbatim statements of
7	Privacy Act of 1974, 5 U.S.C. § 552a and then same was transcribed by me into the
8	foregoing transcript, and
9	I FURTHER CERTIFY THAT same is a true and complete
10	record of what was stated, to the best of my ability.
11	I am not employee nor relative to any counsel or party
12	herein named, and I have no interest, personal or financial
13	in the outcome of these matters.
14	WITNESS MY HAND AND SEAL THIS 27^{th} , DAY OF AUGUST, 2014
15	
16	
17	Patricia Q. Norris, CCR
18	MO CCR #363
19	AR CCR #243
20	

1	THE BULL SHOALS LAKE MASTER PLAN REVISION
2	AND ENVIRONMENTAL ASSESSMENT
3	
4	
5	U.S. ARMY CORPS OF ENGINEERS
6	LITTLE ROCK, DISTRICT
7	
8	
9	COMMENTS TAKEN AT THE FLIPPIN PUBLIC HEARING
10	AUGUST 27 TH , 2014
11	
12	
13	COMMENTS
14	${ t GIVEN}$ (${ t 1}^{ST}$)
	COMMENTS.
17	
18	
19	PATRICIA L. NORRIS, CCR
20	CERTIFIED COURT REPORTER
21	545 CR 846
22	OMAHA, ARKANSAS 72662
23	(PH) 870-365-8923
24	(email) pat.norris1502@gmail.com
25	
26	

1 This is the Flippin, Arkansas Corps of Engineer Hearing

- 2 August 27th, 2014
- 3 WHEREUPON,
- 4 Privacy Act of 1974, 5 U.S.C. § 552a
- 5 COURT REPORTER: Okay, we'll get this going here.
- 6 Now, I'm going to put this on my face, this is my recorder,
- 7 and you talk and I will listen and repeat it, okay?
- 8 A Privacy Act of 1974, 5 U.S.C. § 552a Okay.
- 9 COURT REPORTER: Any questions?
- 10 A No.
- 11 COURT REPORTER: Okay. Go right ahead.
- 12 A Privacy Act of 1974, 5 USC. § 5522 Okay, my comments are, I would like to find
- 13 out why they closed Dam Site Park.
- 14 COURT REPORTER: Repeat that, please?
- 15 A The Dam Site Park. My daughter came last summer from
- 16 Wisconsin to visit us, and we had to drive clear to Peel,
- 17 which was the closest campground she found. Dam Site Park
- 18 was closed for three (3) years, and there's no reason why they
- 19 couldn't put it on the honor system. It doesn't get really
- 20 that much traffic, but it seems to work for the City park.
- 21 So, there's no reason, and then last year you came and the,
- 22 started clearing out everything, the equipment, we couldn't
- 23 use it, they destroyed it. The playground equipment, and
- 24 wooden partitions around the dumpsters, and the wooden things
- 25 around the restrooms they just came with a tractor with a claw
- 26 on it and just ripped it up and took it down. And, you know,

- 1 stuff like that, they're destroying my money. I just want to
- 2 know why. There's a lot of new, young people moving into
- 3 Bull Shoals, and they need someplace for their kids to go and
- 4 they totally destroyed the playground, they've got a slide
- 5 left. They took the swings down, they took the basketball
- 6 courts down and they just tossed them off, made 'em junk, so
- 7 they can't use 'em anymore. And the park caretaker's office,
- 8 they moved that out. They didn't destroy that, they moved it
- 9 out. And the flagpole there, they busted that up and anybody
- 10 that breaks up a flagpole, I don't think much of 'em. And,
- 11 you know, I would just like to know....if they're worried about
- 12 mowing it, if they would give me a lawnmower and some gas, I
- 13 would mow it for 'em. And then my son lives there and he
- 14 would mow it for 'em. There's several people around there
- 15 that would do it. We mow from the street over to the end of
- 16 the park that goes around, because we walk, there's six (6) or
- 17 eight (8) of us that walk our dogs over there, and we mow
- 18 over there so we don't have to wade through the weeds.
- 19 One of the park guys told me two years ago, that somebody
- 20 was coming in there and busting the campsite up. That was the
- 21 people they hired to mow the place. I watched 'em do it. And
- 22 as far as the boat ramp goes, they took all that out, and
- 23 yet they can afford to put a porta-potty down there for the
- 24 fishermen. And they don't get that many people using it. And
- 25 usually, when it's been down there for three (3) or four (4)
- 26 days, somebody tips it over. So, if they're trying to save

money, save it right there. And that's about all I have to 1 Thank you. 2 say. Mr. Fisher came over and visited with 3 WHEREUPON, told him virtually the same things stated on the record to me. 5 6 Privacy Act of 1974, 5 U.S.C. § 552a 7 MR. JAMES FISHER: My name is James Fisher, I'm with the 8 9 Office of Counsel for the Little Rock District of the United States Corps of Engineers. Today day's date is August 27th, 10 We have Privacy Act of 1974, 5 U.S.C. § 552a , Privacy Act of 1974, 5 U.S.C. § 552a 11 2014. would like to make a statement here tonight at the public workshop of the Bull 14 Shoals Master Plan Revision Public Comment Period. 15 you are free to make your comments. 16 17 Privacy Act of 1974, 5 U.S.C. § 552a The, my concerns specifically deal with going through and looking this 21 22 we aren't getting, you're really not telling us much about what they plan to do. 23 24 I am concerned over the fact that you have such issues as revising the water flow and use of water, on agriculture 25

- 1 premises, my concerns also deal with the fact that there is a
- 2 probability that you, that with future planning, that there
- 3 will be a permit system which we will not, as an individual,
- 4 not have much or any control over. We will lose our rights,
- 5 to a certain extent, our right of ownership. Our right to
- 6 use the land as we see fit.
- 7 I am concerned also with the amount of money that has
- 8 been spent on the unknown goals of this plan.
- 9 I'm pretty skeptical that the claim that the Master Plan
- 10 being thirty (30) years old is outdated, you haven't really,
- 11 after going through these explanations here, nobody has
- 12 provided me with any justification why the Master Plan is
- 13 outdated.
- MR. JAMES FISHER: So, you would like to see the current
- 15 Master Plan, basically stay in place, is that what I'm....
- 16 A I would like to see the projected plan, which I do not
- 17 believe that there isn't some form, working form of this new
- 18 Master Plan in place. I do not believe that is not the case.
- 19 I believe that there has been funding and there has been
- 20 planning and we're not seeing it and you guys are not
- 21 presenting it. That, I think, is conclusive with the
- 22 federal government, you have your own goals and ideas of
- 23 what's going to happen. We really have very little impact on
- 24 what you're going to do, but we would at least like to know a
- 25 little ahead of time, uh, what you are going to do.

- 1 You're asking for our input but you're not going telling
- 2 us what you're future plans are. I just do not believe that
- 3 those future plans have not already been partially or
- 4 completely developed.
- 5 Certainly, when you're talking about the water surface
- 6 projects and water zoning programs, I believe there is a lot
- 7 more in place than what you're telling us. Also, I'd just
- 8 kind of like to know the funding of how many employees are
- 9 involved in this. I notice we have a huge number of
- 10 employees here working for the Corps, so in some cases, it
- 11 seems like there are even Fish and Wildlife people here. Who
- 12 is paying for their salaries or are these people donating
- 13 their time?
- And, finally, just what is the budget and how come that
- 15 hasn't been presented? That would not be very difficult for
- 16 you guys to present that budget right here, and we would like
- 17 to know what that is.
- 18 I'm not completely opposed to, we can't change or prevent
- 19 some future growth, what I am concerned about is we being farm
- 20 owners or land owners losing a lot of specific rights without
- 21 having really enough input to prevent that. I've already
- 22 been on the losing end of this situation in another state and
- 23 so my reactions are based, not on what's going on here, but
- 24 from my previous encounters with state and federal government.
- 25 I haven't had much native input with the Corps of Engineers.
- 26 And, by the way, I used to be a Army person, I was a Major in

- 1 the U.S. Army for a number of years, so I don't have any
- 2 animosity, even though it may sound like it. I don't have any
- 3 animosity toward the Army of the Corps of Engineers. I know
- 4 that they are professional organizations. It's just, it would
- 5 be nice if we actually had what I feel is some, I guess the
- 6 magic word now is transparency.
- 7 MR. JAMES FISHER: Uh-huh.
- 8 A I would like to see more transparency about what is going
- 9 on. If they are doing that, I believe, honestly, you would
- 10 get more positive input, you would take away, perhaps my
- 11 unfounded fears about what can happen to us. I think that's
- 12 about enough.
- MR. JAMES FISHER: Privacy Act of 1974, 5 U.S.C. § 552a do you have anything else
- 14 that you would like to add?
- 15 A Well, I would just like to know further, ahead of time, I
- 16 would like, I guess, if you're talking about specifics, I
- 17 would like to know specifically the property I have, what
- 18 indeed restrictions could be put on that property. And we're
- 19 sitting up overlooking the lake, and our purpose of ownership
- 20 is, we're not high-intensity agriculture, but we do raise
- 21 goats and we will have some cattle there. We don't plan to
- 22 do any tillage of the land. We would like to further develop
- 23 some more ponds on the property, primarily to control erosion,
- 24 which is a problem on our property with the deep gullies that
- 25 are there. And I would say that that would be a positive

- 1 effect because you reduce, it would increase, at least the
- 2 water would not have the silt that is going into the lake now.
- 3 MR. JAMES FISHER: Okay. Let me ask you some specific
- 4 questions. You express a very very strong concern about the
- 5 transparency about this process. What would you like to see
- 6 to make it more open to the public? We feel like we have a
- 7 very transparent process.
- 8 A Well, I think you're trying, but when you ask specific
- 9 questions, we're not getting any specific answers. I mean,
- 10 why, and of course the other question, to me, is how much of
- 11 the funding, obviously, I find it unbelievable that you've
- 12 got all this going on that you haven't started to come up with
- 13 a Master Plan that's got to be started to be in place. If you
- 14 want, but you're telling us specifically, we want to do this,
- 15 what do you say? What's your input on that. In other words,
- 16 if you're talking about, we're going to come in and take,
- 17 require that you have water permits or drainage permits, and
- 18 we're going to require you to be issued these permits and
- 19 we're going to survey your land and determine what you can and
- 20 cannot do on your land. None of this has been discussed.
- 21 None of this, we have no idea exactly what you're planning to
- 22 do.
- MR. JAMES FISHER: Okay, the reason is that we don't
- 24 have a plan at this point. What we are doing is, we are
- 25 asking you and the other members of the public, to give us
- 26 your concerns, as you have tonight on the record. Any

- 1 comments you have, positive/negative, about the current status
- 2 of the lake and the way it's being managed, what you would
- 3 like to see changed, you'd have to the 30th of September to
- 4 submit comments and concerns in writing if you would like to
- 5 do that. Based upon all the information that we collect from
- 6 the public, then we will begin to develop a Draft Master Plan
- 7 Revision. And then we will re-present that to the public
- 8 next year.
- 9 A What if we don't, James, what if we don't like the Plan
- 10 that you develop? Do we have any rights to give input....
- MR. JAMES FISHER: You can make a comment then based upon
- 12 the Draft Plan, we will take those comments and make revisions
- 13 to that Draft Plan that won't be published at that point.
- 14 A Is this going to be in the Federal Register, or what?
- 15 MR. JAMES FISHER: Yes, we do advertise this, and....
- 16 A And here's my concern, James. I've been through this
- 17 rodeo before with the USDA. You can put these things in the
- 18 Federal Register, they decide, you have a little group that
- 19 decides what they're going to accept and what they're not
- 20 going to accept. It's almost like they're, well, I won't say
- 21 any names, but the point is they don't have to agree with what
- 22 people say and they can go ahead and do what they want to
- 23 because it's in the Federal Register. It doesn't mean that
- 24 anybody's comments are going to sway anybody at all. You have
- 25 a group of people that are unelected that are going to
- 26 determine what people can and can't do with their land. And

- 1 that feature bothers me more than anything else. A group of
- 2 people that are unelected, and in some cases actually I really
- 3 doubt whether they have high qualifications to even be doing
- 4 this, and they certainly have their own agenda that they are
- 5 following. And I have seen this over and over again, if you
- 6 pay attention to the Federal Register. It doesn't mean that
- 7 you guys are going to do this, but I mean, it has been a lot
- 8 of this, I honestly believe it's an abuse of the citizens the
- 9 way these programs get started and determined on how they are
- 10 going to do it. What I told you before with the Livestock
- 11 Identification Program is a classic example. Now, that
- 12 doesn't mean that's what you guys are going to do it, but my
- 13 fears are perhaps not justified, but they are certainly real
- 14 to me about that kind of thing.
- 15 MR. JAMES FISHER: I understand your fears but we want to
- 16 hear your concerns.
- 17 A Well, that's fine.
- 18 MR. JAMES FISHER: Also, put all of this in writing and
- 19 you have until the 30th of September.
- 20 A And I know a bunch of other people that would pretty much
- 21 agree with me and I've taken these forms (indicating several
- 22 forms in his hands).
- MR. JAMES FISHER: By all means.
- 24 A I appreciate your professionalism James.
- MR. JAMES FISHER: Well, thank you, sir.

- 1 A You present yourself very well, and so do you (to court
- 2 reporter), as good, I guess as far as an image goes of being
- 3 a good government employee, you're certainly do that.
- 4 MR. JAMES FISHER: It's all about the ears. We're here
- 5 to listen and we want to hear your concerns. And you've
- 6 expressed some very valid concerns and feel free to pass the
- 7 forms out and have your neighbors get back with us.
- 8 A Yes. And for me, the problems that we've got, we don't
- 9 have the information right now, as you said, sooner or later,
- 10 you're going to develop a Plan. And at that point in time, my
- 11 concern is all we're going to be able to do is to comment in
- 12 the Federal Register.
- MR. JAMES FISHER: No, we'll have a forum like this and I
- 14 believe on the time-line it says the summer of 2015, the Plan
- 15 and Draft will be on the web site and you can read it ahead of
- 16 time and you can come back here and tell us what you think
- 17 about it.
- 18 A You're going to have, you're truly going to have face-to-
- 19 face meetings?
- 20 MR. JAMES FISHER: Yes, sir. Just like this.
- 21 A Okay.
- MR. JAMES FISHER: I promise you, and I will be here and I
- 23 will be happy to talk to you then or listen to you then.
- 24 A James, you're not close to retirement yet?
- MR. JAMES FISHER: No, sir. I just turned 56.
- 26 A Hey, well I retired when I was 57, you can go now.

- 1 MR. JAMES FISHER: You're a farmer and a Veterinarian,
- 2 sounds like you still work.
- 3 A Well, I retired from something that I didn't want to do,
- 4 but you apparently like your job.
- 5 MR. JAMES FISHER: I do like my job. I do very much so,
- 6 and I do enjoy talking to folks like you.
- 7 Is there anything else you'd like to say while we're
- 8 still on the record?
- 9 A No. Other than, whether they're real, you guys may not
- 10 consider these concerns of mine real or not, but for me and
- 11 for quite a number of other people, they are real.
- 12 MR. JAMES FISHER: I understand.
- 13 A A lot of people don't, I'm a little bit more vocal, but a
- 14 lot of people that don't say anything. There's a lot of
- 15 people that come to these meetings that are angry about what's
- 16 going on. They don't trust you guys. They actually believe
- 17 this is nothing more than an extension of the Blue Ways
- 18 Program.
- 19 MR. JAMES FISHER: And it is not and this is a total
- 20 separate matter involving the future of Bull Shoals Lake.
- 21 What I encourage you to do, Privacy Act of 1974, 5 U.S.C. § 552a is walk around the
- 22 room and talk to the folks in uniform, Privacy Act of 1974, 5 U.S.C. § 552a
- ior
- 24 Bull Shoals Lake, and Procest Act of 1974,5050 any questions you have, they
- 25 will be more than happy to talk to you. And I'm happy to

- 1 listen, I'm primarily a listener, because those folks are a
- 2 lot smarter about the lake than I am.
- 3 A One of the questions is, okay, the program is thirty (30)
- 4 years old. Who initiated it, the other question I have is who
- 5 and where within this organization and who initiated this?
- 6 MR. JAMES FISHER: Ask Ms. Dana Coburn that question. She
- 7 should be able to answer that question specifically as to who
- 8 kicked off this process. If it was someone in our
- 9 organization she will know that. And Ms. Coburn is the lady
- 10 in the orange top over there.
- 11 A I'll go talk to her then. I appreciate your time.
- MR. JAMES FISHER: Oh, I appreciate you, sir, very much.
- 13

14

15

16

17

18

19

20

21

22

23

24

25

26

1	
2	REPORTER CERTIFICATE
3	
4	I, Patricia L. Norris, Certified Court Reporter of and
5	for the States of Arkansas and Missouri, do hereby certify
6	that I was present and took down the verbatim statements of
7	Privacy Act of 1974, 5 U.S.C. § 552a then same was transcribed by me into the
8	foregoing transcript, and
9	I FURTHER CERTIFY THAT same is a true and complete
LO	record of what was stated, to the best of my ability.
L1	I am not employee nor relative to any counsel or party
L2	herein named, and I have no interest, personal or financial
L3	in the outcome of these matters.
L4	WITNESS MY HAND AND SEAL THIS $29^{\rm th}$, DAY OF AUGUST, 2014
L5	
L6	
L7	Patricia L. Norris, ECR
L8	MO CCR #363
19	AR CCR #243
20	



Please use this form to respond to the following three questions that will be asked in this workshop. You may also use this form to provide additional comments about how you would like to see the Bull Shoals Lake Master Plan revised or on the issues that should be studied before a decision is made on Master Plan revisions.

Privacy Act of 1974, 5 U.S.C. § 552a

E-mail					
How would yo	Beauti				ist as it is
Boating present Walle Leasing	fishing the fish	ing Ve	beauty y imp	on tow cortant that 15	least important to you? rs of what is nt hecessary or now enjoyed
What changes	, if any, would	you like to se	e at the lake	? Clea	in up around
NO NO NOW GI	much	recreations car	ed for.	Lrol. as. TI	he Campgrounds
Comments r	may be submitted of Branch, Planning a	via mail, email, f and Environmen	ax or the project	website with at Rock District, P	tention to: Dana Coburn, Chief, O. Box 867, Little Rock, AR 72203.
			e: http://go.usa.g		
Written co	omments must be	oostmarked, e-n	nailed, faxed, or	otherwise subm	itted by September 30, 2014.
Age (optional)	18 – 29	30 – 40	41 – 50	51-64	65 and older



Please use this form to respond to the following three questions that will be asked in this workshop. You may also use this form to provide additional comments about how you would like to see the Bull Shoals Lake Master Plan revised or on the issues that should be studied before a decision is made on Master Plan revisions.

Your Na Address	ivacy	Act of	1974	1, 5 U	.S.C. § 552a
E-mail:					
DEVELOP DO NOT LE	CEDIV, UNC	KOUD (1) STNETE WIRL DEN	LELOFELS	LL THE OF	OR LESS, THE WAY 11 F COMMERCIAL PARK WHES, PLEAS INTO A CONDOLRES WATERERONT AND
11/03/ 11/11/0	Bull Shoals Lake RTANT & WI DS, QUIET	IEC QUAL	ortant to you	? What is the	least important to you?
LEAST /M/	PORTANT: PO	UBLIC ACC	ESS AREK	5	
What change "(NGRR: CREATE	116 /1/2	you like to s	ee at the lake	NO NEED	FORTHE NOISE THE
REGULAT	mments on the ONTROL AS TIONS, BUT NSURE W PUNK IN	NEWTION NEKANS	DED NBOVE DE BOES DADIE	NOT.	nat should be studied: PLADS NOUSE TES 10 VIEW REVIE
Comments Environmenta	Branch, Planning	and Environmen	ital, USACE, Little	t website with a e Rock District, P esterPlan@usace	ttention to: Dana Coburn, Chief, .O. Box 867, Little Rock, AR 72203.
		Website	: http://go.usa.	gov/5hGF	
Written co	omments must be	postmarked, e-n	nailed, faxed, or	otherwise subm	itted by September 30, 2014.
Age optional)	18 – 29	30 – 40	41-50	51-64	65 and older



Please use this form to respond to the following three questions that will be asked in this workshop. You may also use this form to provide additional comments about how you would like to see the Bull Shoals Lake Master Plan revised or on the issues that should be studied before a decision is made on Master Plan revisions.

Address	ivacy F	ACT OF	1974,	5 U.S	o.C. § 552a
Address					
E-mail:					
How would y	ou like to see B	ıll Shoals Lak	e in 20 years	?	
What about I	Bull Shoals Lake	is most impo	rtant to you?	What is the I	east important to you?
4					
What change	es, if any, would He Disabl	you like to se	ee at the lake?	more To THICK	CONSIDERATION DOCKS
Additional co	omments on the	Master Plan I	Revision or ab	out issues th	at should be studied:
	al Branch, Planning	and Environmen 1) 324-5605, Em	ital, USACE, Little ail: <u>CESWL-BSMa</u>	Rock District, PasterPlan@usace	tention to: Dana Coburn, Chief, O. Box 867, Little Rock, AR 72203.
Mritton	comments must be		e: http://go.usa.g		itted by September 30, 2014.
vviitten	comments must be	postiliarked, e-i	nuneu, raxeu, Or	other wise subili	inco by september 30, 2014.
Age (optional)	18-29	30 – 40	41-50	51 – 64	65 and older



Please use this form to respond to the following three questions that will be asked in this workshop. You may also use this form to provide additional comments about how you would like to see the Bull Shoals Lake Master Plan revised or on the issues that should be studied before a decision is made on Master Plan revisions.

Feel free Private	vacy A	ct of	1974	5 U	S.C. §	552a
Your N	vacy i		1011		J. J. J.	302a
Addres						
E-mail:						
police.	3					
	u like to see Bu					
T 0'+	hope +	nat it	retains	its na	tural loo	R. The
quality	of the	water	nceds I	o be r	naintained	•
What about Bu	ull Shoals Lake	is most impo	rtant to you?	What is the I	east important to	you?
	The state of the s					
#1-Ma	intain qu	ality of	Water	and na	tural los	ok.
less+-	Danylon	L Keen	comme	eial or	high end	resorts et
Trasi :	second.				1	
What changes	, if any, would	you like to se	e at the lake	?		
Allo	w dock	owners	to driv	e ATU	vehicles	to dock
if they	stay on	the al	loted +	rail per	mit area	
	0	775,513	15.71	77	A D Vale 3 A	2414
					at should be stud	ied:
	fishery.		hab		~ stable	lake
lovel	during of		awn pe			1
-	3	Tranky			1 days	7
AL COMP						
	And the second s	Committee of the commit			tention to: Dana Cob .O. Box 867, Little Roo	
Elivirolinielitai				sterPlan@usace		, / /
		Website	: http://go.usa.	gov/5hGF		
Written co	omments must be	postmarked, e-n	nailed, faxed, or	otherwise subm	itted by September 3	0, 2014.
*						
Age	18 – 29	30 - 40	41-50	51 – 64	65 and older	
(optional)		0	0			



Please use this form to respond to the following three questions that will be asked in this workshop. You may also use this form to provide additional comments about how you would like to see the Bull Shoals Lake Master Plan revised or on the issues that should be studied before a decision is made on Master Plan revisions.

reel free to take un	extra joint and send it	1 6 4		110	0 0 550	
Your Na	vacv A	ct of 1	9/4.	b U.S	.C. § 552	a
Addres			,		3 3 3 -	
Addres						
E-mail:						
			20.00	n	en AS TO	DAY
How would yo	u like to see Bul	Shoals Lake	in 20 years?			
on CLEA	NELS N	OT OVE	Toruca	-IED AS	BOAT DOUG	5
	IAKES	Arue. A	TO DE	0 516	17-14-1	
- Resi	onis	0 51.0	uu 4 P	DIALIA	FLOATING	
- Hu	Arens Are		MILLERT	MAN + NAN	ces NO WAYE	Zones
FA	COMMAN CO	PUE IN				
What about B	ull Shoals Lake i	s most impor	tant to you? \	What is the le	ast important to you	
	NE WAT	en, p	PUENT	Lings	-1C, MINIM	
HARGE	E					
				0		_
What change	s, if any, would y	ou like to see	at the lake?	MECH	ASED WID	0
1111111111111	114 06 1	FIFE	+UFL .	AT SET	EWS I FINT	21
END W	BEING THE"	Dumping	" Alex	POL WIS	Theth LAK	
ALS THEY	WINTAIN	More us	EU PUTEM	ICT LEVE	105	
Additional co	mments on the I	Master Plan R	evision or ab	out issues tha	t should be studied:	
T E	te hiplans	LUSE A	he" up	SISTERS	CLERK SHO	45
De	TLAILO.	0 10	MARCHINA	en mely	SENSITION	
TH	tere is 19	a man	MR LAK	e ACCES	STOIT.	_
						CL t - C
Comments	s may be submitted	via mail, email, fa	ax or the project	website with at	ention to: Dana Coburn,	Cnier,
Environment	al Branch, Planning a	and Environment	tal, USACE, Little	ROCK DISTRICT, P.	O. BOX 867, LITTLE NOCK, A	172203.
	Fax: (501		il: CESWL-BSMa		attity.iiii	
			: http://go.usa.g			N4.4
Written	comments must be	postmarked, e-n	nailed, faxed, or	otherwise subm	tted by September 30, 20	114.
Age	18 – 29	30 – 40	41 – 50	51-64	65 and older	
(optional)					A	



Please use this form to respond to the following three questions that will be asked in this workshop. You may also use this form to provide additional comments about how you would like to see the Bull Shoals Lake Master Plan revised or on the issues that should be studied before a decision is made on Master Plan revisions.

Your Priv	acy A	ct of '	1974	, 5 U.S	S.C. § 552a
E-mail					
How would you	like to see Bu	ıll Shoals Lak	e in 20 year	's?	
What about Bull	Shoals Lake	is most impo	rtant to you	? What is the I	east important to you?
What changes, i	f any, would	you like to se	e at the lak	e?	
					at should be studied:
BeTTER	Access	To BONT	Docks	FOR DISAL	led of ElderLy
Environmental B	ranch, Planning a Fax: (501	and Environmen) 324-5605, Ema Website	tal, USACE, Lit ail: <u>CESWL-BSM</u> : http://go.us	tle Rock District, P. MasterPlan@usace a.gov/5hGF	tention to: Dana Coburn, Chief, O. Box 867, Little Rock, AR 72203army.mil
Age (optional)	18 – 29	30 – 40	41 – 50	51 – 64	65 and older



Please use this form to respond to the following three questions that will be asked in this workshop. You may also use this form to provide additional comments about how you would like to see the Bull Shoals Lake Master Plan revised or on the issues that should

be studied before a de	ecision is made on N	Naster Plan revisio	nns.			
Feel free t Dr	Jacy A	Act of	1974	511	.S.C. § :	552a
Your Na	vacy /	tot of	1017	, 00	.0.0.3	302 a
Address						
113.545						
E-mail:						
E-man.				1		χ.,
How would you	like to see Bu	II Shoals Lake	in 20 years?	185	S POILUTIO	08 -
NON	lore,	POINA	to do	CKS	1 140	· +
NOC	1 N.e, 17	VING	FN Th	Sille	ate > - VVI	101
The The	PALL	icol	talle talka	MOR	e TauxchAN	9 nauss
IN Place	Slike	Id Hwy.	ecti t	OV Mas	by W-SMat	boate
THE PARTY BUILDING	Il Chaple I ako	is most impor	tant to you?	What is the l	east important to yo	ou?
wnat about Bu	II SHOAIS LAKE	is most impor	tant to you:	ac is the i		
FISHIX	V9 FOR	Eatio	26/60	Talko	Fish	
VISTIN	8 W1+1	5 Frie	NOS FO	soula	tives in	
the p	OAKS					
floor F) unt	11 5K	LA ING	- HA	FM'83	
(real)	1	111-4	- John Jako	Mar	+ hetter	
What changes,	if any, would	you like to se	The bo	NK E	ShorMano	
MANUEL	1 10 cul N	Chine -	+ MIMO	ority's	do this ke	ra Fox
Food	nather.	ThoN F	=UNITH	ey ofte	H gat Stuck	18the Aro.
Additional com	ments on the	Master Plan R	evision or ab	out issues th	at should be studie	
tuth	o last	4 400	ins It	10 Ua 5	ext the POL	/UT/OH
Drobek	get 1	OX/W	1 Nico	I bulle	re The Co	of has
Mote	06/00	JT + D	etter of	BUR	tax They	al
	-101	ro N Me	Maic	OYUNG	LIOF INDA	
Q NY O No	nay he submitted	via mail email f	ax or the project	website with a	ttention to: Dana Coburn	n, Chief,
Environmental	Branch, Planning	and Environmen	tal, USACE, Little	Rock District, P	O. Box 867, Little Rock,	AR 72203.
	Fax: (501	1) 324-5605, Ema	ail: CESWL-BSMa	sterPlan@usac	e.army.mil	
			e: http://go.usa.g			
Written co	omments must be	postmarked, e-n	nailed, faxed, or	otherwise subn	nitted by September 30,	2014.
	40 20	20 40	41 – 50	51 – 64	65 and older	
Age (optional)	18 – 29	30 – 40	41-30	04	X 83	Bas
(Optional)					15 years as	Part Col
					15 Jears as	100,000



Please use this form to respond to the following three questions that will be asked in this workshop. You may also use this form to provide additional comments about how you would like to see the Bull Shoals Lake Master Plan revised or on the issues that should be studied before a decision is made on Master Plan revisions.

THE RESERVE AND THE PARTY OF TH	vacy A	ct of	1974	, 5 U.S	S.C. § 552a
Address					
E-mail:					
How would yo	u like to see Bu	II Shoals Lak	e in 20 years	?	
The neod	water of	vert ,	is the	about	ingostact, we unter genty"
What about Bu	ull Shoals Lake	is most impo	rtant to you?	What is the I	east important to you?
That of Liv refire /miter	S. MAS	at cubi	the take wo full the bu	time we described	I Am thinking the my wife the Lybo by peration ofhat
	ACCESS				Landounces
Additional con	nments on the I	Master Plan F	Revision or at	oout issues th	at should be studied:
15504 Tree	a graso	-	its now	/	be howested
	Branch, Planning a	nd Environmen) 324-5605, Em	tal, USACE, Little ail: <u>CESWL-BSM</u>	e Rock District, P. asterPlan@usace	tention to: Dana Coburn, Chief, O. Box 867, Little Rock, AR 72203.
Written co	omments must be p		e: http://go.usa. nailed, faxed, or		itted by September 30, 2014.
Age (optional)	18 - 29	30 – 40	41-50	51-64	65 and older



Please use this form to respond to the following three questions that will be asked in this workshop. You may also use this form to provide additional comments about how you would like to see the Bull Shoals Lake Master Plan revised or on the issues that should be studied before a decision is made on Master Plan revisions.

Yo Priva Ad E-r	acy Ac	t of 19	974, 5	5 U.S.	C. § 552a	а
	ou like to see Bu		E THE	PRIST	ACT. WILDER	2 Lless
MOST SURR TRASFI TUST LEAST RESTAU	Sull Shoals Lake IMPORTO C MOKE FLOATING IMPORTO IMPORTO IMPORTO S, if any, would	A CON	PARSEL CAKE OR PON	POPU E MILLI PISALIA HIZED D	REAL - PLESE	5 i
Additional co CHANGA MANAGA RAPID NEXTO	E 15 121	JEUIVARS JEE IS	LE, Il	out issues that		2
	al Branch, Planning a	and Environmen) 324-5605, Em a	tal, USACE, Little	Rock District, P.0 asterPlan@usace.	ention to: Dana Coburn, Cl D. Box 867, Little Rock, AR army.mil	
Written	comments must be				tted by September 30, 201	4,
Age	18-29	30 – 40	41-50	51-64	65 and older	



Please use this form to respond to the following three questions that will be asked in this workshop. You may also use this form to provide additional comments about how you would like to see the Bull Shoals Lake Master Plan revised or on the issues that should be studied before a decision is made on Master Plan revisions.

Your N. Dr	vacv A	Act of	1974	. 5 U.	S.C. § 55	2a
Addres						
E-mail:						
Change	Du like to see Bu Deagle a M. Fall &	Knowth	nation mistor		of to Nappen	Kar
					east important to you?	
					moud here-	- 0
	sert from			Dens	place it he	2263
	excte,		1+ Loon	The same	of their are	
	VORIAL A				perfect und o	1.2
				neve a		7.4
Take DI	a perte	Ed Hart	- oct-u	12-4-4	Jake-	
	s, if any, would					es-
The second secon					Camparany	<u> </u>
	111			- 1	DEC Motion	ST
1	- 00 csp				J	20
					at should be studied:	
	Keep the				ont les mo	and
Mundes	7 People	g. 0	ate h.	ow te	lake Tho	Pu
Del 7	7					
9-11-11-11						
	7				tention to: Dana Coburn, Chi O. Box 867, Little Rock, AR 7	
Liivii Oiliileilta	SCHOOL STREET,			sterPlan@usace		2203.
		* Company	e: http://go.usa.			
Mritton	commonts must be		en archive and an entered		itted by September 30, 2014	
vvritten c	diffinents must be	postmarked, e-r	naneu, raxeu, or	otherwise subm	itted by september 50, 2014	,
Age	18 – 29	30 – 40	41 – 50	51 – 64	65 and older	
(optional)		30 40				
1-1						



Please use this form to respond to the following three questions that will be asked in this workshop. You may also use this form to provide additional comments about how you would like to see the Bull Shoals Lake Master Plan revised or on the issues that should be studied before a decision is made on Master Plan revisions.

Your Name (o	O J Co OSACE at the addresses below.				
Address Privacy	Act of	1974,	5 U.S.0	C. § 552a	

	Marine Control of the	e The pe	OPLE) T	A	usl Like it is No en, it is more e No threats e area
we In	Bull Shoals La ST IMPORT People	+	011	ou? What is the eve is st hunt c	ne least important to you? I'll Freedom for without choking
There	is NO L	east imp	PORTANT	Tome	
Sense T Arkansa Arkansa Arkansa Arkansa Arkansa Arkansa Arkansa Arkansa Arkansa Arkansa Arkansa Arkansa Arkansa Arkansa Arkansa Arkansa Arkansa Arkansa Arkansa Arkansa Arkansa Arkansa Arkansa Arkansa Arkansa Arkansa Arkansa Arkansa Arkansa Arkansa Arkansa Arkansa Arkansa Arkansa Arkansa Arkansa Arkansa Arkansa Arkansa Arkansa Arkansa Arkansa Arkansa Arkansa Arkansa Arkansa Arkansa Arkansa Arkansa Arkansa Arkansa Arkansa Arkansa Arkansa Arkansa Arkansa Arkansa Arkansa Arkansa Arkansa Arkansa Arkansa Arkansa Arkansa Arkansa Arkansa Arkansa Arkansa Arkansa Arkansa Arkansa Arkansa Arkansa Arkansa Arkansa Arkansa Arkansa Arkansa Arkansa Arkansa Arkansa Arkansa Arkansa Arkansa Arkansa Arkansa Arkansa Arkansa Arkansa Arkansa Arkansa Arkansa Arkansa Arkansa Arkansa Arkansa Arkansa Arkansa Arkansa Arkansa Arkansa Arkansa Arkansa Arkansa Arkansa Arkansa Arkansa Arkansa Arkansa Arkansa Arkansa Arkansa Arkansa Arkansa Arkansa Arkansa Arkansa Arkansa Arkansa Arkansa Arkansa Arkansa Arkansa Arkansa Arkansa Arkansa Arkansa Arkansa Arkansa Arkansa Arkansa Arkansa Arkansa Arkansa Arkansa Arkansa Arkansa Arkansa Arkansa Arkansa Arkansa Arkansa Arkansa Arkansa Arkansa Arkansa Arkansa Arkansa Arkansa Arkansa Arkansa Arkansa Arkansa Arkansa Arkansa Arkansa Arkansa Arkansa Arkansa Arkansa Arkansa Arkansa Arkansa Arkansa Arkansa Arkansa Arkansa Arkansa Arkansa Arkansa Arkansa Arkansa Arkansa Arkansa Arkansa Arkansa Arkansa Arkansa Arkansa Arkansa Arkansa Arkansa Arkansa Arkansa Arkansa Arkansa Arkansa Arkansa Arkansa Arkansa Arkansa Arkansa Arkansa Arkansa Arkansa Arkansa Arkansa Arkansa Arkansa Arkansa Arkansa Arkansa Arkansa Arkansa Arkansa Arkansa Arkansa Arkansa Arkansa Arkansa Arkansa Arkansa Arkansa Arkansa Arkansa Arkansa Arkansa Arkansa Arkansa Arkansa Arkansa Arkansa Arkansa Arkansa Arkansa Arkansa Arkansa Arkansa Arkansa Arkansa Arkansa A Arkansa Arkansa Arkansa Arkansa Arkansa Arkansa Arkansa Arkansa Arkansa Arkansa Arkansa Arkansa A Arkansa A A A A A A A A A A A A A A A A A A A	mments on the udys are he white to he white to he hould be hould be may be submitted Branch, Planning	Master Plan Very o iver BLU ish want os of eng a big r via mail, email, and Environment	Revision or a NE Sided NE Sided NE WAY W STAKE C NEEVS W ed Flag fax or the project	bout issues to your way there she ver 792 HANTS TO All it website with a	Inke over our Lake. The people Attention to: Dana Coburn, Chief.
		Website	o http://go use	151 53	C-attity.till
Written co	mments must be	postmarked, e-r	nailed, faxed, or	otherwise subm	nitted by September 30, 2014.



Please use this form to respond to the following three questions that will be asked in this workshop. You may also use this form to provide additional comments about how you would like to see the Bull Shoals Lake Master Plan revised or on the issues that should be studied before a decision is made on Master Plan revisions.

Your Pri	vacv A	ct of	1974	5 U.	S.C. § 552a
Addre	racy r				0.01 3 0024
E-mail					
			11 (0)		
	ou like to see B		7		L.
- Imp	rove the La	unching 1	Romp at H	wy K Dow	K
2 he-ope	N MOOSES	Bend Comy	Ding area		
What about B	Bull Shoals Lake	is most impo	ortant to you?	What is the	least important to you?
1. Fishing a	+ recreation E	sort use			
2. Water	quality! U	le are do	ON STream	from Silvi	er Sollar City, Branson
Please 1	Leep the Pre	ssure on +	o insure	everone for	lets flushed every days
1. Mace	Conversial o	Levalopmen	T NEAR GO	verment L	end
2.					
What changes	s, if any, would	you like to se	ee at the lake	? See #	142.
Additional con	mments on the	Master Plan I	Revision or al	bout issues th	nat should be studied:
				APPE WILLIAM	
Very	happy with	what is	NOW IN	places	
	l Branch, Planning	and Environmen	tal, USACE, Little	e Rock District, P	ttention to: Dana Coburn, Chief, .O. Box 867, Little Rock, AR 72203.
	Fax: (50)			asterPlan@usace	e.army.mil
Written	omments must be		e: http://go.usa.		nitted by September 30, 2014.
willen C	omments must be	postmarked, e-r	naneu, raxeu, or	otherwise subm	nitted by September 30, 2014.
Age	18 – 29	30 - 40	41 – 50	51-64	65 and older
(optional)					\otimes



Please use this form to respond to the following three questions that will be asked in this workshop. You may also use this form to provide additional comments about how you would like to see the Bull Shoals Lake Master Plan revised or on the issues that should be studied before a decision is made on Master Plan revisions.

Feel free to take and	extra form and send	of of	her 30 2014 to U	ISACE at the addre	S.C. § 552a
Your	acy A		1974,	5 U.S	5.C. 8 552a
Addre					
E-ma					
					L GROWTH - TS
What about Bu	III Shoals Lake	is most impo	rtant to you?	What is the l	east important to you?
MOSTI	MPORTANT	! QUALIT	TY OF WE	ATER	
7,7007	11000700		BOAT TRE		
What changes,	, if any, would	you like to se	e at the lake?	FOR PR	ESTRICTION ON WATE DOCK OWNERS
Additional com	nments on the	Master Plan R	tevision or ab	out issues th	at should be studied:
					PRIVATEDOCK
	UNERS!		THE HIL		HAVING TROUBLE
Comments n Environmental	Branch, Planning	and Environmen) 324-5605, Em a	tal, USACE, Little ail: <u>CESWL-BSM</u> a	Rock District, PasterPlan@usace	tention to: Dana Coburn, Chief, O. Box 867, Little Rock, AR 72203. e.army.mil
			: http://go.usa.g		
Written co	omments must be	postmarked, e-n	nailed, faxed, or	otherwise subm	itted by September 30, 2014.
Age	18 - 29	30 – 40	41 – 50	51 – 64	65 and older
(optional)					



Please use this form to respond to the following three questions that will be asked in this workshop. You may also use this form to provide additional comments about how you would like to see the Bull Shoals Lake Master Plan revised or on the issues that should be studied before a decision is made on Master Plan revisions.

Your N	vacy A	Ct of '	1974,	5 U.S	s.C. § 552a
Addre					
E-mail					
V	ou like to see Bu ou put in Place Mura				mps with broken
What about B	ull Shoals Lake e most in he least i	is most impo	rtant to you? I is te n't know	What is the I	east important to you?
	s, if any, would		e at the lake?	Parks	removed of the
Additional co		Master Plan F Aurol		out issues th	at should be studied:
	l Branch, Planning	and Environmen) 324-5605, Em a		Rock District, PasterPlan@usace	tention to: Dana Coburn, Chief, O. Box 867, Little Rock, AR 72203 :.army.mil
Written o	comments must be				itted by September 30, 2014.
Age (optional)	18 – 29	30 – 40	41-50	51-64	65 and older



Please use this form to respond to the following three questions that will be asked in this workshop. You may also use this form to provide additional comments about how you would like to see the Bull Shoals Lake Master Plan revised or on the issues that should be studied before a decision is made on Master Plan revisions.

vacy Act of 1974, 5 U.S.C. § 552a Addres E-mail: How would you like to see Bull Shoals Lake in 20 years? What about Bull Shoals Lake is most important to you? What is the least important to you? ___ What changes, if any, would you like to see at the lake?_____ Additional comments on the Master Plan Revision or about issues that should be studied: Comments may be submitted via mail, email, fax or the project website with attention to: Dana Coburn, Chief, Environmental Branch, Planning and Environmental, USACE, Little Rock District, P.O. Box 867, Little Rock, AR 72203. Fax: (501) 324-5605, Email: CESWL-BSMasterPlan@usace.army.mil Website: http://go.usa.gov/5hGF Written comments must be postmarked, e-mailed, faxed, or otherwise submitted by September 30, 2014. 65 and older 51 - 6441 - 5030 - 40Age (optional)



Please use this form to respond to the following three questions that will be asked in this workshop. You may also use this form to provide additional comments about how you would like to see the Bull Shoals Lake Master Plan revised or on the issues that should be studied before a decision is made on Master Plan revisions.

Your Na Pri				5 U.S.	C. § 552a
Address	. a. c ,	. .	,		0.300
ANY AND AND					
E-mail:					
How would you	ı like to see Bu	II Shoals Lake	e in 20 years?		
	further		ment		
- N	more o	Durer bi	pats than	are ore	sent now-orless
- more	wild life	olfish.	7 7 7 7 7 7 7 7 7 7 7 7 7 7 7 7 7 7 7 7		THE LANGE KING
		1			
What about Bu	Il Shoals Lake	is most impor	rtant to you?	What is the lea	est important to you?
	developm				
Quiet					
- Wolel					
What changes,	if any, would	you like to se	e at the lake?		
Areo	is with	no mot	orized	o boats	
Bette	er fishin	9:	-a Orane	-+.1	
	ing trails				
Additional com	ments on the	Master Plan F	Revision or ab	out issues that	t should be studied:
How t	o encoura	190 1855	MOTOFFE	ed activ	. 7 9
Kaya	k trai	1 ' &			
Comments n	may be submitted	via mail, email, f	ax or the project	website with atte	ention to: Dana Coburn, Chief,
Environmental	Branch, Planning	and Environmen	tal, USACE, Little	sterPlan@usace.a	D. Box 867, Little Rock, AR 72203.
	Fax. (50)		e: http://go.usa.g		
Written co	omments must be				ted by September 30, 2014.
Age	18 – 29	30 – 40	41 – 50	51 - 64	65 and older
(optional)				0	



Please use this form to respond to the following three questions that will be asked in this workshop. You may also use this form to provide additional comments about how you would like to see the Bull Shoals Lake Master Plan revised or on the issues that should

be studied before a decision is made on Master Plan revisions. form and send it back by September 30, 2014, to USACE at the addresses below. vacy Act of 1974, 5 U.S.C. § 552a Your Addr E-ma How would you like to see Bull Shoals Lake in 20 years? CONSCRUTTION What about Bull Shoals Lake is most important to you? What is the least important to you? _ DEVELOPE MENT What changes, if any, would you like to see at the lake?_ CONSORVATION AREAS Additional comments on the Master Plan Revision or about issues that should be studied: Comments may be submitted via mail, email, fax or the project website with attention to: Dana Coburn, Chief, Environmental Branch, Planning and Environmental, USACE, Little Rock District, P.O. Box 867, Little Rock, AR 72203. Fax: (501) 324-5605, Email: CESWL-BSMasterPlan@usace.army.mil Website: http://go.usa.gov/5hGF Written comments must be postmarked, e-mailed, faxed, or otherwise submitted by September 30, 2014. 65 and older 51 - 6441 - 5030 - 4018 - 29Age (optional)



Please use this form to respond to the following three questions that will be asked in this workshop. You may also use this form to provide additional comments about how you would like to see the Bull Shoals Lake Master Plan revised or on the issues that should be studied before a decision is made on Master Plan revisions.

Your N. Pri	vacy A	ct of	1974,	5 U.S	S.C. § 552a
E-mail:					
How would you hattle Co	u like to see Bu	il Shoals Lak	e in 20 years tocked /	Jeth fish	e as is mall a
What about Bu	ull Shoals Lake a lot ag				east important to you?
What changes	Better Contri on shore	of Camp	e at the lake?	Attour or shore,	Better Contor over
Additional con	nments on the	Master Plan I	Revision or ab	out issues th	at should be studied:
	Branch, Planning	and Environmen		Rock District, P.	tention to: Dana Coburn, Chief, O. Box 867, Little Rock, AR 72203.
Muittan	ammants must be		http://go.usa.g		itted by September 30, 2014
written co	omments must be	postmarked, e-r	папец, тахец, ог	otnerwise subm	itted by September 30, 2014.
Age (optional)	18 – 29	30 – 40	41 – 50	51 - 64	65 and older



Please use this form to respond to the following three questions that will be asked in this workshop. You may also use this form to provide additional comments about how you would like to see the Bull Shoals Lake Master Plan revised or on the issues that should be studied before a decision is made on Master Plan revisions.

Your Nai	ıvacy <i>F</i>	Act of	19/4,	5 U.S	S.C. § 552a	a
E-mail:						
~	u like to see Bu	ezas			our seminar.	
than ever as a long to the Man and Man Changes	orld to go the world er to have fisherense y describer	hools fa becomes virilal v, I would you like to se	more usl remote yn Luous oz e at the lake?	one of some of some of the fores	east important to you? my favority place more important places to go. y how ky shorelis t, throw a strol house at hury act at should be studied:	
Environmental	Branch, Planning a Fax: (501	and Environmen) 324-5605, Ema Website	tal, USACE, Little ail: CESWL-BSMa e: http://go.usa.g	Rock District, P. sterPlan@usace gov/5hGF	tention to: Dana Coburn, Chie O. Box 867, Little Rock, AR 72 army.mil tted by September 30, 2014.	203.
Age (optional)	18 – 29	30-40	41-50	51-64	65 and older	



Please use this form to respond to the following three questions that will be asked in this workshop. You may also use this form to provide additional comments about how you would like to see the Bull Shoals Lake Master Plan revised or on the issues that should be studied before a decision is made on Master Plan revisions.

Your N Priv	vacy A	ct of	1974,	5 U.S	S.C. §	552a
E-mail						
	u like to see Bu		e in 20 years	Bo 4	TO 16	PÉ ON
What about Bu	Ill Shoals Lake		ACCE		east importan	
LEST IN THEY	LEAVE	TRAS	MITIVE	LAND A		ING PUBL
What changes	if any, would	you like to se	e at the lake	PRIM	TIVE	BOAT RAI
Additional con	nments on the			out issues th		tudied:
BOST	SS FOR	DISAT TRA	BLED AUS	PERSO	n/s P	ARKING,
	may be submitted Branch, Planning a Fax: (501	and Environmen) 324-5605, Em a	tal, USACE, Little ail: CESWL-BSMa	Rock District, PasterPlan@usace	O. Box 867, Little	
Written co	omments must be		e: http://go.usa.g nailed, faxed, or		itted by Septemb	per 30, 2014.
Age (optional)	18 – 29	30 – 40	41 – 50	51-64	65 and older	



Please use this form to respond to the following three questions that will be asked in this workshop. You may also use this form to provide additional comments about how you would like to see the Bull Shoals Lake Master Plan revised or on the issues that should be studied before a decision is made on Master Plan revisions.

The second second second	vacy <i>P</i>				
Address					
E-mail:					
How would vo	u like to see Ri	ull Shoals Lak	e in 20 years	cont	inue practicia
	ge ment				and wildlife
Limit	the t	Huge H	ouse Boz	ets a	nd designate
What about Ri	ull Shoals Lake	is most impo	ertant to you?	What is the I	east important to you? Ele
the C	lean Tun	ter is	the mo	st impo	ortant with
	devel				Shore Lines
1 +	1 4	+ /			c al * a. II -
1000	1 1- 2-17	2-11-14		Va A lat	0 -/ [//
Least	Importe	2nd - (H)	gh-power	sed rect	nake use of.
Least	Import	and - (H)	gh-power	red recr	nake use of.
			1	A	
What changes	if any, would	you like to se	1	A	
What changes	, if any, would	you like to se	1	A	
What changes	, if any, would Fe 5 And	you like to se	e at the lake?	Areas	of fish and
What changes	, if any, would Fe 5 And	you like to se	e at the lake?	Areas	
What changes	, if any, would Fe 5 And	you like to se	e at the lake?	Areas	of Fish and at should be studied:
What changes Wild li Additional con	, if any, would Fe 5 And	you like to se to ayye Master Plan F	e at the lake?	Areas	of fish and
What changes Wild li Additional con	if any, would fe Sand	you like to se to ayye Master Plan F	e at the lake?	Areas	of Fish and at should be studied:
What changes Wild II Additional con Issues Shore Li	nments on the	you like to se	Revision or ab	out issues th	of fish and at should be studied:
What changes Wild Ii Additional con Issues Shore Li Comments r	nments on the	you like to set to any a Master Plan For .	Revision or ab	out issues the	at should be studied: trdiedard tention to: Dana Coburn, Chief,
What changes Wild Ii Additional con Issues Shore Li Comments r	nments on the	Master Plan F	Revision or ab	out issues the	at should be studied: tv Liedard tention to: Dana Coburn, Chief, O. Box 867, Little Rock, AR 72203.
What changes Wild Ii Additional con Issues Shore Li Comments r	nments on the	Master Plan F	Revision or ab	oout issues the website with at Rock District, P.	at should be studied: tv Liedard tention to: Dana Coburn, Chief, O. Box 867, Little Rock, AR 72203.
What changes Wild Ii Additional con Issues Shore Li Comments r Environmental	nments on the	Master Plan F	Revision or ab ax or the project tal, USACE, Little ail: CESWL-BSMa e: http://go.usa.g	e Areas oout issues the website with at Rock District, P. isterPlan@usace gov/5hGF	at should be studied: tv Liedard tention to: Dana Coburn, Chief, O. Box 867, Little Rock, AR 72203.
What changes Wild Ii Additional con Issues Shore Li Comments r Environmental	nments on the	Master Plan F	Revision or ab ax or the project tal, USACE, Little ail: CESWL-BSMa e: http://go.usa.g	e Areas oout issues the website with at Rock District, P. isterPlan@usace gov/5hGF	at should be studied: tv Liedard etention to: Dana Coburn, Chief, O. Box 867, Little Rock, AR 72203.



Please use this form to respond to the following three questions that will be asked in this workshop. You may also use this form to provide additional comments about how you would like to see the Bull Shoals Lake Master Plan revised or on the issues that should be studied before a decision is made on Master Plan revisions.

Your Na Driv	vacy A	ct of 1	974	5 II S	.C. § 552a
Address	vacy / i		101 -1 ,	0.0.0	.o. 3 002a
Address					
E-mail:		/			
have is	u like to see Bui	parta	stic riv	verse I	can not see
how big	develop	ens Au	d UN-	restran	ed development
			what N	ature.	has given the
Tunal	akes are	2.		15 10 10 10 10 1	
Privat	ne a, its	Best. I	leny ch	14 Th	east important to you?
Additional con	ing to su	Ourses O Pries Master Plan R	94-100	SAIL bos	ns it simply runs
Comments	may be submitted y	via mail email f	ax or the project	website with at	ention to: Dana Coburn, Chief,
Environmenta	Branch, Planning a	and Environment	tal, USACE, Little	Rock District, P.	O. Box 867, Little Rock, AR 72203.
		Website	: http://go.usa.g	gov/5hGF	
Written c	omments must be	postmarked, e-n	nailed, faxed, or	otherwise subm	itted by September 30, 2014.
7.00	46 22	20 40	41 50	51 – 64	65 and older
Age	18 – 29	30 - 40	41-50	51-64	os and older
(optional)					\times



Please use this form to respond to the following three questions that will be asked in this workshop. You may also use this form to provide additional comments about how you would like to see the Bull Shoals Lake Master Plan revised or on the issues that should be studied before a decision is made on Master Plan revisions.

ct of 1	974.	5 U.S.	C. § 552a
	,		
see to	e in 20 years? Le san e Lespa Lespa Lake, Or	lake I lake I the a	to the take line that exponents Lets
is most impo	tant to you? I have this Lak	/ / //	east important to you? unted and dished s, I take nothing
n Ble	s. agd He	lp us h	Keep it was Is
Mecreaty	in, the	1 - 1	are areas Marked be down graded oaf Pocks
and lar	gg Cah	out issues the	at should be studied: gers shows be f, thier, sewage danal and Intimoto 2150 cause bank
via mail, email, fa and Environment	ax or the project tal, USACE, Little	website with at Rock District, P.	O. Box 867, Little Rock, AR 72203.
postmarked, e-m	nailed, faxed, or	otherwise subm	itted by September 30, 2014.
30 – 40	41 – 50	51-64	65 and older
	is most important importan	is most important to you? If have Recreation, Have Recreation, Hard Recreation,	is most important to you? What is the land to see at the lake? There Necreation, that should be lake? There Necreation, with out 18 Nester Plan Revision or about issues the lake? There And lange Caben Crace Via mail, email, fax or the project website with attended the project website with attended to the lake? I see the lake? Website: http://go.usa.gov/ShGF postmarked, e-mailed, faxed, or otherwise submit



Please use this form to respond to the following three questions that will be asked in this workshop. You may also use this form to provide additional comments about how you would like to see the Bull Shoals Lake Master Plan revised or on the Issues that should be studied before a decision is made on Master Plan revisions.

Privacy Act of 1974, 5 U.S.C. § 552a

Feel free to take an extra form and send it back by September 30, 2014, to USACE at the addresses below.

(optional)

Addres	
E-mail	
How would you like to see Bull Shoals Lake in 20 years? GOOD FISHING/SAILIN BOATING/CAMPING/WATER ACCESS/PRIVATE & COMMERCIA DOCKS =	+L
NO PAINTED TREES ON THE CORP LINE.	
PLAN TO USE LANDOWNERS TO MANAGE CARE	
AND MAINTAINENCE OF BOU ADJACIENT PROPERTIES	
What about Bull Shoals Lake is most important to you? What is the least important to you?	
QuieT/ Wiews Fishing/swimmina	
BOATING/CAMPERL	
What changes, if any, would you like to see at the lake? NO PAINTED TREES ALL DOCKS Should have A "NOWAKE" ZONE MARKED WITH RUCYS.	
Additional comments on the Master Plan Revision or about issues that should be studied:	
PLAN TO use LANDOWNERS TO CARE AND MAINTAIN	
FROM THEIR "TAKE LINE" TO WATER. Develop Guides	
for chearing under growth, DEDI Bonsh with Propen	
restrictions on size of trees Allowed To remove	
Comments may be submitted via mail, email, fax or the project website with attention to: Dana Coburn, Chief, Environmental Branch, Planning and Environmental, USACE, Little Rock District, P.O. Box 867, Little Rock, AR 72203. Fax: (501) 324-5605, Email: CESWL-BSMasterPlan@usace.army.mil	1000
Website: http://go.usa.gov/5hGF	
Written comments must be postmarked, e-mailed, faxed, or otherwise submitted by September 30, 2014.	
Acc 19 20 20 40 41 50 51 64 65 and older	



Please use this form to respond to the following three questions that will be asked in this workshop. You may also use this form to provide additional comments about how you would like to see the Bull Shoals Lake Master Plan revised or on the issues that should be studied before a decision is made on Master Plan revisions.

The state of the s		STATE OF THE PERSON OF THE PER	AND A LINE OF THE PARTY OF THE PARTY.		TARGET HIS SECTION DAY (PRODUCTION)
	ivacy F		1914,	5 U.S	S.C. § 552a
Addres					
E-mail:					
How would y	ou like to see B	ull Shoals Lal	ke in 20 years	? Lwou	LANGER BULL SHORLS
CONTES	TTHE LAKE	P MITH	BOAT DO	CONOSTION	· HASO NONOT
	EISP COURT			~~	
What about E	Bull Shoals Lake	is most impo	ortant to you?	What is the I	east important to you?
KEADIN	+ THE ARK	RINTITA	PRKSTIM	UZ CON 01	TION. DO NOTLAT
SEWER.	SYTEM PUI	EIFIND U	UATERIN	THA LAK	7-
MAINTA	WIN TH	a laker o	AT THE	NEW LEL	IEL DF \$59'
What change	s if any would	you like to s	no at the lake	2 0000	S TO THE LIKE
Bon D	orrs By	PATHS A	2 LLouiso 3	FAR POOLE	CART FITT. THIS
work.	Ba Vary	HALDE	U FOR	SENJIER SA	5
Additional co	mments on the	Master Plan	Revision or at	out issues th	at should be studied:
					CONSTRUCT
					SHOPS TO BR
					IKA TABLA ROCK
NAKIZ					
					tention to: Dana Coburn, Chief, O. Box 867, Little Rock, AR 72203.
Litvironmenta			ail: CESWL-BSMa		
			e: http://go.usa.g		34(11)(3)(11)
Written	comments must be				itted by September 30, 2014.
Age	18 – 29	30 – 40	41 – 50	51 – 64	65 and older
(optional)	10-23	30-40	41-30	51-64	os and older



Please use this form to respond to the following three questions that will be asked in this workshop. You may also use this form to provide additional comments about how you would like to see the Bull Shoals Lake Master Plan revised or on the issues that should be studied before a decision is made on Master Plan revisions.

Feel free to take an extra form and send it back by September 30, 2014, to USACE at the addresses below.

Drive ov A of 1071

Addres	vacy A		1914,	5 0.5	.c. 8 55	2a
Addres						
E-mail:						
DU HIVY	14/1/2	1111011	- MINO	VY ITTI	T LIKE IT I	S, DON'T
WILL DO	WHATE	ver you	WANT	T00.		
SEEING -	THE PARK	5 MOWE	D AND	MAINTAI	east important to	ARK AT
PONTIAC TOOK IT	MO IS TH	Ve Best.	IT HAS B	een SIN	Privacy Act of 1974,	5 U.S.C. § 552a
What changes	, if any, would	you like to se	e at the lake	LET P	COPLE THAT	BORDER
THE COK	r HAND N	lowe Dow	N TO THE	HAKE T	THEIR DOC	rs 10 REE
					TIF YOU F	
Additional con	nments on the	Master Plan F	Revision or ab	out issues th	at should be studie	ed: WE
Environmental	Branch, Planning Fax: (50	and Environmen 1) 324-5605, Em a Website	tal, USACE, Little ail: <u>CESWL-BSMa</u> e: http://go.usa.g	Rock District, P. sterPlan@usace gov/5hGF		, AR 72203.
written co	omments must be	postmarked, e-n	naneu, raxeu, or	other wise supm	itted by September 30	, 2014,
Age (optional)	18-29	30 – 40	41 - 50	51-64	65 and older	



Please use this form to respond to the following three questions that will be asked in this workshop. You may also use this form to provide additional comments about how you would like to see the Bull Shoals Lake Master Plan revised or on the issues that should be studied before a decision is made on Master Plan revisions.

Feel free to take a	n extra form and send	d it back by Septer	mber 30, 2014, to	USACE at the addr	resses below.
Your N	vacy A	ct of ´	1974,	5 U.S	.C. § 552a
Addres			·		
E-mail					
				7	1 , 7
How would yo	ou like to see Bu	Ill Shoals Lak	e in 20 years	10 3	ee hate MAINTAINEL
Aunt &	Reopeved	TOR PE	TAIN I	DNISC	losed To Be
Reope		CC 19 AIN	I WIN +	-1-03	Joseph John
-1-01-					
What about B	ull Shoals Lake	is most impo	rtant to you?	What is the I	east important to you?
fishin		The second secon	pd Cow7	and the last the same of the last the same of the last th	ElecThicity genera
	1	7,		1	\ '
teast	In port	L- THA	Wead, D.	ead Be Bh	is etc from
ARA	THAT	could	Be M	AINTAIN.	el, AS WAS INThe
PAST	40 yRs.				
	W. 17				
What changes	, if any, would	you like to se	e at the lake	S- 4 0 ==	1 11.1.1
YARKS W	e o bened	KAA, 1	HALLS-T	OK BOI	5- Vehileles +
WAIKIN	3				
					O -L Ola La Savana a
4 - 6		-/1			at should be studied:
What is	anena yo				lustana Condition
Johnson	10 FULL UD	ar rusp	o rivine	Cous	be autiful area.
			10		
Comments	may be submitted	via mail, email, t	ax or the project	website with at	tention to: Dana Coburn, Chief,
Environmenta					O. Box 867, Little Rock, AR 72203.
	Fax: (50)	Marie San	ail: CESWL-BSMa		e.army.mil
			e: http://go.usa.g		
Written c	omments must be	postmarked, e-r	nailed, faxed, or	otherwise subm	itted by September 30, 2014.
Age	18-29	30 – 40	41 – 50	51 – 64	65 and older
(optional)					



Please use this form to respond to the following three questions that will be asked in this workshop. You may also use this form to provide additional comments about how you would like to see the Bull Shoals Lake Master Plan revised or on the issues that should be studied before a decision is made on Master Plan revisions.

Your Na Pri	vacy A	ct of	1974,	5 U.S	.C. § 552a
E-mail:					
	ou like to see Bu				
Reopen	Flood C Closed	PARK	Nerde Werde	eation	east important to you?
What changes	s, if any, would	vou like to se	e at the lake	ed ARe	As-Readsope
	RANgers	S Are	Nr The	103	at should be studied: RNOWABE ALL OWN The
	Branch, Planning	and Environmen) 324-5605, Em	tal, USACE, Little	e Rock District, P. esterPlan@usace	tention to: Dana Coburn, Chief, O. Box 867, Little Rock, AR 72203. e.army.mil
Written co	omments must be				itted by September 30, 2014.
Age (optional)	18 - 29	30 - 40	41-50	51 - 64	65 and older



Please use this form to respond to the following three questions that will be asked in this workshop. You may also use this form to provide additional comments about how you would like to see the Bull Shoals Lake Master Plan revised or on the issues that should be studied before a decision is made on Master Plan revisions.

Your Na Address E-mail:	vacy <i>P</i>	Act of	1974,	5 U.S	s.C. § 552a
Possibl		+ gras	e in 20 years's Syrum Sylvan Boats,	ndCove	an banks red where r Water Sport atrolled at the
What about B		gande	rtant to you? Control	U	east important to you? at the, Wishes
	e from , if any, would have be	Thousan	sedi	**	111 721
Additional con	nments on the	Master Plan F	Revision or ab	out issues th	at should be studied:
	Branch, Planning	and Environmen .) 324-5605, Em	장님 경기가 되었다. 보이를 만하고 하다 하나 있다.	Rock District, P. sterPlan@usace	tention to: Dana Coburn, Chief, O. Box 867, Little Rock, AR 72203. .army.mil
Written co	omments must be	postmarked, e-r	mailed, faxed, or	otherwise subm	itted by September 30, 2014.
Age (optional)	18 – 29	30 – 40	41-50	51 – 64	65 and older



Please use this form to respond to the following three questions that will be asked in this workshop. You may also use this form to provide additional comments about how you would like to see the Bull Shoals Lake Master Plan revised or on the issues that should be studied before a decision is made on Master Plan revisions.

Privacy Act of 1974, 5 U.S.C. § 552a

E-mail:						
How would vo	v ou like to see Bu	ıll Shoals Lak	e in 20 years	? Conse	rved. So our Chil	dres
A 11					un we have had	4,0,
6 11		11.	are of	the Lake	+ Streams, and	
being re	esponsi	bleina	11 area.	S! Reope	n the Closed +	arks
Keep o	ccess o	Pen to f	ishingy	rom the	e bank for our	
Children	and Senio	irs and t	each all	People +	to Clean up the it	n
What about B	ave decisi	ms Made	at the li	What is the	east important to you?	rs.
The el	ectrics.		from th		sintended.	
I Love +	the fis	hing on	10 11 01	loals La	Ke the Peacefu	1
quite in	rearly Spr	ing fishi	ng, the	fall u	Then the crowd	ls
have yet	turned to	the ci	ties and	t the	Lakesandfish	can
restfro	M the Pla	asure lo	oats, SK	iers, + e	tc. Reeping a	Acces
open to	, , , , , , , , , , , , , , , , , , , ,	ank area		Y importa	nt: the Lake	
what changes	if any, would	you like to se	e at the lake	Totry	to Keef the Al	116E
Pleasure		own the	1-11	1 -1	r Water! We a	re
Now get	ting theo	vertlow	f boat 1	raffic -	that used to 9	oto
the Brans	Son area.	The boat	s go into		Water, not re	2/12
Additional con	nments on the	Master Plan F	Revision or ab	The da	at should be studied:	
Areas	Where S	Pecific.		Sports	can be done W:	thous
distry	rbing oth	er are	as of L	ake Use	Con	CH P [
We are	= halling	People	thata	re not	responsible for	r
the was	t they ac	it in us	ing lake	Tecreation	mal areas.	100
	Reoper	1-theC	losed	Darks		
					tention to: Dana Coburn, Chief,	
Environmental					O. Box 867, Little Rock, AR 72203	3.
	Fax: (501	1) 324-5605, Em a			army.mil	
			: http://go.usa.g			
Written co	omments must be	postmarked, e-n	nailed, faxed, or	otherwise subm	itted by September 30, 2014.	
Age	18 – 29	30 – 40	41 – 50	51 – 64	65 and older	
(optional)						



Please use this form to respond to the following three questions that will be asked in this workshop. You may also use this form to provide additional comments about how you would like to see the Bull Shoals Lake Master Plan revised or on the issues that should be studied before a decision is made on Master Plan revisions.

Your Priv	acv Ac	ct of 1	974.	5 U.S.	C. § 552a
Addres					3 3 3 3 3 3 3 3 3 3 3 3 3 3 3 3 3 3 3 3
1					
E-mail					
E-mail					
PRISTIN ENJOY THE	LAKES IN LE AS POS E QUIET BE RE LINE OF	THIS R ISIBLE. AUTY OF FOREST	FUTURE OF CLEA	DENERATION BODY	LIKE IT IS TODAY. OLD BE KEPT AS ONS SHOULD BE ABLE TO OF WATER SURROUNDED ELESS CLEARING, THE NOT LIKE TABLE ROCK.
What about Bu	ıll Shoals Lake i	s most impor	tant to you?	What is the le	east important to you?
THE NATU	RAL BEAUT	Y AND T	RANGUILI	TY THAT	CURRENTY OFFERS
A REFUG	E FROM T	HECUTSI	DE WORL	D,	
FISHING	TOURNAM	IENTS.			
REGULA SOME BO MUFFLER BE CONTI Additional con EVERYONE THE REVISI THAT THE FOR INPUT PART, IS Comments	ATS HAVE SYSTEM COLLED JUSTA MITH WITH ON TO THE I REVISED PI TIS A ME SHARE THY may be submitted of Branch, Planning a	DEVICES I AND CAU ST AS NO Master Plan R MASTER P LAN ALRE LAN ALRE LAN S TO TO UIEW, ria mail, email, fi and Environment	CAPTAIN'S CAPTAI	SSIVE NO AUTOMA out issues the RIVEN BY THE POE	TO BY PASS THE ISE. BOAT NOISE SHOOL OBILES IS CONTROLLED, at should be studied: PLY SUSPICIOUS THAT CLANDESTINE FORCES, HAT THE REQUEST SLIC. FOR THE MOST ATCHFUL. tention to: Dana Coburn, Chief, O. Box 867, Little Rock, AR 72203.
	1000	Website	: http://go.usa.g	gov/5hGF	
Written c	omments must be p	oostmarked, e-n	nailed, faxed, or	otherwise subm	itted by September 30, 2014.
	10 20	20 40	41 - 50	51 – 64	65 and older
Age (optional)	18 – 29	30 – 40	41-50	0	× indicate
(oktional)					452



Please use this form to respond to the following three questions that will be asked in this workshop. You may also use this form to provide additional comments about how you would like to see the Bull Shoals Lake Master Plan revised or on the issues that should be studied before a decision is made on Master Plan revisions.

A STATE OF THE STATE OF	ivacy A	/	o .		S.C. § 552a
E-mail:					
How would you	ou like to see Bu 2014 of t st my gra		a been	for pa	s beautiful of al years. Hope so njoy *
	ar wate		etty,	ohorel	east important to you? ine with center to the lake!
lna libe	s, if any, would	Seeing &	more more	of the	ferry boats
	n/a				
Environmenta	l Branch, Planning a Fax: (501	and Environmen) 324-5605, Em Website	tal, USACE, Little ail: <u>CESWL-BSMa</u> e: http://go.usa.g	e Rock District, P asterPlan@usace gov/5hGF	ttention to: Dana Coburn, Chief, O. Box 867, Little Rock, AR 72203. e.army.mil hitted by September 30, 2014.
				224	
Age (optional)	18 – 29	30 – 40	41 – 50	51-64	65 and older



Please use this form to respond to the following three questions that will be asked in this workshop. You may also use this form to provide additional comments about how you would like to see the Bull Shoals Lake Master Plan revised or on the issues that should be studied before a decision is made on Master Plan revisions.

Feel free to take an e	ytra form and sen	t it hack hy Senter	107/	USACE at the addr	C S FFO
Your N	acy A	CLOI	19/4,	5 U.S	.C. § 552a
Addres					
E-mail:					
				0.0	
How would you				?	ame
	Clea	nju	MY to	WAYIT	15,
What about Bul	I Shoals Lake		-	What is the I	east important to you?
your	a pu	DISTER	1		ma suple down
Tank Cot	on m	e LAKG	y car	rpatour	9 . 1
	tea t	hins			
	110	1			
What changes,	if any, would	vou like to se	e at the lake	? Cam	paround opening
The I	as tari	eek S	a Clari	1 v cli	sing the end of
Oct.			0		
	1 045	Buck C	real.		
Additional com	ments on the	Master Plan I	Revision or al	out issues th	at should be studied:
Comments m	ay be submitted	via mail, email,	fax or the projec	t website with at	tention to: Dana Coburn, Chief,
					O. Box 867, Little Rock, AR 72203.
Environmental B		1) 324-5605 Fm	ail: CESWI-BSM	asterPlan@usace	e.army.mil
Environmental B	Fax: (50:				
		Website	e: http://go.usa.	gov/5hGF	
		Website	e: http://go.usa.	gov/5hGF	itted by September 30, 2014.
		Website	e: http://go.usa.	gov/5hGF	itted by September 30, 2014. 65 and older



Please use this form to respond to the following three questions that will be asked in this workshop. You may also use this form to provide additional comments about how you would like to see the Bull Shoals Lake Master Plan revised or on the issues that should be studied before a decision is made on Master Plan revisions.

Your Na Pr	vacy A	ct of '	1974,	5 U.S	.C. § 552a
E-mail:					
We was	ou like to see Bu and love. It as possible s possible	de, few	the lake	2 stay	as close to the
most in		15-the	Deace &	quiet w	least important to you? be enjoy while there is
	s, if any, would Boat Ra				a dock to the co
Additional cor	mments on the	Master Plan I	Revision or at	oout issues th	at should be studied:
	Branch, Planning	and Environmen .) 324-5605, Em	tal, USACE, Little ail: CESWL-BSMa	e Rock District, P asterPlan@usace	ttention to: Dana Coburn, Chief, .O. Box 867, Little Rock, AR 72203. e.army.mil
Written c	omments must be		e: http://go.usa.g nailed, faxed, or		nitted by September 30, 2014.
Age (optional)	18-29	30-40	41-50	51-64	65 and older



Please use this form to respond to the following three questions that will be asked in this workshop. You may also use this form to provide additional comments about how you would like to see the Bull Shoals Lake Master Plan revised or on the issues that should be studied before a decision is made on Master Plan revisions.

Drivoov Act of 1071 FILE C & 5520

vacy F	ici oi	1974,	5 0.3	o.c. g 552a
		e in 20 years	? Tru	Hound
& Mood Bo	at Rame	TO PUT	BoaT-I	n-LOUT
uning L	ate Le	ust et	659. i	NSTRUM OF 654
, if any, would	you like to se	e at the lake	PLT Rid	of ZeBia mussle
nments on the	Master Plan I	Revision or at	oout issues th	at should be studied:
Branch, Planning	and Environmen	tal, USACE, Little	Rock District, P	.O. Box 867, Little Rock, AR 72203.
				nt-11-5-1-1-20-2011
mments must be	postmarked, e-r	nailed, faxed, or	otherwise subm	nitted by September 30, 2014.
18 – 29	30 – 40	41-50	51 – 64	65 and older
֡֡֜֜֜֜֜֜֜֜֜֜֜֜֜֜֜֜֜֜֜֜֜֜֜֜֜֜֜֜֜֜֜֜֜֜֜	ill Shoals Lake A Bood Book In Ing I ments on the lambda Branch, Planning a Fax: (501)	ill Shoals Lake is most important Boat Rame and Boat Rame and Boat Rame and In Ing Lake Le and be submitted via mail, email, for the Master Plan Ing Branch, Planning and Environment Fax: (501) 324-5605, Em Website summents must be postmarked, e-re	u like to see Bull Shoals Lake in 20 years KL Again Ill Shoals Lake is most important to you? L Mood Boat Ramp To Put In Ing Lake Levet at if any, would you like to see at the lake may be submitted via mail, email, fax or the project Branch, Planning and Environmental, USACE, Little Fax: (501) 324-5605, Email: CESWL-BSMa Website: http://go.usa.gomments must be postmarked, e-mailed, faxed, or	Ill Shoals Lake is most important to you? What is the Dead Boat Ramp to put Boat I Branch, Planning and Environmental, USACE, Little Rock District, Pax: (501) 324-5605, Email: CESWL-BSMasterPlan@usace Website: http://go.usa.gov/5hGF



Please use this form to respond to the following three questions that will be asked in this workshop. You may also use this form to provide additional comments about how you would like to see the Bull Shoals Lake Master Plan revised or on the issues that should be studied before a decision is made on Master Plan revisions.

Pri	acy A	ct of	1974	<u>, 5 U.</u>	S.C. §	552a
Tout IV						
Addres						
2.5						
E-mail:						
-20	- 2. 01 201 11 201	22 - 20 - 10 - 10 - 10 - 10 - 10 - 10 -			~ ~ ~ ·	A '
How would you	71 4	0 11	e in 20 years	? Ju	I the	les-
No More	Legal	acces				
			Carrier Land			
	// "	//	The second secon		east important to	you?
populal	100	eveny o	g roon	to fin	out nu	
a good &	alse to re	lax on				
	2		0 ,		.4	0
	e Contry	An .	//	er oto		610
	ie Jake &	V			en crote lum	. C. A.
	olands.	0	re ot y	1	neck,	chery (4-)
		,	- 0	,	1 1 1	
A emeral	of Gran	cel at he	wan cree	1 - Cour	lest dock at	Kivas Kur
Additional com	ments on the M	Master Plan F	Revision or at	out issues th	at should be stud	ied:
leave	il al	· u	please	2/.		
Please le	ale The	Yaho	olov at	654 .	The scaple	in The
Fern Re a	rea enso	1.1.	0 0	The bank	on the	really
sill of	the lob	E below	Pauler	te dans	for wall	leyer
					tention to: Dana Cobi O. Box 867, Little Roc	
environmental b	The state of the s			sterPlan@usace		N, AN 12202.
		Website	: http://go.usa.	gov/5hGF		
Written cor	mments must be p	oostmarked, e-n	nailed, faxed, or	otherwise subm	itted by September 3	0, 2014.
Age	18-29	30 – 40	41 – 50	51-64	65 and older	
(optional)		0			Ø 80 g	Charle

US Army Corps of Engineers Little Rock District

Please use this form to respond to the following three questions that will be asked in this workshop. You may also use this form to provide additional comments about how you would like to see the Bull Shoals Lake Master Plan revised or on the issues that should be studied before a decision is made on Master Plan revisions.

Your Na Privacy Act of 1974, 5 U.S.C. § 552a

Feel free to take an extra form and send it back by September 30, 2014, to USACE at the addresses below.

Address

1.6	u like to see Bu				70 years from
area co	//	o great			become Unappea
However	by working	a with T	aney Cou	nty, a ro	adsystem from
65 to an	L'accross	Bull Show	els lakel	at Brass	Lantern) war C
Creek WO	uld ease		Table Rock		tarea and cr
What about B	ull Shoals Lake	is most impo	rtant to you?	What is the	Bull Shoals. least important to you?
Aforth	eroush o	(/		1 100 11	WY (To the ENE)
Creat tre	mendous			to the	L'HIZEUS OF TO
0		pliment	an alre	ady of	
Ridgeda	le area.	Please	take.	the 4 ins	
idea. T	hank 400		1.		lic Waters av
1 1 1	he the	to prov		s forum	1.
What changes	, if any, would	you like to se	e at the lake	,	
1000000					
		Master Plan F	Revision or ab		at should be studied:
Additional con	may be submitted Branch, Planning	via mail, email, f and Environmen	ax or the project	oout issues th	ttention to: Dana Coburn, Chie
Additional con	may be submitted Branch, Planning	via mail, email, f and Environmen I) 324-5605, Ema	ax or the project tal, USACE Little ail:	t website with a Rock District, F	ttention to: Dana Coburn, Chie
Additional con Comments in Environmental	may be submitted Branch, Planning a Fax: (501	via mail, email, f and Environmen I) 324-5605, Ema Website	ax or the project tal, USACE, Little ail: e: http://go.usa.g	t website with a Pock District, F	ttention to: Dana Coburn, Chief 2.O. Box 867, Little Rock, AR 722
Additional con Comments in Environmental	may be submitted Branch, Planning a Fax: (501	via mail, email, f and Environmen I) 324-5605, Ema Website	ax or the project tal, USACE, Little ail: e: http://go.usa.g	t website with a Pock District, F	ttention to: Dana Coburn, Chie P.O. Box 867, Little Rock, AR 722



Please use this form to respond to the following three questions that will be asked in this workshop. You may also use this form to provide additional comments about how you would like to see the Bull Shoals Lake Master Plan revised or on the issues that should be studied before a decision is made on Master Plan revisions.

Your Na Pr	vacy A	ct of '	1974,	5 U.S	.C. § 552a	
E-mail:						
How would you BOAT	DOCKS	II Shoals Lak	te in 20 years' TE 5'11 ARFA	MOR MM S.	E PRIVATE NG BEACHES	<i>-</i>
	ull Shoals Lake			What is the I	east important to you?	
LET:	THE DEA	DTRES	ALONG	G ACC	TE BOAT DOCK ESS ARFAS ATF FIRE LOCOD	
Additional cor	nments on the I	Master Plan R	Revision or ab	out issues th	at should be studied:	0
	4 7 1 - 0		7113 2			_
	l Branch, Planning a	nd Environmen) 324-5605, Em a	tal, USACE, Little ail: CESWL-BSMa	Rock District, P. sterPlan@usace	tention to: Dana Coburn, Chief, O. Box 867, Little Rock, AR 72203. .army.mil	
Written c	omments must be p		e: http://go.usa.g nailed, faxed, or		itted by September 30, 2014.	
Age (optional)	18-29	30 – 40	41 – 50	51-64	65 and older	



Please use this form to respond to the following three questions that will be asked in this workshop. You may also use this form to provide additional comments about how you would like to see the Bull Shoals Lake Master Plan revised or on the issues that should be studied before a decision is made on Master Plan revisions.

Feel free to take an e	extra form and send it	back by Septemb	per 30, 2014, to US	SACE at the addres	sses below.
Priv	zacv Ad	ct of 1	974.	5 U.S.	C. § 552a
Your Na	racy ra		O , .		O. 3 002a
Addres					
E-mail:					
X X 37 X X					
How would you	like to see Bul	Shoals Lake	in 20 years?	A5	NICE (LEAN
B &	NJOYABL	E AS	NOW.		
-				What is the le	east important to you?
What about Bu	III Shoals Lake I	s most impor	tant to your	Wildt is the ic	east important to you?
- + 11	IVE ON B	SCAKE	= 300	ACK	DOCK, SO THE
USE OF	THE LA	KE 15	VERY	100A0A	ETANT! I WISH
Some	OF TH				- AS T
THE	LEAST 1	MOULD	BE	FIZH IV	UG, ASI
DON'	TFISH	THE	CAKE		
What changes	, if any, would y	ou like to se	e at the lake?	I	UISH SOME OF
THE O	LD, GRA	NDFAIR	EXED.	DOCKZ	WOULD BE
CLEAK	JED UP	AND!	DR TO	More	1)
Additional con	nments on the M	laster Plan R	evision or ab	out issues th	at should be studied:
-					
-	1				
Comments	may be submitted y	ia mail, email, f	ax or the project	website with at	tention to: Dana Coburn, Chief,
Environmental	Branch, Planning a	nd Environment	tal, USACE, Little	Rock District, P.	O. Box 867, Little Rock, AR 72203.
	Fax: (501	324-5605, Ema	ail: CESWL-BSMa	sterPlan@usace	e.army.mil
			: http://go.usa.g		
Written co	omments must be p	oostmarked, e-n	nailed, faxed, or	otherwise subm	itted by September 30, 2014.
			44 50	F4 - F4	65 and older
Age	18 – 29	30 – 40	41 - 50	51 - 64	os and older
(optional)					



Please use this form to respond to the following three questions that will be asked in this workshop. You may also use this form to provide additional comments about how you would like to see the Bull Shoals Lake Master Plan revised or on the issues that should be studied before a decision is made on Master Plan revisions.

Your Na	vacy A	ct of '	1974,	5 U.S	.C. § 552a
E-mail:					
L-man.					
How would yo	ou like to see Bu	II Shoals Lak	e in 20 years	?	
ina	nore arou	ind the		my creek	f
allor	W MME	xrivate	e dock	es in	areas that don't
What about B					east important to you?
Mely	le Bull	build Thouls	Jean Con	- dos tamin	t allow water and free
What changes	, if any, would	you like to se	e at the lake	?	
	more	bast.	launch	area	N. Comments
Additional cor	nments on the I	Master Plan F	Revision or ab	oout issues th	at should be studied:
	Branch, Planning a	nd Environmen		Rock District, P	tention to: Dana Coburn, Chief, O. Box 867, Little Rock, AR 72203. e.army.mil
		Website	e: http://go.usa.g	gov/5hGF	
Written c	omments must be p	oostmarked, e-n	nailed, faxed, or	otherwise subm	itted by September 30, 2014.
Age (optional)	18 – 29	30 – 40	41 – 50	51-64	65 and older



Please use this form to respond to the following three questions that will be asked in this workshop. You may also use this form to provide additional comments about how you would like to see the Bull Shoals Lake Master Plan revised or on the issues that should be studied before a decision is made on Master Plan revisions.

Your Na Pri	vacy A	ct of 1	974,	5 U.S.	C. § 552a
Address	·				
E-mail:					
How would yo	Effect	II Shoals Lake	in 20 years?	Bette	in from upstream
Later	aesthutics	5 - Mustar	myparto	white a	east important to you?
Power	general	ion - 00	ast ingi	rhant	
What changes	s, if any, would y	you like to se	e at the lake?	Return age,	waterguality
		Marchael Diam F	louisian av ab	out issues th	at should be studied:
Additional cor	develop	n realist	re. Austre	mable a	ud fair balance
Trefiveen	lake quali	ty (ie, a	lothetic.	in Yengan	lity and
growin	a recreat	phase nec	do not a	On a roude i	the current
on the or	of lak	o Access	- Dodly	or trail	8.
Comments	may be submitted of Branch, Planning a	via mail, email, f and Environmen	ax or the project	website with at Rock District, P.	tention to: Dana Coburn, Chief, .O. Box 867, Little Rock, AR 72203.
			e: http://go.usa.g		
Written o	comments must be	postmarked, e-n	nailed, faxed, or	otherwise subm	itted by September 30, 2014.
Age (optional)	18 – 29	30 – 40	41 - 50	51-64	65 and older



Please use this form to respond to the following three questions that will be asked in this workshop. You may also use this form to provide additional comments about how you would like to see the Bull Shoals Lake Master Plan revised or on the issues that should be studied before a decision is made on Master Plan revisions.

Your Nat Address:	ivacy <i>F</i>	Act of	1974,	5 U.S	.C. § 552a
E-mail:					-00 p
	ou like to see B				lear and galong its shores.
_ must b	ull Shoals Lake Left W nustary = 4	npolluted		The State of the S	least important to you?
	s, if any, would			? None of	thistime
Additional cor	nments on the	Master Plan I	Revision or al	oout issues th	nat should be studied:
	Branch, Planning	and Environmen	tal, USACE, Little		ttention to: Dana Coburn, Chief, .O. Box 867, Little Rock, AR 72203.
	rax. (50)		: http://go.usa.		e.army.mm
Written c	omments must be				nitted by September 30, 2014.
Age (optional)	18 – 29	30 - 40	41 – 50	51-64	65 and older



Please use this form to respond to the following three questions that will be asked in this workshop. You may also use this form to provide additional comments about how you would like to see the Bull Shoals Lake Master Plan revised or on the issues that should be studied before a decision is made on Master Plan revisions.

Your Na Pri	vacy A	ct of	1974,	5 U.S	.C. § 552a	
E-mail:						
How would yo	u like to see Bu	II Shoals Lak	e in 20 years	?		-
hope fully	it remain	s clean s	t natural			
What about Bu	ull Shoals Lake	is most impo	rtant to you?	What is the I	east important to you?	
that peo	ple stop po	Iluting the	waters.			-
of shore!	s, if any, would y line be revi their boats	sed so tha	private	oroperty of	ld like the use when it	
We have bordering the anker a be Lake & had refused M Comments Environmental	lived here in the shore about the shore about the shore about the about the shore about the shore about the short the short the submitted of the short the s	out 1000 Filock, The boxed, When the government of the control of	In 1991 1 Sucy Was of we wante we wante fax or the project stal, USACE, Little ail: CESWL-BSM e: http://go.usa.	ve were ab dragged by d to renew enger can le t website with at e Rock District, P asterPlan@usace gov/5hGF	at should be studied: Yes with property Leto get a permit to some one out into the whe per mit we were aunch a boat. Rezon tention to: Dana Coburn, Chief, O. Box 867, Little Rock, AR 72203. e.army.mil he area would be gre nitted by September 30, 2014.	ive
Age	18 – 29	30 – 40	41 – 50	51-64	65 and older	
(optional)		0	0	\bigcirc	∞	

Please use this form to respond to the following three questions that will be asked in this workshop. You may provide additional comments about how you would like to see the Bull Shoals Lake Master Plan revised or on the be studied before a decision is made on Master Plan revisions.

Feel free to take an extra form and send it back by September 30, 2014, to USACE at the addresses below.

rivacy Act of 1974, 5 U.S.C. § 552a Address E-mail How would you like to see Bull Shoals Lake in 20 years? What about Bull Shoals Lake is most important to you? What is the least important to you? What changes, if any, would you like to see at the lake? Additional comments on the Master Plan Revision or about issues that should be studied:



Please use this form to respond to the following three questions that will be asked in this workshop. You may also use this form to provide additional comments about how you would like to see the Bull Shoals Lake Master Plan revised or on the issues that should be studied before a decision is made on Master Plan revisions.

Your Na Priv	vacy A	ct of 1	974,	5 U.S.	C. § 552a	a
E-mail:						2
					AME AS IT IS FIG turbed by Ps	
THE most		it aspect	of the	lake is it	east important to you	
What changes	, if any, would	you like to se	e at the lake	None_		
The sho	re line a	round Li	ch Creek	as wild	at should be studied: Ex and the Rei ISE managem Et the Enviro	d wake
	Branch, Planning a	ind Environmen) 324-5605, Em a	tal, USACE, Little ail: <u>CESWL-BSM</u> a	Rock District, P. sterPlan@usace	tention to: Dana Coburn, (O. Box 867, Little Rock, AF .army.mil	
Written co	omments must be		e: http://go.usa.g nailed, faxed, or		itted by September 30, 20	14.
Age (optional)	18 – 29	30 – 40	41-50	51-64	65 and older	



Please use this form to respond to the following three questions that will be asked in this workshop. You may also use this form to provide additional comments about how you would like to see the Bull Shoals Lake Master Plan revised or on the issues that should be studied before a decision is made on Master Plan revisions.

Your Na Pri	vacy A	ct of '	1974,	5 U.S	.C. § 552a	à
E-mail:						
How would yo	u like to see Bı	ıll Shoals Lak	e in 20 years	? Lep	e it like	
if is.	live fiss	led this	lake	55 yrs	4	
What about Bu	ull Shoals Lake	is most impo	rtant to you?	What is the	east important to you?	?
That se	without	people living	e or be bothere	oat do	the boots	in .
	. 0.0	hoping:	a hard	time, or	net at all,	te
Additional con	nments on the		Revision or ab		at should be studied:	710
	Branch, Planning	and Environmen		Rock District, P	tention to: Dana Coburn, Ch O. Box 867, Little Rock, AR T Larmy.mil	
			e: http://go.usa.g			
Written co	omments must be	postmarked, e-r	nailed, faxed, or	otherwise subm	itted by September 30, 201	4.
Age (optional)	18-29	30 – 40	41 - 50	51-64	65 and older	



Please use this form to respond to the following three questions that will be asked in this workshop. You may also use this form to provide additional comments about how you would like to see the Bull Shoals Lake Master Plan revised or on the issues that should be studied before a decision is made on Master Plan revisions.

Addres			,		3 3 3 3 3 3 3 3 3 3 3 3 3 3 3 3 3 3 3 3
E-mail:					
Cut gra	to lake	where enoug	h toom	for poo	able to have sat dock & parking ple to get by if each boatdock
keeping Space to Clean as enough other po What changes	p park poor shar ople park	t dock	t to h area t dack ran do e at the lake:	afe, mode out dock t mode owner wn are	east important to you?
	Branch, Planning	and Environmen) 324-5605, Em a	tal, USACE, Little ail: CESWL-BSMa	Rock District, P. sterPlan@usace	tention to: Dana Coburn, Chief, O. Box 867, Little Rock, AR 72203.
Written co	omments must be		e: http://go.usa.g mailed, faxed, or		itted by September 30, 2014.
Age (optional)	18-29	30 – 40	41 – 50	51 – 64	65 and older



Please use this form to respond to the following three questions that will be asked in this workshop. You may also use this form to provide additional comments about how you would like to see the Bull Shoals Lake Master Plan revised or on the issues that should be studied before a decision is made on Master Plan revisions.

E-mail: How would you like to see Bull Shoals Lake in 20 years? What about Bull Shoals Lake is most important to you? What is the least important to you? What changes, if any, would you like to see at the lake? After this last flood period 1 had to rework my private drive down to my dock, \$700.00, to keep my neighbor happy we assement on my property down to his dock. How is the Corps of Engr's going to handle the problem of Corps use of private poroperty when the water level of the Lake is above 670 because of water retention in flooding conditions? Could there be an agreement on a payment of \$XX.00 per foot of water depth per month? One full foot of water depth for one full month as of . 2011. In 2011 there were a couple months when the lake level had water depth on my property from 670-695. Comments may be submitted via mail, email, fax or the project website with attention to: Dana Coburn, Chief, Environmental Branch, Planning and Environmental, USACE, Little Rock District, P.O. Box 867, Little Rock, AR 72203	Your Name/Or	rganization	rivacy A	Act of 1	974, 5	U.S.C. § 552a
What about Bull Shoals Lake is most important to you? What is the least important to you? What changes, if any, would you like to see at the lake? Additional comments on the Master Plan Revision or about issues that should be studied: After this last flood period I had to rework my private drive down to my dock, \$700.00, to keep my neighbor happy we easement on my property down to his dock. How is the Corps of Engr's going to handle the problem of Corps use of private poroperty when the water level of the Lake is above 670 because of water retention in flooding conditions? Could there be an agreement on a payment of \$XX.00 per foot of water depth per month? One full foot of water depth for one full month as of, 2011. In 2011 there were a couple months when the lake level had water depth on my property from 670–695. Comments may be submitted via mail, email, fax or the project website with attention to: Dana Coburn, Chief, Environmental Branch, Planning and Environmental, USACE, Little Rock District, P.O. Box 867, Little Rock, AR 72203		and the same of th				
What about Bull Shoals Lake is most important to you? What is the least important to you? What changes, if any, would you like to see at the lake? Additional comments on the Master Plan Revision or about issues that should be studied: After this last flood period 1 had to rework my private drive down to my dock, \$700.00, to keep my neighbor happy we easement on my property down to his dock. How is the Corps of Engr's going to handle the problem of Corps use of private poroperty when the water level of the Lake is above 670 because of water retention in flooding conditions? Could there be an agreement on a payment of \$XX.00 per foot of water depth per month? One full foot of water depth for one full month as of, 2011. In 2011 there were a couple months when the lake level had water depth on my property from 670-695. Comments may be submitted via mail, email, fax or the project website with attention to: Dana Coburn, Chief, Environmental Branch, Planning and Environmental, USACE, Little Rock District, P.O. Box 867, Little Rock, AR 72203	E-mail:	_				
What about Bull Shoals Lake is most important to you? What is the least important to you? What changes, if any, would you like to see at the lake? Additional comments on the Master Plan Revision or about issues that should be studied: After this last flood period I had to rework my private drive down to my dock, \$700.00, to keep my neighbor happy we assement on my property down to his dock. How is the Corps of Engr's going to handle the problem of Corps use of private property when the water level of the Lake is above 670 because of water retention in flooding conditions? Could there be an agreement on a payment of \$XX.00 per foot of water depth per month? One full foot of water depth for one full month as of, 2011. In 2011 there were a couple months when the lake level had water depth on my property from 670–695. Comments may be submitted via mail, email, fax or the project website with attention to: Dana Coburn, Chief, Environmental Branch, Planning and Environmental, USACE, Little Rock District, P.O. Box 867, Little Rock, AR 72203	How would yo	u like to see B	ull Shoals Lal	ce in 20 vears	?	Additional Control of the control of
What changes, if any, would you like to see at the lake? Additional comments on the Master Plan Revision or about issues that should be studied: After this last flood period I had to rework my private drive down to my dock, \$700.00, to keep my neighbor happy we easement on my property down to his dock. How is the Corps of Engr's going to handle the problem of Corps use of private poroperty when the water level of the Lake is above 670 because of water retention in flooding conditions? Could there be an agreement on a payment of \$XX.00 per foot of water depth per month? One full foot of water depth for one full month as of, 2011. In 2011 there were a couple months when the lake level had water depth on my property from 670–695. Comments may be submitted via mail, email, fax or the project website with attention to: Dana Coburn, Chief, Environmental Branch, Planning and Environmental, USACE, Little Rock District, P.O. Box 867, Little Rock, AR 72203	245/818					
What changes, if any, would you like to see at the lake? Additional comments on the Master Plan Revision or about issues that should be studied: After this last flood period I had to rework my private drive down to my dock, \$700.00, to keep my neighbor happy we easement on my property down to his dock. How is the Corps of Engr's going to handle the problem of Corps use of private poroperty when the water level of the Lake is above 670 because of water retention in flooding conditions? Could there be an agreement on a payment of \$XX.00 per foot of water depth per month? One full foot of water depth for one full month as of, 2011. In 2011 there were a couple months when the lake level had water depth on my property from 670–695. Comments may be submitted via mail, email, fax or the project website with attention to: Dana Coburn, Chief, Environmental Branch, Planning and Environmental, USACE, Little Rock District, P.O. Box 867, Little Rock, AR 72203	What about Bu	ıll Shoals Lake	is most impo	ortant to you?	What is the l	least important to you?
Additional comments on the Master Plan Revision or about issues that should be studied: After this last flood period I had to rework my private drive down to my dock, \$700.00, to keep my neighbor happy we easement on my property down to his dock. How is the Corps of Engr's going to handle the problem of Corps use of private poroperty when the water level of the Lake is above 670 because of water retention in flooding conditions? Could there be an agreement on a payment of \$XX.00 per foot of water depth per month? One full foot of water depth for one full month as of , 2011. In 2011 there were a couple months when the lake level had water depth on my property from 670–695. Comments may be submitted via mail, email, fax or the project website with attention to: Dana Coburn, Chief, Environmental Branch, Planning and Environmental, USACE, Little Rock District, P.O. Box 867, Little Rock, AR 72203						
After this last flood period I had to rework my private drive down to my dock, \$700.00, to keep my neighbor happy we easement on my property down to his dock. How is the Corps of Engr's going to handle the problem of Corps use of private poroperty when the water level of the Lake is above 670 because of water retention in flooding conditions? Could there be an agreement on a payment of \$XX.00 per foot of water depth per month? One full foot of water depth for one full month as of , 2011. In 2011 there were a couple months when the lake level had water depth on my property from 670695. Comments may be submitted via mail, email, fax or the project website with attention to: Dana Coburn, Chief, Environmental Branch, Planning and Environmental, USACE, Little Rock District, P.O. Box 867, Little Rock, AR 72203						
After this last flood period I had to rework my private drive down to my dock, \$700.00, to keep my neighbor happy we easement on my property down to his dock. How is the Corps of Engr's going to handle the problem of Corps use of private poroperty when the water level of the Lake is above 670 because of water retention in flooding conditions? Could there be an agreement on a payment of \$XX.00 per foot of water depth per month? One full foot of water depth for one full month as of , 2011. In 2011 there were a couple months when the lake level had water depth on my property from 670695. Comments may be submitted via mail, email, fax or the project website with attention to: Dana Coburn, Chief, Environmental Branch, Planning and Environmental, USACE, Little Rock District, P.O. Box 867, Little Rock, AR 72203	What changes	if any, would	vou like to se	e at the lake	,	
After this last flood period I had to rework my private drive down to my dock, \$700.00, to keep my neighbor happy we easement on my property down to his dock. How is the Corps of Engr's going to handle the problem of Corps use of private poroperty when the water level of the Lake is above 670 because of water retention in flooding conditions? Could there be an agreement on a payment of \$XX.00 per foot of water depth per month? One full foot of water depth for one full month as of , 2011. In 2011 there were a couple months when the lake level had water depth on my property from 670695. Comments may be submitted via mail, email, fax or the project website with attention to: Dana Coburn, Chief, Environmental Branch, Planning and Environmental, USACE, Little Rock District, P.O. Box 867, Little Rock, AR 72203		, ii diiyy wodid	you like to se	to the lake		
easement on my property down to his dock. How is the Corps of Engr's going to handle the problem of Corps use of private poroperty when the water level of the Lake is above 670 because of water retention in flooding conditions? Could there be an agreement on a payment of \$XX.00 per foot of water depth per month? One full foot of water depth for one full month as of , 2011. In 2011 there were a couple months when the lake level had water depth on my property from 670695. Comments may be submitted via mail, email, fax or the project website with attention to: Dana Coburn, Chief, Environmental Branch, Planning and Environmental, USACE, Little Rock District, P.O. Box 867, Little Rock, AR 72203	Additional com	ments on the	Master Plan I	Revision or al	out issues th	at should be studied:
Environmental Branch, Planning and Environmental, USACE, Little Rock District, P.O. Box 867, Little Rock, AR 72203	easement on my pr poroperty when th agreement on a pay	operty down to his e water level of the yment of \$XX.00 p	dock. How is the Lake is above 6' er foot of water d	Corps of Engr's 70 because of war epth per month?	going to handle the er retention in flo One full foot of w	ne problem of Corps use of private boding conditions? Could there be an ater depth for one full month as of Jan
Fax: (501) 324-5605, Email: CESWL-BSMasterPlan@usace.army.mil		Branch, Planning	and Environmen	tal, USACE, Little	Rock District, P.	O. Box 867, Little Rock, AR 72203.
Website: http://go.usa.gov/5hGF						
Written comments must be postmarked, e-mailed, faxed, or otherwise submitted by September 30, 2014.	Written co	mments must be	postmarked, e-r	nailed, faxed, or	otherwise subm	itted by September 30, 2014.
Age 18-29 30-40 41-50 51-64 65 and older (optional)		18 – 29	30 – 40	41-50	51 – 64	65 and older



Please use this form to respond to the following three questions that will be asked in this workshop. You may also use this form to provide additional comments about how you would like to see the Bull Shoals Lake Master Plan revised or on the issues that should be studied before a decision is made on Master Plan revisions.

Your Na Priv	acy A	ct of 1	974,	5 U.S.	C. § 552a
E-mail:					
How would you	like to see Bu	II Shoals Lake	e in 20 years?	Keep 11	- Like it is
What about Bul	Shoals Lake - chear	s most impor			east important to you?
What changes,	if any, would y	you like to se	e at the lake?		
					at all and be estudied.
ALL The hou	gh clensity	1 design	ated ak	eas Not cu	ARENTLY being used, go
DOCK.	CASIER SOIL	people A	LLow peopl	e To make	IT EASIER TO get To then
HAVE CONS	TUNT Rule	s for Po	cks!		
Comments m	ay be submitted s	via mail, email, f and Environmen	ax or the project tal, USACE, Little	t website with at Rock District, P. asterPlan@usace	tention to: Dana Coburn, Chief, O. Box 867, Little Rock, AR 72203. .army.mil
	, ,		e: http://go.usa.		
Written co	mments must be				itted by September 30, 2014.
Age (optional)	18 – 29	30 - 40	41-50	51 - 64	65 and older



Please use this form to respond to the following three questions that will be asked in this workshop. You may also use this form to provide additional comments about how you would like to see the Bull Shoals Lake Master Plan revised or on the issues that should be studied before a decision is made on Master Plan revisions.

Feel free to take an extra form and send it back by September 30, 2014, to USACE at the addresses below. vacy Act of 1974, 5 U.S.C. § 552a Address E-mail: How would you like to see Bull Shoals Lake in 20 years? 15 NOW ... LIMITED ACCESS What about Bull Shoals Lake is most important to you? What is the least important to you? ISHERY & WINDLITE HABITAT IF FOLKS WOULD US What changes, if any, would you like to see at the lake? MORE AT LEAST MORE KESTRICTED dditional comments on the Master Plan Revision or about issues that should be studied: Comments may be submitted via mail, email, fax or the project website with attention to: Dana Coburn, Chief, Environmental Branch, Planning and Environmental, USACE, Little Rock District, P.O. Box 867, Little Rock, AR 72203. Fax: (501) 324-5605, Email: CESWL-BSMasterPlan@usace.army.mil Website: http://go.usa.gov/5hGF Written comments must be postmarked, e-mailed, faxed, or otherwise submitted by September 30, 2014. 18 - 2941 - 5051 - 6465 and older Age 30 - 40(optional)



Please use this form to respond to the following three questions that will be asked in this workshop. You may also use this form to provide additional comments about how you would like to see the Bull Shoals Lake Master Plan revised or on the issues that should be studied before a decision is made on Master Plan revisions.

The second second second second second	a decision is made o an extra form and ser			ISACE at the adds	esses helow	
Your N	ivacy A	ct of 1	974, 3	5 U.S.	C. § 552a	
Addres						
E-mail:					- 1	
How would y	you like to see B	ull Shoals Lak	e in 20 years	The The	same, but	_
better	boat d	ock ac	ess f	or Se	NOIRS	
What about	Bull Shoals Lake	is most impo	rtant to you?	What is the I	east important to you?	
That u	ve prot	ect the	e beau	ty of	our lake	
of the	t gettis	1 like	_ /Able	- Hock	or Lake	
						Ξ,
	es, if any, would				old grand tathe	I la
	ina sho		e dos	ta 1110	9 Apart -	_
	110	- 101 15	0 ,010.11			
					at should be studied:	
was The	e beauti	ful la	Ked	and in	e only to rea	_ SO N
	al Branch, Planning	이 경험에 가장 보면 보고 있다. 이번 생각이 없는데	tal, USACE, Little	Rock District, P.	tention to: Dana Coburn, Chief, O. Box 867, Little Rock, AR 72203 army.mil	
		Website	: http://go.usa.g	gov/5hGF		
Written	comments must be	postmarked, e-n	nailed, faxed, or	otherwise subm	itted by September 30, 2014.	
Age	18 – 29	30 – 40	41-50	51 - 64	65 and older	

(optional)



Please use this form to respond to the following three questions that will be asked in this workshop. You may also use this form to provide additional comments about how you would like to see the Bull Shoals Lake Master Plan revised or on the issues that should be studied before a decision is made on Master Plan revisions.

Feel free to take an extra form and send it back by September 30, 2014, to USACE at the addresses below.

Your Na Drivocy Act of 107/

Address	vacy \neg		1314,	<i>J</i> U.S.	.c. g 552a
E-mail:					
How would yo	ou like to see Bu	Ill Shoals Lak	e in 20 years	JUST VER LAG	- LIKE IT 15 CE OF OZARKS
	HE LAKE				
What about B	ull Shoals Lake	is most impo	rtant to you?	What is the le	east important to you?
MONITO	RCIALIZ	ING IT	PLUS	ENSURIA	UG WATER QUALITY AGE INTO THE
EVERY TO BE	THING IN	VOLVINI DITH PE	G THE	LAKE IS	IMPORTANT & NO
What changes		you like to se	e at the lake?	TREAT	EVERYONE
Additional cor	LD APPRE	Master Plan R	Revision or ab R Cory	out issues the	at should be studied:
	Branch, Planning	and Environmen	tal, USACE, Little	Rock District, P.	tention to: Dana Coburn, Chief, O. Box 867, Little Rock, AR 72203.
	Fax: (501		ail: <u>CESWL-BSMa</u> e: http://go.usa.g	sterPlan@usace	.army.mil
Written c	omments must be				itted by September 30, 2014.
Age	18 – 29	30 – 40	41 – 50	51 – 64	65 and older
(optional)					



Please use this form to respond to the following three questions that will be asked in this workshop. You may also use this form to provide additional comments about how you would like to see the Bull Shoals Lake Master Plan revised or on the issues that should be studied before a decision is made on Master Plan revisions.

reei free to take an ex					1 1	1
Your Na Pri	acy A	ct of	1974	, 5 U.	S.C. § 5	552a
Mary Sec.						
E-mail:				1		
How would you	like to see Bull	Shoals Lake	in 20 years?	BASICAL WELL-MAN	My Ale SA	Privacy Act of 1974, 5 U.S.C. § 5
ALE VER	y well ple	used wis	the Bull S	hod has	C. It DEA	RS AD
Compatist	w to hoke	of The	PARIL S			2
Clanw Charles	I Shoals Lake is	s most impor	tant to you?	What is the le	ast important to yo	ting _
Arris Can	prites a	public 5	using in in a g	Wast the	wat use he was appeared	ation lay
Hway. Or	is an avoid w	ou like to see	at the lake?	N.06 1	heat decking	rames
What changes,	if any, would y	ou like to see	6 Availe	hile sil	s to buy	assolites
it post b	19 Taites	Corps C	Kave the	L'aprol	the Coler	we '
Additional com	ments on the N	Aaster Plan R	evision or ab	out issues tha	at should be studied	d:
Conto of	tation the	Privacy I	Act of 197	4,5 U.S.	C. § 552a Ah Lasted Ag Wanto Vision Todo to Ante	timy hove
Comments in	Branch, Planning a	nd Environment	tal, USACE, Little	Rock District, P.	tention to: Dana Coburn O. Box 867, Little Rock,	n, Chief, AR 72203.
	Fax: (501			sterPlan@usace	.army.mm	
			: http://go.usa.g		itted by Contember 20	2014
Written co	mments must be	oostmarked, e-n	nailed, faxed, or	otherwise subm	itted by September 30,	2014.
Age	18 – 29	30 - 40	41 - 50	51 - 64	65 and older	
(optional)						



Please use this form to respond to the following three questions that will be asked in this workshop. You may also use this form to provide additional comments about how you would like to see the Bull Shoals Lake Master Plan revised or on the issues that should be studied before a decision is made on Master Plan revisions.

be studied before a decision is made on Master Plan revisions.

Feel free to take an extra form and send it back by September 30, 2014, to USACE at the addresses below.

Your Na Priv	acy A	ct of 1	974.	5 U.S.	C. § 552	2a
Address	,		,			
E-mail:						
and onlifers	te lake's na	tural beau	that rui	not permit	anged. shoreline devel ural scenery, I Table Rock	like
What about Bull	Shoals Lake i	s most impor	tant to you?	What is the le	east important to y shore lines.	ou?
Least Impor	tant Cleast	desireable): commerc	ial develo	pment.	
Drastically re Curtail the Additional commovers	as Environing duce the property of the Newtonian Control of the Newtoni	portion designated boat dock Master Plan R L hiking t	ensitive Are inated High permits. evision or ab rails for t	as (green) n- and Low out issues the	triple the Cor and Wildlife Mu Density Recrea at should be studie to enjoy and akeview.	tion
Environmental E	Fax: (501	and Environment) 324-5605, Ema Website	tal, USACE, Little ail: CESWL-BSMa e: http://go.usa.e	e Rock District, P. esterPlan@usace gov/5hGF	tention to: Dana Cobur O. Box 867, Little Rock, .army.mil itted by September 30,	AR 72203.
Age (optional)	18 - 29	30 - 40	41-50	51-64	65 and older	



Please use this form to respond to the following three questions that will be asked in this workshop. You may also use this form to provide additional comments about how you would like to see the Bull Shoals Lake Master Plan revised or on the issues that should be studied before a decision is made on Master Plan revisions.

Feel free to Drive	12CV A	of of 1	07/ L	SACE at the addres	C. § 552a
Your Na	acy A		314,	<i>)</i> 0.3.	C. 3 332a
Address					
E-mail:					
En itis cli	ear water, e for it t	o stay q	ing and u	rea lik	asts leve this lake ad will broats. We as to see it stocked
IMPERTANTS 1	CLEAR WATE	12, 900d t	15 hing,	STABLE la	east important to you?
What changes,	if any, would y	you like to se	e at the lake?	MOREFI	sh Stocked.
Additional com	nments on the I	Master Plan R	evision or ab	out issues th	at should be studied:
Comments n Environmental	Branch, Planning a	and Environmen	ax or the project tal, USACE, Little ail: CESWL-BSMa	Rock District, P.	tention to: Dana Coburn, Chief, O. Box 867, Little Rock, AR 72203. e.army.mil
			: http://go.usa.g		
Written co	omments must be	postmarked, e-n	nailed, faxed, or	otherwise subm	itted by September 30, 2014.
Age (optional)	18 - 29	30 – 40	41 - 50	51-64	65 and older



Please use this form to respond to the following three questions that will be asked in this workshop. You may also use this form to provide additional comments about how you would like to see the Bull Shoals Lake Master Plan revised or on the issues that should be studied before a decision is made on Master Plan revisions.

Your N Pri	vacy A	ct of 1	974,	5 U.S.	.C. § 58	52a
E-mail						
use (con	apartme	s) areas	5. Defin	tely do	not want	olic Motels, ck has.
What about B					east important t	
Maintair		oreline hey	, with	n reaso	operty on D. It pro erosion 1 usable.	ners to perty
We wou	Privacy Act of 1 cy Act of 1974, 5	974, 5 U.S.(cy Act of 19 re e Valu C. § 552a	pout issues the 174,5 U.S.C Lated, R here ar	t one tim	ne. there
	Branch, Planning	and Environmen) 324-5605, Em a	tal, USACE, Little	Rock District, P. esterPlan@usace	tention to: Dana Co O. Box 867, Little Ro .army.mil	
Written co	omments must be				itted by September	30, 2014.
Age (optional)	18 – 29	30 – 40	41-50	51 – 64	65 and older	



Please use this form to respond to the following three questions that will be asked in this workshop. You may also use this form to provide additional comments about how you would like to see the Bull Shoals Lake Master Plan revised or on the issues that should be studied before a decision is made on Master Plan revisions.

Feel free to take an extra form and send it back by September 30,2014, to USACE at the addresses below. vacy Act of 1974, 5 U.S.C. § 552a Addre E-ma How would you like to see Bull Shoals Lake in 20 years? What about Bull Shoals Lake is most important to you? What is the least important to you? __ What changes, if any, would you like to see at the lake?___ Newsly Recreation naire area Comments may be submitted via mail, email, fax or the project website with attention to: Dana Coburn, Chief, Environmental Branch, Planning and Environmental, USACE, Little Rock District, P.O. Box 867, Little Rock, AR 72203. Fax: (501) 324-5605, Email: CESWL-BSMasterPlan@usace.army.mil Website: http://go.usa.gov/5hGF Written comments must be postmarked, e-mailed, faxed, or otherwise submitted by September 30, 2014. 41 - 5051 - 6465 and older Age 30 - 40(optional)



Please use this form to respond to the following three questions that will be asked in this workshop. You may also use this form to provide additional comments about how you would like to see the Bull Shoals Lake Master Plan revised or on the issues that should be studied before a decision is made on Master Plan revisions.

	acy Ac	C.			C. § 552	2a
E-ma						
	u like to see Bu			? Store	feshing !	Pots
What about Bu	ull Shoals Lake	is most impo	ortant to you?	What is the l	east important to yo	ou?
What changes	, if any, would	you like to se	1	e a Cas	sino Tour	ist
Additional con Privacy Act	of 1974, 5 U	Master Plan .S.C. § 552	Revision or at	out issues the	at should be studied trailer that	- 1-
	Branch, Planning	and Environmen L) 324-5605, Em	tal, USACE, Little	Rock District, P. sterPlan@usace	tention to: Dana Coburn O. Box 867, Little Rock, A army.mil	
Written co	omments must be	postmarked, e-r	mailed, faxed, or	otherwise subm	tted by September 30, 2	.014.
Age (optional)	18 – 29	30-40	41 – 50	51 - 64	65 and older	



Please use this form to respond to the following three questions that will be asked in this workshop. You may also use this form to provide additional comments about how you would like to see the Bull Shoals Lake Master Plan revised or on the issues that should be studied before a decision is made on Master Plan revisions.

	extra form and send				C. § 552a
Your N IV Addre: E-mail	acy A		<i>31</i> 1 , <i>3</i>	<i>.</i> 0.0.	0. g 002a
any way to	to mainta	in the la	Ke as it	is Not	maintained in infiltration in sure what would ik that's seemingly
What about Bu FOR HUS been fo	lake ton	emaino	rtant to you? As beaut Ye pune	-ifully	clear as it has
to us t live clos ideals u	e to the	lake, no	ry unde tsure t ropenty	hoy real	area fairly close places where peoply by abide by same denti
Comments r Environmental	Branch, Planning a	and Environmen) 324-5605, Em a	tal, USACE, Little ail: <u>CESWL-BSM</u>	Rock District, P. sterPlan@usace	tention to: Dana Coburn, Chief, O. Box 867, Little Rock, AR 72203.
Written co	omments must be		e: http://go.usa.p nailed, faxed, or		itted by September 30, 2014.
Age (optional)	18-29	30 – 40	41 – 50	51-64	65 and older



Please use this form to respond to the following three questions that will be asked in this workshop. You may also use this form to provide additional comments about how you would like to see the Bull Shoals Lake Master Plan revised or on the issues that should be studied before a decision is made on Master Plan revisions.

YOUR N Pri	vacv A	ct of 1	974. 5	5 U.S.	C. § 552a
Addres			· · · · ·		0.5000
Addres					
-1.0					
E-mail:	O.			110	
How would vo	u like to see Bu	II Shoals Lake	in 20 years?	Clean	and
beauti	ful u	with th	e sam	e plus	/ green water
we s	low ha	we			
What about Ri	ull Shoals Lake	is most impor	rtant to you?	What is the le	east important to you?
a AAA	w body		ater to	hat ca	n always be
used	Jan St	antily "	auting	7.6	ling, badting an
some	of the o			water	craft in the
larger	Vaccas.	gend s	not be	ack is	cores ar clas
to pape	elated a	lock as	easl.		
				4 1	70-21
What changes	, if any, would	you like to se	e at the lake?	W su	more places
		els . T	suces of	a nane	dicap people to
have a	ccess.				
TRANSPORT				! 41-	at about the studieds The S
Additional cor	nments on the	Master Plan R	levision or ab	out issues th	at should be studied:
Qualis	le when	Tion of	let A	seed as	wantian
and we	V. Ron	be I c	ederal a	governs	ment but it
helan	as to us	e the	parald	D.	
	0	V			
Comments	may be submitted	via mail, email, f	ax or the project	website with at	tention to: Dana Coburn, Chief,
Environmenta	Branch, Planning	and Environment	tal, USACE, Little	Rock District, P.	O. Box 867, Little Rock, AR 72203.
	Fax: (501	L) 324-5605, Em a			e.army.mii
			:: http://go.usa.g		
Written c	comments must be	postmarked, e-n	nailed, faxed, or	otherwise subm	itted by September 30, 2014.
Age	18 – 29	30 - 40	41-50	51 - 64	65 and older
Age (optional)	10-23	0			\otimes
1-1-1-1-1					~



Please use this form to respond to the following three questions that will be asked in this workshop. You may also use this form to provide additional comments about how you would like to see the Bull Shoals Lake Master Plan revised or on the issues that should be studied before a decision is made on Master Plan revisions.

Feel free to take an extra form and send it back by September 30, 2014, to USACE at the addresses below.

Privacy Act of 1974, 5 U.S.C. § 552a

	ou like to see Bull				COVE	THE PACT
THAT 1	T HASNIT	BEEN	DEVELDA	ED WITH	+ ALDT I	of ACCESS
POINTS	COMMERC	ise vi	wrines	LIKE ,	HOTELS, C	BNOO'S,
CLVBS	RISTAURA	ers, Ri	ESONTS	ETC -	AU OF	WHICH
would	BAING MOR	E TRAL	acic to	THE AR	EA & KISI	TONG PRESSUR
	ull Shoals Lake is					
MAR M	SHOW - I				A MONT	4 - I'M
AWED A			SONCTVE		THE LAKE	AXA HOW
REMOTE					TEX 60+ 1	YEADS -
50 /HC	LEAST IMP	MINNT	CHANC	TANK MINISTER TO BE	(D) BE	VEW BIKUESS
LIKE R			ESTAURAL		0'5, STOR	S, DR ANYI
THUT WE	MAD BRIN	2 MONE	MATTER	C/PRES	SURE 70	THE LIKE
Thought to the same	i, if any, would you					CE @
		ICULT		1	WITH THE	**
	OCK - MT				12000 1	DU VI WOOD
T3455 6	OCKS.					RICHTIVE
Additional con	nments on the M					
ENJOYE	n the ne	EDUC 14			VOLT IN	FORMATIVE,
PERHAPS	AFFER 1	HE MAST	ER PLAS			US UP DATED
You can	LOVIK AT	THE L	on DENSI		CREATION	AREA'S
AND AG	CESS SHONE		NAGEMER		AND ALLE	
HOME DU	vons TO 6	TRVILE	PERMITS	Im 11	UVANE DOG	US
	may be submitted via					
Environmental	Branch, Planning an					Rock, AR 72203.
	Fax: (501)	324-5605, Emai	I: CESWL-BSMa	sterPlan@usac	e.army.mil	hanks -
		Website:	http://go.usa.g	ov/5hGF		1 Cut
				CONTRACTOR OF THE PARTY OF THE		
Written co	omments must be po	stmarked, e-ma	ailed, faxed, or	otherwise subn	nitted by Septemb	er 30, 2014.
Written co	omments must be po	ostmarked, e-ma	ailed, faxed, or o	otherwise subn 51 – 64	nitted by Septemb	



Please use this form to respond to the following three questions that will be asked in this workshop. You may also use this form to provide additional comments about how you would like to see the Bull Shoals Lake Master Plan revised or on the issues that should be studied before a decision is made on Master Plan revisions.

Feel free to take an extra form and send it back by September 30, 2014, to USACE at the addresses below vacy Act of 1974, 5 U.S.C. § 552a Addres E-mail How would you like to see Bull Shoals Lake in 20 years? _____ Much as if is today! Undaveloped Stare line; Clean water EMPHASIS on Fishing and hunting on Curp properties. What about Bull Shoals Lake is most important to you? What is the least important to you? _____ Clean Clear water Good Fish Habitat " wild " underelowed Share lives What changes, if any, would you like to see at the lake? Since the lake has been allued to rise to 659', Many of the "undereloyed" boat launch areas need to be altered to ease the process and to imprime purking. Ease rules to make this Additional comments on the Master Plan Revision or about issues that should be studied: Agricultural russoff must be controlled. Comments may be submitted via mail, email, fax or the project website with attention to: Dana Coburn, Chief, Environmental Branch, Planning and Environmental, USACE, Little Rock District, P.O. Box 867, Little Rock, AR 72203. Fax: (501) 324-5605, Email: CESWL-BSMasterPlan@usace.army.mil Website: http://go.usa.gov/5hGF Written comments must be postmarked, e-mailed, faxed, or otherwise submitted by September 30, 2014. 65 and older 51 - 6430 - 4041 - 50Age 18 - 29(optional)



Please use this form to respond to the following three questions that will be asked in this workshop. You may also use this form to provide additional comments about how you would like to see the Bull Shoals Lake Master Plan revised or on the issues that should be studied before a decision is made on Master Plan revisions.

Your Name/Or	gamzacic				
Address:				,	
E-mail:					
L-man.					
How would you	u like to see Bu	III Shoals Lake	e in 20 years?		
	Tues Live	- 17 .5 -	Tannu	Harnette.	10-1 Slan- 1,111
	CEAN	11 10	100119-	YM DEVE LE	OPED SHORE LINE
	<i>CC7/10</i>				
What about Bu	III Shoals Lake	is most impo	rtant to you?	What is the l	east important to you? _
1.0	11111 == 1	V		-//	2 1 2 7 1 1
CLEAN	WATER			t/16H	POWER BOATING
F15H61	NG 1				
1101.01	1FF 1/18.	+1-			
FISH WILDL	IFE HABU	141			
What changes,	if any, would	you like to se FOR HO	e at the lake?	OWNE	es on Lake at should be studied:
What changes,	if any, would	you like to se FOR HO	e at the lake?	OWNE	es ON LAKE
What changes,	if any, would the Access	you like to see FOR HO Master Plan R	e at the lake?	OWNE)	es on Lake at should be studied:
What changes, Asy Additional com	ments on the large be submitted to Branch, Planning a	you like to see FOR HO Master Plan R	e at the lake? HE LAKE Evision or ab ex or the project cal, USACE, Little	out issues the	at should be studied:
What changes, Asy Additional com	ments on the large be submitted to Branch, Planning a	you like to see FoR Ho Master Plan R via mail, email, fa and Environment) 324-5605, Ema	e at the lake? HE LAKE Evision or ab ex or the project cal, USACE, Little	out issues the website with at Rock District, P	at should be studied:
Additional com Comments in Environmental	if any, would a Access ments on the land and be submitted as Branch, Planning a Fax: (501)	you like to see FOR HO Master Plan R via mail, email, fa and Environment 1) 324-5605, Ema Website	e at the lake? HE LAND Revision or ab ax or the project cal, USACE, Little cal, USACE, Little cal; CESWL-BSMa: http://go.usa.g	website with at Rock District, P sterPlan@usace	at should be studied:
Additional com Comments in Environmental	if any, would a Access ments on the land and be submitted as Branch, Planning a Fax: (501)	you like to see FOR HO Master Plan R via mail, email, fa and Environment 1) 324-5605, Ema Website	e at the lake? HE LAND Revision or ab ax or the project cal, USACE, Little cal, USACE, Little cal; CESWL-BSMa: http://go.usa.g	website with at Rock District, P sterPlan@usace	at should be studied: etention to: Dana Coburn, Chie .O. Box 867, Little Rock, AR 72.



Please use this form to respond to the following three questions that will be asked in this workshop. You may also use this form to provide additional comments about how you would like to see the Bull Shoals Lake Master Plan revised or on the issues that should be studied before a decision is made on Master Plan revisions.

Pri	Jacy A	ct of 1	974	5115	C. § 552a
	vacy / ii		σ_{T}	<i>J</i>	O. 3 002a
Addres					
E-mail					
				dlan	and shope line
			e in 20 years?		and stione LINE
IN deve	copen				
What about B	ull Shoals Lake	is most impo	rtant to you?	What is the le	east important to you?
ACCIESS	For FI	SHING &	SWIMM	INT - C	HING
Comence	in Boat	Docks	TURMA	newl Fis	AING
What changes	if any, would	ou like to se	e at the lake?	T WO	ULJ LIKE TO SEE
THE PER	DDIE THAT	OUN 1	LANY & DO	OCKS ON	THE LAKE BE
ABLE TO	USE THE	m WITH	LIMITE	d REST	RICTIONS
Additional cor	mments on the	Master Plan R	levision or ab	out issues th	at should be studied:
T mand	SUCCEST	THAY TH	E CORD 1:	SSUF PER	MITS, ANNULLY OR
BIANNOL	14 TO PROX	ronty our	NORS BUR	n 65 1	O DRIVE TO THERE
Dents.	AT NOMAN	AL FEE.	7H15 WOL	ILd GIVE	THE CORP A NEW
SOUNDE	OF REVENUE	- AND GIV	F THE AC	TIREE'S A	N OPPURTUNITY TO
USE THIN	A REMAN	VING VER	MS & INLI	-5 THI BUT	AT THE LAKES
Comments	may be submitted	ia mall, email, f	ax or the project	website with at	tention to: Dana Coburn, Chief,
Environmenta	l Branch, Planning a	and Environmen	tal, USACE, Little	Rock District, P.	O. Box 867, Little Rock, AR 72203.
	Fax: (501		ail: CESWL-BSMa		e.army.mii
			:: http://go.usa.g		
Written o	comments must be	postmarked, e-n	nailed, faxed, or	otherwise subm	itted by September 30, 2014.
Age	18 – 29	30 – 40	41 – 50	51 – 64	65 and older
(optional)	0	0			00
A. B. Carrows V.					\sim



Please use this form to respond to the following three questions that will be asked in this workshop. You may also use this form to provide additional comments about how you would like to see the Bull Shoals Lake Master Plan revised or on the issues that should be studied before a decision is made on Master Plan revisions.

Your Na Pri	vacy A	ct of 1	974, 8	5 U.S.	C. § 552a	
Address					-	
E-mail:						
the excessive	has no reserve the brush to be the down ava Hunting being	is benefits removed all	back to le buing better: al residents	acess to we at a lower co	equilated by reverting the menioused by all the Make the energy of instead & solling it which as point 13. And	Towns
					being fined by park rong	
least impalt	land - Corps &	Engineers d	ictatorship in	attallting to	Manage and Misso hanage	e de
the lake is being short	making a path as control due to a	to the water to reside, povernment a Master Plan F March an co	and picking ats. Pay poor ponership of ex Revision or ab	up acrowheads party taxes to cessive parcels out issues the aships and so	ding take lines fining. Restore ownership as the communities that as of land surrounding take. At should be studied: hads due to unnecessary	<u>e</u>
	l Branch, Planning a	nd Environmen) 324-5605, Em	tal, USACE, Little	Rock District, P. sterPlan@usace	rention to: Dana Coburn, Chief, D. Box 867, Little Rock, AR 7220 army.mil	
Written	comments must be p	oostmarked, e-r	nailed, faxed, or	otherwise submi	tted by September 30, 2014.	
Age (optional)	18-29	30 – 40	41-50	51 - 64	65 and older	



Please use this form to respond to the following three questions that will be asked in this workshop. You may also use this form to provide additional comments about how you would like to see the Bull Shoals Lake Master Plan revised or on the issues that should be studied before a decision is made on Master Plan revisions.

recifice to take an	extra joini and sent	a it buck by septer	0	1	2323 2010 111
Your Nan	ivacv A	Act of	1974	.5 U.S	S.C. § 552a
Address:	rudby r		,	00.0	7.3.3 30 <u>2</u> &
ridai cooi					
and the same					
E-mail:					
How would yo	u like to see Bu	ıll Shoals Lak	e in 20 years	· Jus	T like it is
T T)	1.4 4	,			
-+ //	and 11			Masi	
2091	ood c	ne in	500	LITIEL	lenty of
poar	1 amp	s and	Tace	11/18	
			V 30 11 1		
What about Bu	Ill Shoals Lake	is most impo	rtant to you?	What is the l	east important to you?
Mart	i m a ant	ant is	The	-/	WATER F.
Fil.	import	and 10	PATION	Clean	Water For To Power
1 1501	ng and	26117	1.5	and 1	13 10000
gine	railing	apilit	7		
	-				
What changes	, if any, would	you like to se	e at the lake	· No	changes-
Tusi	t lear	e it	- T	- 10	
- VUSI	/ fear	- //	25 //	13	
To Table Salt	ar v to to				
Additional con	ments on the	Master Plan F	Revision or al	out issues th	at should be studied:
Commonts	nay he submitted	via mail email f	av or the project	t wahsita with at	tention to: Dana Coburn, Chief,
	The rate of the state of the st	Secretaria de la companya del companya de la companya del companya de la companya			O. Box 867, Little Rock, AR 72203.
				asterPlan@usace	
		Website	e: http://go.usa.j	gov/5hGF	
Written co	omments must be				itted by September 30, 2014.
Age	18 – 29	30 – 40	41 – 50	51 - 64	65 and older
(optional)	10-23	30-40	71-30	51 04	os and order



Please use this form to respond to the following three questions that will be asked in this workshop. You may also use this form to provide additional comments about how you would like to see the Bull Shoals Lake Master Plan revised or on the issues that should be studied before a decision is made on Master Plan revisions.

Your Na Pri	vacy A	ct of '	1974,	5 U.S	.C. § 552a	
Address			,		•	
Spiles						
E-mail:						
or Post	Driving DI	Also W	from Co	rp. Land	e that would exer white par	
What about Bi Public Acc harm ec	ull Shoals Lake ess any wh c systum	is most impo ere on L wild hige	rtant to you? Ske by b	What is the I	east important to you?) That does not	_
Less I imp	cotant - P	rivately o	uned floor	ting stalls	- TOO MANY	Ξ
all roads	, if any, would so derives to	o lakesh	ore - 90	lose ALL	Cutthe signage a Rublic Hunting 28 Forests	<u>1</u>
Additional con	nments on the	Master Plan F	Revision or ab	out issues th	at should be studied:	=
Comments r Environmental	Branch, Planning	and Environmen	tal, USACE, Little	t website with at e Rock District, P asterPlan@usace	tention to: Dana Coburn, Chief, O. Box 867, Little Rock, AR 72203 army.mil	
	12. 510.32.74 Table	With the second	e: http://go.usa.			
Written co	omments must be	postmarked, e-r	mailed, faxed, or	otherwise subm	itted by September 30, 2014.	
Age	18 – 29	30 – 40	41 - 50	51 – 64	65 and older	
(optional)						



Please use this form to respond to the following three questions that will be asked in this workshop. You may also use this form to provide additional comments about how you would like to see the Bull Shoals Lake Master Plan revised or on the issues that should be studied before a decision is made on Master Plan revisions.

Feel free to take an extra form and send it back by September 30, 2014, to USACE at the addresses below. rivacy Act of 1974, 5 U.S.C. § 552a Address: E-mail: he Same, How would you like to see Bull Shoals Lake in 20 years? What about Bull Shoals Lake is most important to you? What is the least important to you? What changes, if any, would you like to see at the lake? Additional comments on the Master Plan Revision or about issues that should be studied:

Dana Coburn, Chief Environmental Branch, Planning and Environmental Little Rock district, U.S. Army Corps of Engineers P.O. Box 867 Little Rock, AR 72203

Bull Shoals Lake Master Plan Revision and Environmental Assessment


Ms. Coburn:

We have visited Bull Shoals Lake (BSL) now for the past 30 years. Although we live in our plan has always been to retire and settle in Arkansas for our next 30 years. In our opinion, the beauty of the land, wildlife, and lake surpasses many areas by far. I must say, it was a startling sight when the post-card came to us in the mail concerning the above mentioned meeting. It saddens us to think that BSL may someday turn into another "Lake of the Ozarks".

I think you know as well as we do that as soon as you allow more business, homes, roads, and docks on the lake (if that's the plan) that's exactly what you will have, another "Lake of the Ozarks". Dirty, disgusting, filthy water and even with all the chaos there is still only seasonal money to be made. Mankind has an uncanny knack for destroying and disrespecting beautiful creations such as BSL. Therefore, you MUST stand firm on the current restrictions. It has, and always will be, any one person's choice to live in any given area. If it's a matter of revenue, well then, you shouldn't live there. Don't destroy one of the few remaining sanctuary's left in the Midwest, please.

I'm sure the people wanting to challenge the restrictions could care less about anything other than making a profit off of the lake. Dollar signs are all they see. Don't give in to greed. BSL is a gem, keep it that way.

I have highlighted "Lake of the Ozarks" so when you read this letter that cesspool stands out and reminds you of what may be to come. Money has always been the root of all evil and it continues to be so. Find another way to create revenue for the residents and businesses on or near this area.





Please use this form to respond to the following three questions that will be asked in this workshop. You may also use this form to provide additional comments about how you would like to see the Bull Shoals Lake Master Plan revised or on the issues that should be studied before a decision is made on Master Plan revisions.

rivacy Act of 1974, 5 U.S.C. § 552a

Addres						
						e e
E-mail:						
How would ve	ou like to see B	ıll Shoals Lak	e in 20 years	2 4101117	LIKE TO	588
	BOAT -			The second second second		
	IP. STYR					
						sucremed and
	ull Shoals Lake いてー Fいらり	The state of the same of the s			A CONTRACTOR OF THE PARTY OF TH	t to you?
	MKE TO					,
						STATE THE
i e						
	MPOR TAIN					Nous
	DOM FILL			The state of the s		NOW.
	s, if any, would					
						CITIZENS SY CAUS OF
GASOLINE						- PERHAPS F
"PERMI-	T' SO LUTI	ON TO T	HOSE HA	NOICAPPER	OR OUTER	65
Consiste Con	/ 1 - 0	nestina	A 4	- linneri	11111	lad es D
Vera a	vell one	, X		lelight	hel hel	stil
person	ned to su	iiale el	sand	anderd	20000	places.
Queste	ins. O					0
-0				The same of		200
	may be submitted to Branch, Planning a					
Livilotiticita			ail: CESWL-BSMa			100K, All 12203
		Website	: http://go.usa.g	gov/5hGF		
Written c	omments must be	postmarked, e-n	nailed, faxed, or	otherwise subm	itted by Septemb	er 30, 2014.
Age	18 - 29	30 – 40	41 - 50	51 - 64	65 and older	
(optional)					(Pa)	



Rease use this form to respond to the following three questions that will be asked in this workshop. You may also use this form to provide additional comments about how you would like to see the Bull Shoals Lake Master Plan revised or on the issues that should be studied before a decision is made on Master Plan revisions.

ALL THE COURT OF T	acy A	,		COM ACCURATION OF THE PARTY OF	.C. § 552a
E-mai					
How would yo	u like to see B	ull Shoals Lak	ce in 20 years	? MOR	E PUBLIC MCGESS.
					east important to you?
What changes					e Pen grave lat
					at should be studied:
					tention to: Dana Coburn, Chief, O. Box 867, Little Rock, AR72203.
) 324-5605, Ema	ail: CESML-BSMa	asterPlan@usace	
Written co	mments must be		e: http://go.usa.ç nailed, faxed, or		itted by September 30, 2014.
Age	18-29	30-40	41-50	51-64	65 and older
(optional)	.0			0	(B)

Subject: Date:	[EXTERNAL] Bull Shoals master plan comments Friday, August 29, 2014 2:58:28 PM
Dana Coburn, C	Phiof
·	
Environmental I	
CESWL-BSMasto	erPlan@usace.army.mil
August 29, 201	4
Dear Ms. Cobur	n:
	ing you at the public meeting in Theodosia. In addition to my previous comments at meeting, I have two additional comments.
riparian corrido	ederally endangered bat species from Tumbling Creek Cave forage heavily over the r lands along the Big Creek Arm of Bull Shoals. In view of this use I recommend that all is area be classified as "Environmentally Sensitive".
Hollow downstr overlie the sprir to designated C	CE lands on the west side of Big Creek from approximately the mouth of Hampton eam to a point about 1,200 feet downstream of the Highway U bridge over Big Creek ng system that drains Tumbling Creek Cave. These lands are also immediately adjacent critical Habitat for the federally endangered Tumbling Creek Cavesnail (Antrobia culveri). buld be managed in such a manner as to recognize that they provide presumptive habita til.
Thank you.	
Sincerely,	
Privacy Act of 1974, 51	

From: To:

CESWL-BS Master Plan

Privacy Act of 1974, 5 U.S.C. § 552a	

 From:
 Privacy Act of 1974, 5 U.S.C. § 552a

 To:
 CESWL-BS Master Plan

wall docks......I sure don't.

Subject: [EXTERNAL] Bull Shoals Master Plan

Date: Friday, August 29, 2014 5:18:12 PM

Hello,

Privacy Act of 1974, 5 U.S.C. § 552a on Bull Shoals Lake. What has attracted us to Bull Shoals is the peaceful water that people like to enjoy without the issues of over crowding. From being on Table Rock we believe that the added pollution, noise, building etc would bring the same element to the lake. The prestine waters of Bull Shoals is like none other in the area. Though the added advertisement would somewhat benefit our resort, mom and pop run resorts, as seen on Indian Point at Table Rock, sit in the shadows of the condiminiums and struggle for guests. Once the lake is opened for more docks and building, the peaceful element will soon be gone. Its nice to be in the Ozarks, on a lake, and still have that being in the "Wilderness" feeling without parties, big boats, rough waters, etc. People ran from Lake of the Ozarks to Table Rock. Now they're running from Table Rock to Stockton Lake and Bull Shoals. I think that these are the signs of what NOT to do. There are small resorts on Lake of the Ozarks that the owners are having a hard time giving away. Take a look at a satalite pic of Lake of the Ozarks and Indian Point. I don't think you want your shoreline to be wall to

Thanks for your time and hope to be down there soon!





Please use this form to respond to the following three questions that will be asked in this workshop. You may also use this form to provide additional comments about how you would like to see the Bull Shoals Lake Master Plan revised or on the issues that should be studied before a decision is made on Master Plan revisions.

Your Priv	vacv	Act of	1974	1. 5 U	.S.C.	§ 552
Addre				.,		3
Addre						
E-mail						
L man						
How would yo	u like to see E	Bull Shoals Lak	ce in 20 years	? Natur	al Resi	casque
anserg.		deliona			4	iades
tocan	Lind	mas -	expan	21000	mds. /0	a mous
ascas.			•			
				A STATE OF THE STA		
What about Bu	ull Shoals Lak	e is most impo	ortant to you?	What is the l	east importan	t to you?
2 / / /		on sti			- /	
the	Joerge	ation	8			5
-						
-						
What changes	, if any, would	l you like to se	ee at the lake	· More	Blies	lede
Marrac	-\-	In To	Fx.	ranty)
]					
Additional con	nments on the	Master Plan I	Revision or ab	out issues th	at should be s	tudied:
-						
		duta mail amail d	fay ay the project	t wabsita with at	tention to: Dana	Coburn Chief
		d via mail, email, f g and Environmen				
		01) 324-5605, Em				
			e: http://go.usa.g	74		
Written co	omments must be	e postmarked, e-r	mailed, faxed, or	otherwise subm	itted by Septemb	per 30, 2014.
Age	18 – 29	30 – 40	41 – 50	51 – 64	65 and older	-
(optional)						



Please use this form to respond to the following three questions that will be asked in this workshop. You may also use this form to provide additional comments about how you would like to see the Bull Shoals Lake Master Plan revised or on the issues that should be studied before a decision is made on Master Plan revisions.

Addres	vacy A	ct of	1974,	5 U.S	5.C. § 58	o2a
E-mail:						
How would yo	ou like to see Br	ull Shoals Lak	ce in 20 years	?		
I would	o like	AHE BL TI	2 B K &	ro VE pa	REDAIN ,	B5 B~
What about B	ull Shoals Lake	is most impo	ortant to you?	What is the I	east important to	you?
Kell	0 /4 1	JNAT	ingl	AV 11	15.	
12010	110092	wit	0 00	NUT R	SED BY SIPELT Y NONY BO	NATER
					ve	
Additional con	mments on the	Master Plan I	Revision or al	out issues th	at should be studi	ied:
	Branch, Planning	and Environmen		Rock District, P.	tention to: Dana Cobu O. Box 867, Little Roc .army.mil	
		Website	e: http://go.usa.	gov/5hGF		
Written co	omments must be	postmarked, e-r	mailed, faxed, or	otherwise subm	itted by September 30	0, 2014.
Age (optional)	18-29	30 - 40	41 – 50	51-64	65 and older	



Please use this form to respond to the following three questions that will be asked in this workshop. You may also use this form to provide additional comments about how you would like to see the Bull Shoals Lake Master Plan revised or on the issues that should be studied before a decision is made on Master Plan revisions.

Feel free	vacv <i>E</i>	Act of	1974	. 5 U.	S.C. § (552a
Your N					3	
Addres						
E-mail						
- W (53-552)						
How would y	ou like to see B	ull Shoals Lal	ke in 20 years	?		
BEAR	CREEK	apm.			Us Rem	ain
the :	SAME W	110	excepti		1.0	
	1, 7		Road A	TV'S DE		
- n++	histime 1		pingo	TREET	RIMMINGS	m / m
		and 4 11	VIS BE	2R CREE	K Day 2	n Roac
What about B	Bull Shoals Lake	is most impo	ortant to you	What is the	least important to	you?
-/mp	ortant-	Keluk	EN FAK	e TOR T	rishing!	
disa	prove o	water	es fro	m B. 1	L Shools	Ø
	2	geino l	ised &	on' Coun	ty water	190,7
			Dept 3.			7
			regula			
What change	s, if any, would	you like to se	ee at the lake	?	J	
_ Kee	ep the	Lake C	leara	debre.		
			0			
Additional cor	mments on the	Master Plan	Revision or al	out issues th	at should be stud	ied:
Lea	ve the	BEAR	Creek		prestew	
Kee	ptreeh	ugers C	out.			
_						
Comments	may be submitted	via mail email	fay or the project	t wobsite with a	tention to: Dana Cobu	on Chief
					O. Box 867, Little Roc	
			ail: CESWL-BSM			,,
		Website	e: http://go.usa.	gov/5hGF		
Written o	comments must be	postmarked, e-r	mailed, faxed, or	otherwise subm	itted by September 30), 2014.
Age	18 – 29	30 - 40	41 - 50	51 - 64	65 and older	
(optional)						



Please use this form to respond to the following three questions that will be asked in this workshop. You may also use this form to provide additional comments about how you would like to see the Bull Shoals Lake Master Plan revised or on the issues that should be studied before a decision is made on Master Plan revisions.

Your Na Pri	vacy A	ct of 1	1974,	5 U.S.	C. § 552a
E-mail:					
	is now - PR				ally like it
I like	how it is c	lean and nu Roads me	Hoxal, Dly	hough it wo	east important to you? WHK A WORLD GO DOUR VEKITHES.
Swim and s Additional con	and feel king close mments on the	Safe curts to US Master Plan I	Revision or al	bout issues the	and the ence and ks. HARD to US ARWING forst at should be studied: So we can swan
.504	ely and be	e on our	Olocks C	efely.	
	Branch, Planning	and Environmen 1) 324-5605, Em	ital, USACE, Littl	e Rock District, P asterPlan@usace	ttention to: Dana Coburn, Chief, O. Box 867, Little Rock, AR 72203.
Written co	omments must be				litted by September 30, 2014.
Age (optional)	18-29	30 – 40	41-50	51-64	65 and older



Please use this form to respond to the following three questions that will be asked in this workshop. You may also use this form to provide additional comments about how you would like to see the Bull Shoals Lake Master Plan revised or on the issues that should be studied before a decision is made on Master Plan revisions.

Your Nar Pr Address:	vacy A	ct of	1974,	5 U.S.	C. § 552a	а
E-mail:						
	u like to see Bu				TASKY	
					east important to you	
Nes	es es	nter ?	2 rec	estro	3	
NOW	re					
What changes,	if any, would	you like to se	e at the lake	?		
Cro	cocita	SE NO	Doce -	e 701	22 (A) Cs	Lies
Additional com	ments on the	Master Plan F	Revision or al	out issues th	at should be studied:	
Doe	to la	ge bu	DATS C	ent the	noter	
Creat	dura bi	a Lund	tes, h	NIC. NO	water 30	2242
Comments n	nay be submitted i Branch, Planning a	via mail, email, f and Environmen	ax or the project tal, USACE, Little	t website with at	ention to: Dana Coburn, O. Box 867, Little Rock, Af	Chief,
			e: http://go.usa.			
Written co	mments must be	postmarked, e-n	nailed, faxed, or	otherwise submi	tted by September 30, 20	14.
Age (optional)	18 – 29	30 - 40	41 - 50	51-64	65 and older	



Please use this form to respond to the following three questions that will be asked in this workshop. You may also use this form to provide additional comments about how you would like to see the Bull Shoals Lake Master Plan revised or on the issues that should be studied before a decision is made on Master Plan revisions.

Your Na Pr	vacy A	ct of '	1974,	5 U.S.	C. § 552a	
E-mail:						
How would yo	ou like to see B	ull Shoals Lak	ce in 20 years	? A E	VU.RON MENTA	٤٧
KEEP 1	DEE A	I AMIT	URAL A	STI	east important to you?	
					ing SPIRTS	
What changes		you like to se	ee at the lake	? Add	MORE PISH	Z
Additional cor	nments on the	Master Plan I	Revision or at	oout issues th	at should be studied:	
	Branch, Planning	and Environmen		Rock District, P	tention to: Dana Coburn, Chie O. Box 867, Little Rock, AR 72 Larmy.mil	
Written c	omments must be		e: http://go.usa. mailed, faxed, or		itted by September 30, 2014.	
Age (optional)	18 – 29	30 – 40	41-50	51 - 64	65 and older	



Please use this form to respond to the following three questions that will be asked in this workshop. You may also use this form to provide additional comments about how you would like to see the Bull Shoals Lake Master Plan revised or on the issues that should be studied before a decision is made on Master Plan revisions.

Privacy Act of 1971 5119 C 8 552a

Address:	vacy A		131 4 , ,	<i>J</i> U.U.	C. 3 332a
E-mail: .					- 1
How would you entire I want	Bulls She	Il Shoals Lake	in 20 years?	presery	ld like to see the red as it is now. That T'ur been
able to	enjoy-			3)	
1 +	ed for co		las Vant	() On 10	east important to you? I I like the terry a bridge built st manage what
What changes,	, if any, would y	you like to se and ma	e at the lake?	what u	ore new parks or have now.
wish th	c Corp of	+ Engineer	abs do	d stop	st should be studied: I Scaring property ICKS I has caused net want a he land reclassified
to wif	flark bu	nace men	t.	have 4	he land reclassified
Comments r	may be submitted of Branch, Planning a	via mail, email, f and Environmen	ax or the project tal, USACE, Little	website with at Rock District, P. sterPlan@usace	tention to: Dana Coburn, Chief, O. Box 867, Little Rock, AR 72203. .army.mil
			: http://go.usa.g		
Written co	omments must be	postmarked, e-n	nailed, faxed, or	otherwise subm	itted by September 30, 2014.
Age	18-29	30 – 40	41-50	51-64	65 and older
(optional)					\circ



Please use this form to respond to the following three questions that will be asked in this workshop. You may also use this form to provide additional comments about how you would like to see the Bull Shoals Lake Master Plan revised or on the issues that should be studied before a decision is made on Master Plan revisions.

Your Nat	ivacy A	ct of	1974,	5 U.S	.C. §	552a
Address:						
E-mail:						
UNSPOIL	u like to see Bu	INC	2ccess +	o docks	sng br	er gaerty. the Ozarks.
Movita 12Ke	or pollution	in from	BRANSO	n swa q	15.0525	svess into
	ull Shoals Lake	Water				fety, (ishing
floating		5 , Boz-			Camber	
for flots	It. Pile b	ours go	ne ov	moniture e gating	IN ONE	Part. Noise
Additional con	nments on the	the state of the s		O Dene	nat should be	studied:
Buildin	os vodes	to ve	mate pi	saft of	15K6 3	out they not
1 1 .	e to See	Lunker	Ichielien	norva tu	us Chec	Ked for clean
	mplisuce	15 NEZV	12 Ke.	OPEVE		1
Comments r	may be submitted Branch, Planning	via mail, email, f and Environmen	ax or the project	Rock District, F	O. Box 867, Lit	na Coburn, Chief, ttle Rock, AR 72203.
		Website	e: http://go.usa.g	gov/5hGF		
Written co	omments must be	postmarked, e-r	nailed, faxed, or	otherwise subn	nitted by Septe	mber 30, 2014.
Age (optional)	18 – 29	30 – 40	41 - 50	51 – 64	65 and old	der



Please use this form to respond to the following three questions that will be asked in this workshop. You may also use this form to provide additional comments about how you would like to see the Bull Shoals Lake Master Plan revised or on the issues that should be studied before a decision is made on Master Plan revisions.

Drives Act of 1071 FILE C C FFO

Control of the contro	ivacy P	Ct of	19/4,	5 U.S	.C. § 5528	ار ا			
Address						9.0			
E-mail:									
	ou like to see B								
Hoperurry,	the lake will	remain the s	same. Possil	ly some gras	s to begin the food	chain.			
What about B	ull Shoals Lake	is most impo	ortant to you?	What is the	east important to you	1?			
In this ord	2. Water	1. The fisheries - both the lake and White River 2. Water supply							
	3. Peak d	emand electr							
What shange	a if any would	van lika ta ar		2					
					wning season when p				
		VE INIC a Sta	pre tevet do	ring bass sp	wning season when p	ossible			
Additional		Maria Di							
Additional Col	nments on the	master Plan	Revision or al	out issues th	at should be studied:				
Comments	may be submitted	via mail email t	fay or the projec	t wahaita with at	tention to: Dana Coburn, C	Chief			
					O. Box 867, Little Rock, AR				
			ail: CESWL-BSM						
		Website	e: http://go.usa.	gov/5hGF					
Written c	omments must be	postmarked, e-r	mailed, faxed, or	otherwise subm	itted by September 30, 20	14.			
Age	18 – 29	30 – 40	41-50	51 - 64	65 and older				
(optional)					(X)				



Please use this form to respond to the following three questions that will be asked in this workshop. You may also use this form to provide additional comments about how you would like to see the Bull Shoals Lake Master Plan revised or on the issues that should be studied before a decision is made on Master Plan revisions.

Your Ni Pri	vacy A	ct of 1	974, 8	5 U.S.	C. § 552a
E-mail:					
How would you	u like to see Bu	ıll Shoals Lak	e in 20 years	CKEAN	WATER
	uli Shoals Lake		rtant to you?	What is the I	east important to you?
	, if any, would	you like to se	e at the lake	Lower	normal pool back
	se of pool	changed		o some	at should be studied: permitted docks. Spring
	Branch, Planning	and Environmen L) 324-5605, Em a	tal, USACE, Little ail: CESWL-BSMa	Rock District, PasterPlan@usace	tention to: Dana Coburn, Chief, O. Box 867, Little Rock, AR 72203.
Written co	omments must be		e: http://go.usa.g mailed, faxed, or		itted by September 30, 2014.
Age (optional)	18 - 29	30 - 40	41-50	51 - 64	65 and older



Please use this form to respond to the following three questions that will be asked in this workshop. You may also use this form to provide additional comments about how you would like to see the Bull Shoals Lake Master Plan revised or on the issues that should be studied before a decision is made on Master Plan revisions.

Your Na	vacy A	ct of 1	1974,	5 U.S.	.C. § 552a	
Addres			·			
E-mail:						
How would yo	Ou like to see Bu					
What about B	ull Shoals Lake	is most impo	rtant to you?	What is the l	east important to you?	
What changes	s, if any, would しゅんぐ	you like to se Back	e at the lake?	4 NO W	PAKE BONY	
	ot close	- The		h ram	at should be studied:	_
	l Branch, Planning	and Environmen		Rock District, P.	tention to: Dana Coburn, Chief, O. Box 867, Little Rock, AR 72203 .army.mil	
		Website	e: http://go.usa.g	gov/5hGF		
Written c	omments must be	postmarked, e-n	nailed, faxed, or	otherwise subm	itted by September 30, 2014.	
Age	18 – 29	30 – 40	41 – 50	51 – 64	65 and older	
(optional)					\mathcal{P}	



Please use this form to respond to the following three questions that will be asked in this workshop. You may also use this form to provide additional comments about how you would like to see the Bull Shoals Lake Master Plan revised or on the issues that should be studied before a decision is made on Master Plan revisions.

Your Na Or Address	vacy A	ct of '	1974,	5 U.S.	C. § 552a
E-mail:					
How would you beautif	u like to see Bu	ill Shoals Lak	e in 20 years: Lake.	about	t the same a
What about Bu	Ill Shoals Lake Lolon' notural	t get	rtant to you?	opulate	east important to you?
What changes,	if any, would	you like to se	e at the lake?	Reclas	ified Red Welf
Additional com	ments on the	1. Jold 4	ec, are	a to	at should be studied:
	Branch, Planning	and Environmen		Rock District, P.	tention to: Dana Coburn, Chief, O. Box 867, Little Rock, AR 72203. .army.mil
			e: http://go.usa.g		
Written co	mments must be	postmarked, e-r	nailed, faxed, or	otherwise subm	itted by September 30, 2014.
Age (optional)	18 – 29	30 – 40	41 - 50	51-64	65 and older



Please use this form to respond to the following three questions that will be asked in this workshop. You may also use this form to provide additional comments about how you would like to see the Bull Shoals Lake Master Plan revised or on the issues that should be studied before a decision is made on Master Plan revisions.

Your Priv	acy Ad	ct of 1	974, 5	5 U.S.	C. § 552a
E-ma					
LAKEAND	SHORELIN	E MAINTA	INED IN	IT'S NAT	LD LIKE TO SEE THE KRAL STATE. ANY D WIDDLIFE IN THE
LAKEAN	O SUR ROUN	DINLSH	URE ACR	EAGE.	
BULL 5H	LAKES TH	IE HIDDE	N JEWEL IMPORTAG	AMONGS UT GOAL	east important to you? T THE OTHER IS TO MAINTAIN ITS ING FUTURE
DEVELOR	. 1577 1				
NO CHA SHOULD F	NGES AN	RECLASS	IFTHER D	FUTURE	LD LIKE TUSEF MENTS. THE PLAW HIGH DENSITY AREAS DWOLF PARK!
Additional con	nments on the	Master Plan I ARK (Fu	Revision or al	oout issues th	at should be studied: £ RECLASSIFIED IS NOT NEEDED, AS
THE CORI	CCESS A	SED AN	EVELOPE	UDONED 1ENT OF"	RED WOLF" WOULD
Comments r	may be submitted Branch, Planning	via mail, email, f and Environmen	ax or the projectal, USACE, Little	t website with at	ttention to: Dana Coburn, Chief, O. Box 867, Little Rock, AR 72203.
	, (000		e: http://go.usa.		
Written co	omments must be		The second second	and the state of t	itted by September 30, 2014.
Age (optional)	18-29	30-40	41-50	51 – 64	65 and older



Please use this form to respond to the following three questions that will be asked in this workshop. You may also use this form to provide additional comments about how you would like to see the Bull Shoals Lake Master Plan revised or on the issues that should be studied before a decision is made on Master Plan revisions.

Your Na Pri	vacy A	ct of 1	1974,	5 U.S	.C. § 552a
Address			·		
E-mail:	,				
Limit &	the size	wok as	e a hor	t ma	cause Thus you'd y cause if it would you would
	The state of the s	The second secon			east important to you?
	// /				the fishing
and in	e min	my all	www.c	en me	esp. property.
					we the flood wegetation
					is to invade.
				V	care given to
					e of Eneck arms
		4 1 4		A company of the second second	be more
wildly	e and	durk	friend	y.	
				4 4	at should be studied:
- 1	A	-//		- //	private clubs o
	role to	1/: +	oris	nprove	natural
under	Corp ge	adelline	10 Z	0	
	Branch, Planning	and Environmen	tal, USACE, Little		tention to: Dana Coburn, Chief, O. Box 867, Little Rock, AR 72203. .army.mil
		Website	e: http://go.usa.	gov/5hGF	
Written co	omments must be	postmarked, e-n	nailed, faxed, or	otherwise subm	itted by September 30, 2014.
Age	18-29	30 – 40	41-50	51 - 64	65 and older
(optional)					\otimes



Please use this form to respond to the following three questions that will be asked in this workshop. You may also use this form to provide additional comments about how you would like to see the Bull Shoals Lake Master Plan revised or on the issues that should be studied before a decision is made on Master Plan revisions.

Privacy Act of 1974, 5 U.S.C. § 552a

Addr					
					6°
E-ma					
L-IIII					
How would you	like to see Bul	Shoals Lake	in 20 years?	Much	THE SAME
AS 11 1		I wou	uld LIK	£ 70	SEE THE CORPS
PELAX IT	5 Rules	S DN CC	177115	BRUSH	FOLK WHO OWN
LAKESIE	E HOME	S DR CA	BUS =	HOUID	POE WANTED BURN
TO SEE	THE LAKE	E. I AL	SOWISH	THE CO	HATE DAYES, SINCE
THE BAN	KS WILL	PE 716	USH SAU	GREEN	EXMRS ARE A PROB
What about Bu	II Shoals Lake is	s most impor	tant to you? \	What is the le	ast important to you?
MUST-		12 -1 -1 -	OF MY	E E 10 45	TIE- (SAAW).
CONTINU	ED 6030	TUE	er ry	100010	ng Class
FISHING	1 Hun	orver			
VEAZO -	CANT TH	TWE OF	ANTTH	125-	
000					
	, if any, would y	ou like to see	at the lake?		
What changes	CONFRAT	IDA) BY	THE	DRPS &	HEFZ TO CREATE
FISH S	TRUCTU	RE. B	URNINE	OF TH	E BRUSH & BRITAS
THAT	INHIBIT ?	THE AB	161740	FPRIVE	THE DUCKOWNERS
Additional con	ments on the M	Master Plan R	evision or ab	out issues tha	at should be studied:
Additional Con	miches on the .				124.3
THA	WE YOU	FOR.	WELCON	WHE DO	WR INTUS
	-11			-110	= 77 HAS BEZZ
ant	> IHANT	- You t	DR-110	12/15	E . TO MARCON
AN	MADERIA	WT OFFICE	/ / /	woheite with at	tention to: Dana Coburn, Chief,
Comments	may be submitted \	via mail, email, fi	tal. USACE, Little	Rock District, P.	tention to: Dana Coburn, Chief, O. Box 867, Little Rock, AR 72203.
Environmenta	Fax: (501) 324-5605, Ema	ail: CESWL-BSMa	sterPlan@usace	army.mil
		Website	: http://go.usa.g	gov/5hGF	
Written c	omments must be	postmarked, e-n	nailed, faxed, or	otherwise subm	itted by September 30, 2014.
Wildelie		er menten, groeen it deer et de een de o			
Age	18 - 29	30 - 40	41 - 50	51 - 64	65 and older
(optional)					



Please use this form to respond to the following three questions that will be asked in this workshop. You may also use this form to provide additional comments about how you would like to see the Bull Shoals Lake Master Plan revised or on the issues that should be studied before a decision is made on Master Plan revisions.

Priv	ACV A	ct of 1	974	5US	C 8 552	Pa
	acy in		O ,		0.3002	-
Addres						
E-mail						
How would you	like to see Bu	II Shoals Lake	in 20 years	Wast Start	Contral.	20
Part le	lung neg	t to low	le ·	The state of the s	The state of the s	
What about Bu	II Shoals Lake i	is most impor	tant to you?	What is the le	east important to yo	ou?
Louist	importar	it is 1	row li	www & s	ule for t	Soat
- Dack	dwner	ma	It of the	ne Con	y ly with	your
Jules	must	impa	laket 1	s Allen	11 Dayed	hust
- Supin	y up on	any	Conses	es prices	- Copular	K ISAN
- the gr	saving a	Surph	mig			
Privacy Act of 1974, 5 U.S.C. § 552a	1001 7					
	if any, would y	you like to se	e at the lake Dout		illy of the	Brank
here						0
in les la	ved here at Quins Lepe fi e d glas	Alto Ri one Cife one Cife	ne it	ed to the to	ise to Promite We	a so
Comments n	nay be submitted y	via mail, email, f	ax or the projec	website with at	tention to: Dana Coburr	, Chief,
Environmental	Branch Planning a	ind Environment) 324-5605, Em a	il: CESWL BSM	sterPlan@usace	O. BOX 867, LITTLE ROCK,	AR 72203.
		Website	: http://go.usa.	gov/5hGF		
Written co	omments must be	postmarked, e-n	nailed, faxed, or	otherwise subm	itted by September 30,	2014.
Age	18 – 29	30 - 40	41 - 50	51 - 64	65 and older	
The second secon						
	hour line	Pri Pri	vacy Act of 1	974, 5 U.S.C	§ 552a wa	ut to
8	Hay here		17-171			



Please use this form to respond to the following three questions that will be asked in this workshop. You may also use this form to provide additional comments about how you would like to see the Bull Shoals Lake Master Plan revised or on the issues that should be studied before a decision is made on Master Plan revisions.

reel free to take a	n extra form and sent	\ \chi t back by Septe	mber 30, 2014, to	USACE at the addi	.S.C. § 552a
Your Na	ivacy i	ACL OI	1914	+, 5 U	.5.6. 8 5526
Address					
E-mail:		//			
How would yo	ou like to see Bu	III Shoals Lak	te in 20 years	Waula	like the water
Copy of	na cuin	to an air	moun	overene	is secure which
Menu	Duo	Lenes	vinh	onthe	water.
			7		**************************************
What about B	ull Shoals Lake	is most impo	A .	, ,	east important to you?
Fin	edlac lu	02/12	terigus	Court -	Deffelly France
Orayk	Sunte	no where	tock	ar De	h if the name
	9	· · ·		0	1 0 1
Delate C	MERTINE	/ner	uas -6	wante	he go from one fu
genpe ti	o an escare	Cr give	nig af	Julius !	1 to the allow I have
What changes	s, if any, would	you like to se	e at the take	un Hatho	A DA BALLANDER
is sue I	normits &	Pas them	to lise	boll Car	tar XVV mellor
The part	A to their	& dasp		10	7 - 7
Additional con	mments on the	0 6	Revision or al	pout issues the	at should be studied:
				-0	0
	l Branch, Planning a	and Environmen	tal, USACE, Little		tention to: Dana Coburn, Chief, O. Box 867, Little Rock, AR 72203.
			e: http://go.usa.		
Written c	comments must be				itted by September 30, 2014.
Age	18 – 29	30 – 40	41-50	51 – 64	65 and older
(optional)					



Please use this form to respond to the following three questions that will be asked in this workshop. You may also use this form to provide additional comments about how you would like to see the Bull Shoals Lake Master Plan revised or on the issues that should be studied before a decision is made on Master Plan revisions.

ct of 1974 5 l

Addres
E-mail:
How would you like to see Bull Shoals Lake in 20 years? Keep it the same as it is now. We are lucky to have one of the finest lakes in the state. Presently we have many roads and parks to the lake. Keep our area free of none needed parks or new roads into the lake:
What about Bull Shoals Lake is most important to you? What is the least important to you? Keeping the ake and areas around the lake pristing and natural. I moved to this area because the lake is well managed and so private. Least important would be more parks on the lake. Over the post couple of years humerous, roads to the lake and parks have been closed why develope new porks when welcan't manage what we have what changes, if any, would you like to see at the lake? As a land owner. I would like to keep the sit is. Bull Shools Lake is a jewe as it is. I don't feel we need a for Real Wolf park. There is no need for this park. We can't keep open additional comments on the Master Plan Revision or about issues that should be studied: Mosf of the property that the proposed Red Wolf Park area would develop is a cliff at the water edge. Most of the land isn't switche for a Park. A park road through our area is not acceptable or needed.
Comments may be submitted via mail, email, fax or the project website with attention to: Dana Coburn, Chief, Environmental Branch, Planning and Environmental, USACE, Little Rock District, P.O. Box 867, Little Rock, AR 72203.

Age (optional) 18-29

30-40

41-50

Website: http://go.usa.gov/5hGF
Written comments must be postmarked, e-mailed, faxed, or otherwise submitted by September 30, 2014.

51-64

65 and older



Please use this form to respond to the following three questions that will be asked in this workshop. You may also use this form to provide additional comments about how you would like to see the Bull Shoals Lake Master Plan revised or on the issues that should be studied before a decision is made on Master Plan revisions.

Feel free to take ar	VACV A	ot of	107/	SACE at the addr	S.C. § 552a
Your Na	vacy r		1314,	5 0.0	5.C. 3 332a
Address					
E-mail:					
- ,,,,,,,,,,,,,,,,,,,,,,,,,,,,,,,,,,,,,					
How would vo	u like to see Bu	ıll Shoals Lak	e in 20 years	1)-1	ove it The way
	5 NOW-				
00			noved	LORE - 1	7 QUEST WONDERFUL
PLACE	to Li	ve-We	live 1	Privacy	Act of 1974, 5 U.S.C. § 552a
De	4582 70	De AT	The PN	doF TK	e WORLD - NOW IT
15 Ti	00 Pape	lated			
What about B	ull Shoals Lake	is most impo	rtant to you?	What is the I	east important to you?
			THE PERSON NAMED IN COLUMN TWO IS NOT THE OWNER.		e codgested +
DUER 4	Ised. D		lunge 7		~ ~ ~ ~ ~ ~ ~ ~ ~ ~ ~ ~ ~ ~ ~ ~ ~ ~ ~ ~
- De	do NOT	WAUT.	To See	Comm	excial establishmen
SPRING	- ap A	LL ARO	und 45		
PRO		more	WETER		- We have TEO MADY
Additional cor	nments on the	Master Plan F	Revision or ab	out issues th	at should be studied:
/_	DouLd.				
KAIS.	ed Abou	T 20	Feet 1	RE RAISE	o in Level would
PROUI	Le INCRE	essed p	OWPR O	SEDERATI	ON + MAKE OUR
dock top t	CASIER	to A	We Lu	+ PROUS	Le MORE Vegetation
Comments	may be submitted		,	,	tention to: Dana Coburn, Chief,
	HENGTHENE (MANGACINE) (AND AND AND AND AND AND AND AND AND AND		10 15 12 12 - 이 교실대에 가는 사람이 되는 것이 되는 것이		O. Box 867, Little Rock, AR 72203.
	Fax: (501	1) 324-5605, Em	ail: CESWL-BSMa	sterPlan@usace	e.army.mil
		Website	e: http://go.usa.g	gov/5hGF	
Written co	omments must be	postmarked, e-r	mailed, faxed, or	otherwise subm	itted by September 30, 2014.
Age	18 – 29	30 – 40	41-50	51 – 64	65 and older
(optional)					



Please use this form to respond to the following three questions that will be asked in this workshop. You may also use this form to provide additional comments about how you would like to see the Bull Shoals Lake Master Plan revised or on the issues that should be studied before a decision is made on Master Plan revisions.

Privacy Act of 1974, 5 U.S.C. § 552a
Addres
E-mail:
How would you like to see Bull Shoals Lake in 20 years? Recretional
What about Bull Shoals Lake is most important to you? What is the least important to you?
Fishing, Bigting, Docks
What changes, if any, would you like to see at the lake? More docks
Better access to docks.
Additional comments on the Master Plan Revision or about issues that should be studied:
Should be able to vide 9+0's to DOCKS
Comments may be submitted via mail, email, fax or the project website with attention to: Dana Coburn, Chief, Environmental Branch, Planning and Environmental, USACE, Little Rock District, P.O. Box 867, Little Rock, AR 72203. Fax: (501) 324-5605, Email: CESWL-BSMasterPlan@usace.army.mil
Website: http://go.usa.gov/5hGF
Written comments must be postmarked, e-mailed, faxed, or otherwise submitted by September 30, 2014.

41 - 50

Age

(optional)

18 - 29

51 - 64

65 and older



Please use this form to respond to the following three questions that will be asked in this workshop. You may also use this form to provide additional comments about how you would like to see the Bull Shoals Lake Master Plan revised or on the issues that should be studied before a decision is made on Master Plan revisions.

Drivoov Act of 1071 FILE C & FEOR

Addres	vacy A	CLOI	1974,	ა U.S	.C. 8 352a	
Addres						
E-mail						
				1. of the same of		
	ou like to see B			· hitin	E DAHLE	_
DN.					Chance from	
prese						_
		Control of the Contro	The state of the s		least important to you?	
14.00.0	develo	Nhoud.	-1 048	· (apor	CANT	_
Mone	0.50.510	V Merc.	CENS	(cape,	3.75.3	_
- renel		AX of	659	NOTE	flow level) LAX of = RESTRICT COCK LAMAGIS	_
	tin chan	1		oves.		
Additional con				oout issues th	at should be studied:	
					STSIGNS	_
	zoning or				our deck + shu	ve
NATERU - LAA	LTS NO		leave AS		evel.	= -
	Branch, Planning	via mail, email, f and Environmen	ax or the projectal, USACE, Little	t website with at	tention to: Dana Coburn, Chief, O. Box 867, Little Rock, AR 72203	
			e: http://go.usa.			
Written co	omments must be				itted by September 30, 2014.	
Age	18 – 29	30 – 40	41-50	51 – 64	65 and older	
(optional)						



Please use this form to respond to the following three questions that will be asked in this workshop. You may also use this form to provide additional comments about how you would like to see the Bull Shoals Lake Master Plan revised or on the issues that should be studied before a decision is made on Master Plan revisions.

Your Na Pr	vacy A	ct of	1974,	5 U.S	.C. §	552a
E-mail:						
How would yo	u like to see Bu	ll Shoals Lak	ce in 20 years OUT THE	? AS C 2064A	LEAN A MUSSICE	S IT LS
What about B	ull Shoals Lake とAN 人AK	is most impo	ortant to you?	What is the I	east importa	nt to you?
TO GE	, if any, would y		ee at the lake RAMP ROAd h	RAISEd	By u	voodard OF OUR
	nments on the I	XCEPT			ake 5	
Environmental	may be submitted v Branch, Planning a Fax: (501	nd Environmen) 324-5605, Em Website	ital, USACE, Little ail: CESWL-BSMa e: http://go.usa.	e Rock District, P asterPlan@usace gov/5hGF	.O. Box 867, Litt e.army.mil	le Rock, AR 72203.
Age (optional)	18 – 29	30 - 40	41 – 50	51-64	65 and olde	



Please use this form to respond to the following three questions that will be asked in this workshop. You may also use this form to provide additional comments about how you would like to see the Bull Shoals Lake Master Plan revised or on the issues that should be studied before a decision is made on Master Plan revisions.

Your	vacv A	Act of	f 197	4 5 l	J.S.C. § 552
Addre	vacy i			., .	310101 3 002
7.00					
E-mai					
L mai					
How would yo	ou like to see Bu	III Shoals Lak	e in 20 years	? CleAR	WATER, NO BuildING
					of The OZARKS or
TABLE RO	ck.				
					intain. Corp News
	N OZARK IS	Le inster	OF DAKL	AND MARIN	VA. NOT KEPT UP TO
PAR.					Don't 4
What about B	ull Shoals Lake	is most impo	rtant to you?	(What is the I	east important to you? Night Lin
	Fishing, Si				
					5 mile on steep
					CESS AREA SO NO ONE
					to walk down & up.
					water due to Septic TANKS
The state of the s			the state of the s	The second secon	Ke to see Ozark Ish
BACK 10	Full Fund	100 à mo	IN/AINED	The Way	it use to Be.
		ni. ni. r			and all and the animals at
					at should be studied:
ATV DUT	1. To was	DEALT BU	1016 TO A	avera 6	eir dock By Vehicle,
					nunity. Allow only 2
					Toget To Dock IT 15
Very BARN	for older ve	cople to co	RRY Things	s un é dans	in to their dock
Comments	may be submitted	via mail, email, f	ax or the project	website with at	tention to: Dana Coburn, Chief,
Environmenta	al Branch, Planning	and Environmen	tal, USACE, Little	Rock District, P	O. Box 867, Little Rock, AR 72203.
	Fax: (501) 324-5605, Em	ail: CESWL-BSMa	isterPlan@usace	e.army.mll
		Website	e: http://go.usa.g	gov/5hGF	
Written	comments must be	postmarked, e-n	nailed, faxed, or	otherwise subm	itted by September 30, 2014.
Age	18-29	30 – 40	41-50	51 – 64	65 and older
(optional)					



Please use this form to respond to the following three questions that will be asked in this workshop. You may also use this form to provide additional comments about how you would like to see the Bull Shoals Lake Master Plan revised or on the issues that should be studied before a decision is made on Master Plan revisions.

Feel free to take an extra form and send it back by September 30, 2014, to USACE at the addresses below vacy Act of 1974, 5 U.S.C. § 552a Address E-mail: How would you like to see Bull Shoals Lake in 20 years? What about Bull Shoals Lake is most important to you? What is the least important to you? What changes, if any, would you like to see at the lake? Additional comments on the Master Plan Revision or about issues that should be studied: usedule 3 in missions - Now it seems lost into WhiteRover & seve the town Comments may be submitted via mail, email, fax or the project website with attention to: Dana Coburn, Chief, Environmental Branch, Planning and Environmental, USACE, Little Rock District, P.O. Box 867, Little Rock, AR 72203. Fax: (501) 324-5605, Email: CESWL-BSMasterPlan@usace.army.mil Website: http://go.usa.gov/5hGF Written comments must be postmarked, e-mailed, faxed, or otherwise submitted by September 30, 2014. Age 65 and older (optional)



Please use this form to respond to the following three questions that will be asked in this workshop. You may also use this form to provide additional comments about how you would like to see the Bull Shoals Lake Master Plan revised or on the issues that should be studied before a decision is made on Master Plan revisions.

Feel free to take an extra form and send it back by September 30, 2014, to USACE at the addresses below.

Privacy Act of 1974, 5 U.S.C. § 552a
E-m
How would you like to see Bull Shoals Lake in 20 years? MUCH THE SAME AS IT IS NOW. THE LAKE IS UNIQUE AS IT LACKS THE COMMERCIALIZATION FOUND AT
LAKE OF THE OZAKKS, FOR EXAMPLE, I WOULD LIKE MORE EMPHASIS ON
THE FISHERY, AS THIS IS THE MAIN DRAW FOR VISITORS AND RESIDENTS
ALIKE. MORE EMPHASIS ON CRAPPIE 4 WALLEYE STOCKING AND INCREASED
HABITAT STRUCTURE.
What about Bull Shoals Lake is most important to you? What is the least important to you?
OPPORTUNITIES, BEBRA MUSSEL THREAT
LEAST IMPORTANT - COMMERCIAL IZATION What changes, if any, would you like to see at the lake? MORE FISH HABITAT, SIZE
AND NUMBER LIMITS THAT REFLECT THE CONDITION OF THE LAKE (15.
HIGH OR LOW WATER YEARS.) MORE FISH STOCKING.
Additional comments on the Master Plan Revision or about issues that should be studied:
GAME FISH,
MAKE IT BASIER FOR MATOR FISH TOURNAMENTS AND EVENTS LIKE BROSTON TO COME HERE TO BENEFIT AREA BUSINESSES.
Comments may be submitted via mail, email, fax or the project website with attention to: Dana Coburn, Chief, Environmental Branch, Planning and Environmental, USACE, Little Rock District, P.O. Box 867, Little Rock, AR 72203. Fax: (501) 324-5605, Email: CESWL-BSMasterPlan@usace.army.mil
Maheite: http://go.usa.gov/5hGE

Age (optional) 18-29

30 - 40

41-50

Written comments must be postmarked, e-mailed, faxed, or otherwise submitted by September 30, 2014.

51 – 64

65 and older



Please use this form to respond to the following three questions that will be asked in this workshop. You may also use this form to provide additional comments about how you would like to see the Bull Shoals Lake Master Plan revised or on the issues that should be studied before a decision is made on Master Plan revisions.

Your Na Pri	vacy A	ct of	1974,	5 U.S	.C. § 552a
E-mail:					
SEE CLEAR BEGO	IT STA	VER C	ECALL ROWDE COMM	Y THE D, SCI ERCEAL	SAME. IT'S ENIC. FF IT IZED YOU
CLARI	TY OF	THEW	ATER	MAKE	least important to you?
COMME		IZED	OR T	OO MAN	VY MES ON
HAU BEI	E TO	CHAN	GE TH	ITIS 1	DOES ET ALREADY Q SHERMENA
Additional con				bout issues th	at should be studied:
	Branch, Planning	and Environmen 1) 324-5605, Em	tal, USACE, Little	e Rock District, P. asterPlan@usace	tention to: Dana Coburn, Chief, O. Box 867, Little Rock, AR 72203.
Written co	omments must be				itted by September 30, 2014.
Age (optional)	18 - 29	30 – 40	41-50	51 – 64	65 and older



Please use this form to respond to the following three questions that will be asked in this workshop. You may also use this form to provide additional comments about how you would like to see the Bull Shoals Lake Master Plan revised or on the issues that should

Your Na
Addres:
E-mail:
How would you like to see Bull Shoals Lake in 20 years? Than again
been a lawinance.
A de Colore do sur la Mand DR
from the care for our boat lane
What about Bull Shoals Lake is most important to you? What is the least important to you?
What about Bull Shoals Lake is most important to your what is the least important to
hus been lost.
Tuter spend money to try Cause
way of then see the with
for busically is a walking
total millione
What changes, if any, would you like to see at the lake?
his chusel har I special occurred
The mily the test Domp with Acident
Additional comments on the Master Plan Revision or about issues that should be studied:
Additional comments on the last in 1999. The Could sureman
Orunch our boat on tur sond - Elle line to go
Det to the Many with company - four - letytille
Wood by where we went to
Comments may be submitted via mail, email, fax or the project website with attention to: Dana Coburn, Chief,
Environmental Branch, Planning and Environmental, USACE, Little Rock District, P.O. Box 867, Little Rock, AR 7220 Fax: (501) 324-5605, Email: CESWL-BSMasterPlan@usace.army.mil
Website: http://go.usa.gov/5hGF
Written comments must be postmarked, e-mailed, faxed, or otherwise submitted by September 30, 2014.
Age 18-29 30-40 41-50 51-64 65 and older
Age (optional) 30-40 41-30 51 67
Loda a Swelling place - now As



Please use this form to respond to the following three questions that will be asked in this workshop. You may also use this form to provide additional comments about how you would like to see the Bull Shoals Lake Master Plan revised or on the issues that should be studied before a decision is made on Master Plan revisions.

Your Nat Pr	ivacy A	ct of	1974,	5 U.S	.C. § 552a
E-mail:					
How would ye	ou like to see Bu	ull Shoals Lai	ke in 20 years	?	
	Hopeful	LY THE	SAME	AS IT IS	NOW IN 2014
What about B	ull Shoals Lake	is most impo	ortant to you?	What is the	least important to you?
Most	Look	15 TH	& BEAUTY	OF THE	hake + THE NATIONAL
Sof.	s, if any, would	You like to se	e at the lake	PRODENCE	THE LAKE HAGTO TO BITHE LAKE
Additional cor	mments on the l	Master Plan I	Revision or al	oout issues th	at should be studied:
Environmenta	l Branch, Planning a Fax: (501	nd Environmen) 324-5605, Ema Website	tal, USACE, Little ail: CESWL-BSMa e: http://go.usa.	Rock District, P. sterPlan@usace gov/5hGF	tention to: Dana Coburn, Chief, O. Box 867, Little Rock, AR 72203. c.army.mil
Age (optional)	18-29	30 - 40	41 – 50	51 - 64	65 and older



Please use this form to respond to the following three questions that will be asked in this workshop. You may also use this form to provide additional comments about how you would like to see the Bull Shoals Lake Master Plan revised or on the issues that should be studied before a decision is made on Master Plan revisions.

Your Na Address	vacy A	ct of '	1974,	5 U.S	.C. § 552a	A
E-mail:						
How would yo	ou like to see Bu			?		
most in	ull Shoals Lake nportant i	how all	can and	What is the I	east important to you?	L
What changes	, if any, would	you like to se	ee at the lake	· Vone		
Char	ass to &	una mon	e people	to the	at should be studied:_ lake Could Can	sl
	Branch, Planning	and Environmen .) 324-5605, Em a	tal, USACE, Little	e Rock District, P esterPlan@usace	tention to: Dana Coburn, Chi O. Box 867, Little Rock, AR 72 .army.mil	
Written co	omments must be				itted by September 30, 2014.	
Age (optional)	18 - 29	30 – 40	41-50	51-64	65 and older	



Please use this form to respond to the following three questions that will be asked in this workshop. You may also use this form to provide additional comments about how you would like to see the Bull Shoals Lake Master Plan revised or on the issues that should be studied before a decision is made on Master Plan revisions.

Your Na Pri	vacy A	ct of '	1974,	5 U.S.	.C. § 552a
E-mail:					
bouts	u like to see Bu	AVAILA	ble. t	At lea	20 % mare st two w water with
	ull Shoals Lake	The second secon			east important to you?
London Lises	water stop for	level vading.	Sell SI	wee , ((15 th 20%) My me long of Engineral Liwhen huhe protest GASTONS.
	evel "11	'urnel"	7 Engin	should	Le Marsel undles vising flooding Bull
	Branch, Planning	nd Environmen) 324-5605, Em a	tal, USACE, Little ail: <u>CESWL-BSM</u> a	Rock District, P. sterPlan@usace	tention to: Dana Coburn, Chief, O. Box 867, Little Rock, AR 72203.
Materia			: http://go.usa.g		litted by Santomber 20, 2014
Written co	omments must be	oostmarked, e-n	nailed, raxed, or	otnerwise subm	itted by September 30, 2014.
Age (optional)	18-29	30 – 40	41 - 50	51-64	65 and older



Please use this form to respond to the following three questions that will be asked in this workshop. You may also use this form to provide additional comments about how you would like to see the Bull Shoals Lake Master Plan revised or on the issues that should be studied before a decision is made on Master Plan revisions.

Your N Priv	vacv Ad	ct of 1	974	5 U.S.	C. § 552a
Addres	acy in		O , .		J. 3 3024
200					
E-mail					
					1.1 A
How would you	like to see Bul	I Shoals Lake	in 20 years?	, Preser	we the Naturo
environ	cent as	Nature	intended		
What about Bu	III Shoals Lake i	s most impor	tant to you?	What is the le	ast important to you?
It is a	great Lake	e tor r	Na - H.	Lake it	a wildlife room
and It y	ou have f	Lies Sur	(helping	one another	er. Young people
- Talla	luca set	to he PXE	pacent to	another.	form of onionment
Athan the	a day toda	an. Bull	Shorts La	cho ditter	is from other take
in the ar	ea Becar	we it is	Not 50	commer	cialized - its Guent
What changes	if any would y	ou like to se	e at the lake?	onseible	improvements to
Same of	Fthe ex3	ting lau	nch pad	5 STACE	the Lake level
was the	reasod; s	ome ar	e under	water	the Lake level
Additional con	nments on the I	Master Plan R	evision or ab	out issues tha	t should be studied:
Lik	poluted	and clea	n		
-					
Comments r	may be submitted i	via mail, email, f	ax or the project	website with att	ention to: Dana Coburn, Chief,
Environmental	Branch, Planning a	ind Environment	il: CESWL-BSMa	sterPlan@usace.	O. Box 867, Little Rock, AR 72203. army.mil
	101. (552		: http://go.usa.g		
Written co	omments must be				tted by September 30, 2014.
		20 10	41 50	E1 <i>CA</i>	65 and older
Age	18 – 29	30 – 40	41-50	51-64	O and older
(optional)					



Please use this form to respond to the following three questions that will be asked in this workshop. You may also use this form to provide additional comments about how you would like to see the Bull Shoals Lake Master Plan revised or on the issues that should be studied before a decision is made on Master Plan revisions.

Your Priv	acy Ac	t of 1	974, 5	5 U.S.	C. § 552	a
Addre						
E-mai						
		0		2 0 100	e lave det ma	_
How would you	like to see Bul	I Shoals Lake	in 20 years?	DULL SHOW	S LAKE NEEDS MOR	t i
DEVELOPMENT	C RUSINESES.	PER LARGE	BE USED, R	MOVE WE	TO CREATE JOBS	AF THE
STIMULATE T	HE ECONOMY,	PERHAPS I	CALLEDENTY	DONNER US	OF BEING ONE)
PODKEST SI	HES IN THE	COUNTRY (BUT PENDI	E & TORS	SO IN WIKIPEDIA)	7
CONSERVATION	I EFFORIS HEE	LUVELY,	Dui reoru	00000 1	VEED TO BE FIRS	
Mhat about Ru	II Shoale Lake i	s most impor	tant to you?	What is the le	east important to yo	u?
What about bu	PATOLITICAL NE	THE LOVE A	S A TOURIS	TAROW) I	F DONE PESPONSI	RIQ.
DEVELOPMENT	T DU THE IAN	F CALLD	BE A HUGE	BOOM TO T	HE LOCAL ECONON	ny.
WHICH WILL	GENERATE	THE MUCH	NEFDED	TAX DOLLAR	S TO PROPERL	4
MAINITAIN 7	HE LAKES (A	UD THE PARK	(S. ETC.) II	V ADDITION	TO JOBS, ETC.	
LEAST THI	S MAY SOUND	A BIT HAR	ISH , BUT I	FRANKLY, I	F WE WERE TO TH	KK ABOL
RESTRICTING A	MESS/USE OF	AN AREA &	BECAUSE OF	CONCERNS	OVER AN EDANG	ERED
SPIDER OR RE	EPTILE, I WO	ULD HAVE	TO ANSWER	THAT THIS W	DOULD BE LEASTIN	1 PORTAL
What changes,	if any, would y	ou like to se	e at the lake	n Au Pro	IS CALLA BE OB	FAIFN E
ENOUGH TOU	IRISM & THE D	OUTIO GE	ER PURUS	DANIE THE	COULD BE OPE	POIVATE
PROPERLY MA	TO LOCKE TO	TIDE BEILD	ER PUBLIC	KHMUS. III	ICENTIVES FOR	MITTE
	TO LEASE 7					
Additional com	ments on the M	laster Plan R	levision or ab	out issues th	at should be studied	:
THERE ARE	CURRENT "P	ED ZONES"	THAT WERE	NEVER CON	MERCIALLY DEVEL	OPED
FIGURE OUT	T HOW TO G	ET THEM	DEVELORED	. I DO 6	SELIEVE, ALTHOUGH	THIS
MAY BE A	BIT OFF-TOPIL	, THAT I	POLLUTION C	OMTROL EN	TERING THE LAKE	EIOR
THE RIVER P	OR THAT MATTE	R BEING	DOWN STREET	AM OF ALL	DEIT) NEEDS TO	BE
ALWAYS IN TH	E FOREFRONT	OF ANY NE	W EFFORTS	OR CHANGE	S IT ALL TAKES I	TONEY.
Comments n	nay be submitted v	ia mail, email, f	ax or the project	website with at	tention to: Dana Coburn	, Chief,
Environmental	Branch, Planning a	nd Environmen	tal, USACE, Little	Rock District, P.	O. Box 867, Little Rock, A	AR /2203.
	Fax: (501)			sterPlan@usace	.army.mii	
			:: http://go.usa.g			
Written co	omments must be p	oostmarked, e-n	nailed, faxed, or	otherwise subm	itted by September 30, 2	2014-
Ann	18 – 29	30 – 40	41-50	51 – 64	65 and older	
Age (optional)	10-29	30-40	4			
(optional)			X			



Please use this form to respond to the following three questions that will be asked in this workshop. You may also use this form to provide additional comments about how you would like to see the Bull Shoals Lake Master Plan revised or on the issues that should be studied before a decision is made on Master Plan revisions.

The state of the s	n extra form and send				.C. § 552	2
A Comment of the Comm	ivacy r	ici oi	1 <i>31</i> T ,	J U.U	.0. 8 002	a
Address:						
E-mail:						
	Elea de see Bu	II Charle Lale	- i- 20	11:01	the same out	ندل بلع ا
	quality a					STOREM
The state of	0	W. 141021.	0		7 4/2	
What shout D	ull Chaple Lake	is most impo	stant to you?	What is the l	ast important to you	2
					east important to you	
a fresh	water son	ree for	local co	mmunita	and tourists.	
				- 0		
		1		benefit	Communities	
hundre	ids of miles	awai	8.			
Mhat abassas	- :6ald	uau lika ta sa	a at the lake	Twould	allow limited	
a multi-	s, if any, would	e and Con	mmercial	Aermits +	o accomodate a	
	ing eccono					
	0					
Additional cor	mments on the	Master Plan F	Revision or al	out issues th	at should be studied:_	I
think th	e Comps 8	F ENGN	EERS CO.	uld really	assist local cor	nmunitie
with the	e design t	implemen	tation of	tout to	systems If	ear _
aged Sex	otic system	us may	post a -	niew To	Water guality	3.
			the contract of the contract o		tention to: Dana Coburn, C	
Environmenta				e Rock District, P. asterPlan@usace	O. Box 867, Little Rock, AR	72203.
	Fax. (50)	7.77 4	e: http://go.usa.		artify.min	
Written	comments must be		ALL SAFETY OF THE SAFETY OF TH		itted by September 30, 201	.4.
Age	18 – 29	30 – 40	41-50	51 – 64	65 and older	
(optional)	10-23	0				



Please use this form to respond to the following three questions that will be asked in this workshop. You may also use this form to provide additional comments about how you would like to see the Bull Shoals Lake Master Plan revised or on the issues that should be studied before a decision is made on Master Plan revisions.

evtra form and send	it hack by Sentem	oher 30, 2014, to U	ISACE at the addre	C C F F O o
acy A	Ct of T	9/4,	D U.S.	C. 8 5528
		4-	- 1	* * * * * * * * * * * * * * * * * * * *
like to see Bu	III Shoals Lake	e in 20 years	> Low o	lensity Mcreation.
				0
e, Jishin	I shore	s w/o	houses	- woods -
Manti				
lant to see	e allis	ake co	mmercial	ized - with
				2
		TOWN IN THE	- 4 / -	
if any, would	you like to se	e at the lake	? None	
ments on the	Master Plan R	Revision or at	out issues th	at should be studied:
				CALL TO SERVICE SERVIC
1 an. 100	1) 02 1 0000, 1111	all. CLEATE DOTTE	act of Fren new creened	Sign Conference
	Website	e: http://go.usa.	gov/5hGF	
mments must be		e: http://go.usa. nailed, faxed, or		itted by September 30, 2014.
omments must be				itted by September 30, 2014.
	all Shoals Lake	all Shoals Lake is most important to see which is high rises, if any, would you like to see the second of the seco	a like to see Bull Shoals Lake in 20 years: all Shoals Lake is most important to you? And to see Ahis lake Co And rises, restauras if any, would you like to see at the lake? may be submitted via mail, email, fax or the project Branch, Flanning and Environmental, USACE, Little	III Shoals Lake is most important to you? What is the I



Please use this form to respond to the following three questions that will be asked in this workshop. You may also use this form to provide additional comments about how you would like to see the Bull Shoals Lake Master Plan revised or on the issues that should be studied before a decision is made on Master Plan revisions.

Your Na	vacy F	ACL OI	1972	F, 5 U	.3.6.	3 0028
Address						
E-mail:						
for be passes Tand TAN This for Wome	Reuman Li neg como over 40 Bull Sho	e same a the stoc to get years: L als:	to Ball De like	shoals The pe	My table ene, Table We've eaceful e	d like it Dily Rock Lak been doing nuinonment
Most in	ill Shoals Lake	is most impo	rtant to you?	What is the le	east important	shing lake
heast in develop	ment a	would	be the lak	a Lot	mone	
What changes	, if any, would	you like to se	e at the lake:	Less c	lrastic	
Additional con	nments on the I	Master Plan F	Revision or ab	out issues th	at should be st	udied:
Comments	may be submitted v	/ia mail email f	ax or the project	website with at	tention to: Dana C	oburn, Chief,
Environmental	Branch, Planning a	and Environmen) 324-5605, Em	tal, USACE, Little ail: <u>CESWL-BSM</u>	Rock District, P. asterPlan@usace	O. Box 867, Little I	Rock, AR 72203.
	200		http://go.usa.			20. 2016
Written co	omments must be	postmarked, e-r	nailed, faxed, or	otherwise subm	itted by Septembe	r 30, 2014.
Age (optional)	18-29	30 – 40	41-50	51 – 64	65 and older	



Please use this form to respond to the following three questions that will be asked in this workshop. You may also use this form to provide additional comments about how you would like to see the Bull Shoals Lake Master Plan revised or on the issues that should be studied before a decision is made on Master Plan revisions.

Feel free to	Vacv	Δ ct o	f 107	1/1/5	U.S.C.	8 552
Your Na	ivacy			4, J	U.U.U.	3 332
Address						
E-mail:						
			COM			
How would you	like to see Bu	II Shoals Lake	in 20 years	Clear	uneluti	tend +
safe for	swimm	inge	More find	Stocken	to bus	9
- Uin	fishermen	1 + 70u	ma Mas	130	is will	bung
MOW	e people	70 US	T V en	104 The	area, uni	reasing
- UNE UM	ni for a	ua priazi	wias is	MADI		
What about Do	II Cheala Laka	is most impo	tant to you?	What is the le	east important to	vou?
What about bu	olian l	11 (4 11 VI)	Tes Hu	combert	- + wlava	tion
11/1/m	Dorlling 6	at it	and 4	he Camil	Lun whe	non
The la	Ke. / W	line!	Ishim +	outhand	its so in	crease
stock	wie the la	ice D	to po	mote to	ournomen	5 ×
inerea	La uncor	ne en	area V	varinas	4 reserts	/
de	east- Do	word in	crease i	docks e	XXENT @ 1	Janna.
What changes	, if any, would	you like to se	e at the lake	Lakovie	w noods	Q
CALLAGO	Suctom	40	help Ko	on the	envision n	MY Y
D. W.	and ale	22 01	17 60	The Par	per we re	wain on
Sontie	yde ine	une of	lexel has	& deni	En muental	2 soltens
Additional com	monte on the l	Mactor Plan	evision or al	out issues th	at should be stud	lied: 4/4
Additional com	do NOT A	OPPL) M	on a clark	(11)0	do not W	AMT 4
- Thurst	Let dock	that I	vill not	- be tal	Cen Care or	non
drelle Y	D chatter	the P	ike		1	
Diag-S	- Cunti				, 0	
1	Keen out.	Dake Cl	lean + 1	nelutte	red!	
Comments n	nay be submitted	via mail, email, f	ax or the projec	t website with at	tention to: Dana Cob	urn, Chief,
Environmental	Branch, Planning a	and Environmen	tal, USACE, Little	Rock District, P.	.O. Box 867, Little Ro	ck, AR 72203.
	Fax: (501			asterPlan@usace	e.army.mil	
			: http://go.usa.			
Written co	omments must be	postmarked, e-n	nailed, faxed, or	otherwise subm	itted by September 3	10, 2014.
Age	18 – 29	30 - 40	41 - 50	51 - 64	65 and older	
(optional)						
THE STATE OF THE S						



Please use this form to respond to the following three questions that will be asked in this workshop. You may also use this form to provide additional comments about how you would like to see the Bull Shoals Lake Master Plan revised or on the issues that should be studied before a decision is made on Master Plan revisions.

Privacy Act of 1974, 5 U.S.C. § 552a

Feel free to take an extra form and send it back by September 30, 2014, to USACE at the addresses below.

Address
E-mail:
How would you like to see Bull Shoots Lake in 20 years? Very much as it is right now
How would you like to see buil 3hous take in 20 years:
No more approval for developments in Red Areas, if not already developed, like a Big Cedar Resort
Maintain the water quality and clarity
No big performance boats or big crusiers, too noisy and too big of wakes
Maintain the beauty of the shore line
What about Bull Shoals Lake is most important to you? What is the least important to you? We love the peace and quiet of the lake as it is today
Least important is any further commercial develoment
What changes, if any, would you like to see at the lake? As a property owner, would like to very selectively clear some downed and dead vegetation from the Corp land, for
fire control lanes and safety. We are concerned about our home in fire situation. This would also help in controlling
tick disease both to wild life and humans. Permits for a walking path so proprety owners can walk to lake.
Additional comments on the Master Plan Revision or about issues that should be studied: Develope a few A.T.V. trails in already approved areas.

Comments may be submitted via mail, email, fax or the project website with attention to: Dana Coburn, Chief, Environmental Branch, Planning and Environmental, USACE, Little Rock District, P.O. Box 867, Little Rock, AR 72203.

Fax: (501) 324-5605, Email: CESWL-BSMasterPlan@usace.army.mii

Website: http://go.usa.gov/5hGF

Written comments must be postmarked, e-mailed, faxed, or otherwise submitted by September 30, 2014.



Please use this form to respond to the following three questions that will be asked in this workshop. You may also use this form to provide additional comments about how you would like to see the Bull Shoals Lake Master Plan revised or on the issues that should be studied before a decision is made on Master Plan revisions.

Feel free to take ar	n extra form and send	l it back by Septer	mber 30, 2014, to	USACE at the addi	resses below.	
Your Na	ivacy <i>P</i>	Ct of	19/4,	5 U.S	S.C. § 55	2a
Address	,		,			
Emaile						
E-mail:	9					
How would vo	ou like to see Bu	ıll Shoals Lak	e in 20 years	Tus!	+ as book	1:4.7
	is Toda				od Sishir	101
Not so	Many C	boate	. Stay	to pri	Pool of 6	5915
Sine.				- 1		
-		3.12.12.		And A ser		
					east important to	
					tained it	21
FIREST	Pind apa	of Pois	11 Shan	Is is	anythin	tt-70
usin	Bird 300	30 6 1270	11 2.450		imba con	
What changes	, if any, would	you like to se	e at the lake	? The w	ster To be	checke
Quarter	14. Its 1				5 ago, keep	Boild,
T bouch	he' hake	To a	Very L	in Mil	- 1 minor	
			,			
					at should be studie	
We hi	Ked ho	es the	Meetin	gs w	ere pot	logether,
				`		
					tention to: Dana Cobur	
Environmenta					O. Box 867, Little Rock	, AR 72203.
	Fax: (50)	A STATE OF THE STATE OF THE STATE OF	ail: CESWL-BSM		e.army.mil	
			e: http://go.usa.			2011
Written	omments must be	postmarked, e-r	mailed, faxed, or	otherwise subm	itted by September 30,	, 2014.
Age	18 – 29	30 – 40	41 – 50	51 – 64	65 and older	
(optional)						



Please use this form to respond to the following three questions that will be asked in this workshop. You may also use this form to provide additional comments about how you would like to see the Bull Shoals Lake Master Plan revised or on the issues that should be studied before a decision is made on Master Plan revisions.

Your Na Priv	vacv A	ct of 1	1974	5 U S	.C. § 552a
Address	·acy / ·		,		101 3 00 <u>2</u> a
E-mail:					
E-man.					
How would yo	u like to see Bu	II Shoals Lak	e in 20 years	? I WAN	T BULL SHOALS LAKE
					ONDITION. I PREFE
THE COR	UPS TO MA	INTAIN	LIMITI	G BOAT	DOCKS.
What about Bu	ull Shoals Lake	is most impo	rtant to you?	What is the I	east important to you?
					IS MOST IMPORTANT.
LEAST IM	I PADTALIT I	S THE G	ENERNTI	DAL OF I	ELECTRICITY THAT
	OT BENE				SCOTE IT THAT
A				the second of th	IES THERE IS A
					TER'S SURFACE.
					ING (OR LIMITING)
					at should be studied:
Additional con	initents on the i	nastei Flaii i	cevision of al	out issues th	at should be studied
Comments r	may be submitted v	via mail, email, f	ax or the project	website with at	tention to: Dana Coburn, Chief,
Environmental					O. Box 867, Little Rock, AR 72203.
	Fax: (501				e.army.mil
Written	omments must be				itted by September 30, 2014
written co	omments must be	Jostinarked, e-r	naneu, raxeu, or	orner wise subm	itted by September 30, 2014.
Age	18 – 29	30 - 40	41 - 50	51-64	65 and older
(optional)		0		Q	
Age	omments must be	Website postmarked, e-r	e: http://go.usa. nailed, faxed, or	otherwise subm	itted by September 30, 2014.



Please use this form to respond to the following three questions that will be asked in this workshop. You may also use this form to provide additional comments about how you would like to see the Bull Shoals Lake Master Plan revised or on the issues that should be studied before a decision is made on Master Plan revisions.

Feel free t	1001/	t of 1	07/	ACE at the address	C. § 552	
Yeur N	acy Ac	il OI I	914, 3) U.S.	\mathbf{c} . \mathbf{g} 3328	a
Your Na						
Addres						
E-mail:						
v				00	No haral The	11
How would you	like to see Bull	Shoals Lake	in 20 years?	Clean	+ unclutter	ua,
1. Sewage		Privacy Act of 1974, 5	U.S.C. § 552a	o Keep	water cha	<u></u>
2. More F	FISH STOCK	Carl to	Inched	SP JISH	ing	
3. Better	Marins Y	parking	Date H	2 11/21	Tings use have	re but
-11 . 10	-current -	activity	- F1514	STOCKE	I will burn	altivit
- They 1	rea non	7		What is the le	act important to you	12
What about Bu	II Shoals Lake is	S most impor	tant to you?	Mat is the le	ast important to you	
* clean	liness +	JUNIONEC		an has	Co ,	
* FIZHI	100 4 15	10050- 1	ndillide	al dock	s as they	are
101	101 INC	are or	7011012		/	
- 1101	1 aner	X	1 ,			
Holn	Marines	+ resort	to by be	inging i	n / Our Mamas	of 1974, 5 U.S.C.
10-4	, if any, would y	The state of the s		Somoger	System	3. 13. 1, 3 3.3.3.
What changes,	1 1	OK W	e at the lane.		1	
- 11/01	CAISA DE					
	0		2.			
	su the b	Aactor Dian D	evision or ab	out issues tha	at should be studied	
Additional con	nments on the r	T CO	an Y	don't al	nor pinas	to dock
Pau	se seep	2			- /	12/1/
1100 6	Price our	lake!	Keep	it Safe.	need fish	STUCKE
mal	of to SIL	DONT F	ISHING Y	- Tolerno	ments	-
		11 - 1	/			Chief
Comments	may be submitted v	via mail, email, f	ax or the project	website with at	tention to: Dana Coburn,	R 72203.
Environmental	Branch Planning a	and Environmen	tal, USACE, LITTIE	sterPlan@usace	O. BOX BOY, LITTLE HOER,	,2203.
	Fax: (501				· co	
		Website	http://go.usa.	gov/snar	itted by Sentember 30, 2	014
Written c	omments must be	postmarked, e-r	nailed, faxed, or	otherwise subm	itted by September 30, 2	7.50
5	20 00	20 40	41 – 50	51 – 64	65 and older	
Age	18 – 29	30 – 40	41-30			
(optional)						



Please use this form to respond to the following three questions that will be asked in this workshop. You may also use this form to provide additional comments about how you would like to see the Bull Shoals Lake Master Plan revised or on the issues that should be studied before a decision is made on Master Plan revisions.

Your N	vacv A	ct of 1	974.	5 U.S	.C. § 552a
Addres			,		5.5.5
Addres					
1.46					
E-mail:					
					CTLY THE
					2, 2014) ONLY
			FLUCT	UATION	IN LAKE LEVEL
WHEN	EVER POS	SIBCE.			
	II Charlet also	a distribution		What is the I	and important to you?
					east important to you? RE LINE
					IAL DEVELOPEMEN
					O UN POLLUTED.
AND					
	IMPORTANT	TO ME	15 " HC	INTING"	WHICH I BECIEL
					TING OR FISHING.
What changes	, if any, would	you like to se	e at the lake	BE BOA	TING OR FISHING,
	NATE HU				EET OF
					NO SHOOTING
	HERE ON				
Additional con	nments on the	Master Plan R	evision or ah	out issues th	at should be studied:
	WELY BEL				
					OWED TO
	V, AS WE				
UPKE	EP THERE	TOF.			
					tention to: Dana Coburn, Chief,
Environmenta				Rock District, P. isterPlan@usace	O. Box 867, Little Rock, AR 72203.
	Fax: (501				artify.iiii
112.112			:: http://go.usa.g		itted by Contamber 20, 2014
Written c	omments must be	postmarked, e-n	nailed, taxed, or	otnerwise subm	itted by September 30, 2014.
Ago	18 – 29	30 – 40	41-50	51-64	65 and older
Age (optional)	18-29	30-40	()		O did older
The State of the S					



Please use this form to respond to the following three questions that will be asked in this workshop. You may also use this form to provide additional comments about how you would like to see the Bull Shoals Lake Master Plan revised or on the issues that should be studied before a decision is made on Master Plan revisions.

Your Na Pri	vacy A	ct of 1	1974,	5 U.S	S.C.	§ 552	2a ₌
E-mail:							
How would yo	u like to see Bu	III Shoals Lak	e in 20 years	?			
		ame as					
		nd less			of wa	iten le	vel,
That =	Important I am ah able to e it with	continu	keep v e to v /when	ny little pair / h	e 25 naintai	tell boo	and lock
I won	, if any, would ld like like the	to see	rainbow in the	trout 70's.	THE U	d to	the at the
Additional con	nments on the CKing rai	Master Plan F	Revision or a	bout issues the la	that shou	ld be studi	ied:
Environmental	may be submitted of Branch, Planning of Fax: (501 omments must be	and Environmen) 324-5605, Em Website	tal, USACE, Littl ail: <u>CESWL-BSM</u> e: http://go.usa	e Rock District asterPlan@usa gov/5hGF	, P.O. Box 86 ace.army.mi	67, Little Roc	k, AR 72203.
Age (optional)	18 – 29	30 – 40	41 – 50	51 – 64	65 a	nd older	



Please use this form to respond to the following three questions that will be asked in this workshop. You may also use this form to provide additional comments about how you would like to see the Bull Shoals Lake Master Plan revised or on the issues that should be studied before a decision is made on Master Plan revisions.

Your Na	vacy A	ct of 1	1974, 3	5 U.S.	C. § 552a
Address			•		-
					-
E-mail:					-
How would yo	ou like to see Bu operly ma level of	ill Shoals Lak	e in 20 years	docks	private boat dock replaced or update
7700	evel 1	Junere		V () 0	
	Ports/ Fiz				east important to you?
What changes	s, if any, would	you like to se	ee at the lake:	Designa commen	ted in make zones
permitted	to cht	dead tree	25 in +	the maint	amente zone.
Additional cor	mments on the	Master Plan F	Revision or ab	out issues th	at should be studied:
	l Branch, Planning	and Environmen		Rock District, P.	tention to: Dana Coburn, Chief, O. Box 867, Little Rock, AR 72203. .army.mil
		Website	e: http://go.usa.g	gov/5hGF	
Written o	omments must be	postmarked, e-r	mailed, faxed, or	otherwise subm	itted by September 30, 2014.
Age	18 – 29	30 – 40	41 – 50	51-64	65 and older
(optional)					



Please use this form to respond to the following three questions that will be asked in this workshop. You may also use this form to provide additional comments about how you would like to see the Bull Shoals Lake Master Plan revised or on the issues that should be studied before a decision is made on Master Plan revisions.

Your Nan Priv	vacy A	ct of 1	974, 5	5 U.S.	C. § 552a
E-mail:					
How would you BANKS	like to see Bull	Shoals Lake	in 20 years?	WEL ID CLU	L MANAGED
			D. Iwa		
What about Bu	II Shoals Lake is	CREATION	tant to you? \	What is the le	ast important to you?
PUBLIC	MARINA	S-LEAS	T IMPO	RTANT	
What changes,	if any, would y しんしい ト	ou like to see	at the lake?	GROOM	IED SHORE LINE
Additional com	ments on the N	Aaster Plan R	evision or ab	out issues tha	nt should be studied:
11005	DEAR AN	D FALL	EN) /RE	ES SHI	OULD BE
The second secon	- 0	*P 50	DILYCE	1_00()///	2 MILDECT
					NAVIGATION
HAZARD	GE SHAIN	N HAVE	THE	SAME -	TIME LIMITS
Comments r Environmental	nay be submitted v Branch, Planning a Fax: (501	via mail, email, fa and Environment) 324-5605, Ema Website	ax or the project cal, USACE, Little cal: <u>CESWL-BSMa</u> c: http://go.usa.g	Rock District, P. sterPlan@usace	O. Box 867, Little Rock, AR 7220
Written co	omments must be	postmarked, e-n	nailed, faxed, or	otherwise subm	itted by September 30, 2014.
Age (optional)	18 - 29	30 - 40	41 - 50	51 - 64	65 and older



Please use this form to respond to the following three questions that will be asked in this workshop. You may also use this form to provide additional comments about how you would like to see the Bull Shoals Lake Master Plan revised or on the issues that should be studied before a decision is made on Master Plan revisions.

be studied before a decision is made on Master Plan revisions. extra form and send it back by September 30, 2014, to USACE at the addresses below. acy Act of 1974, 5 U.S.C. § 552a Address E-mail: How would you like to see Bull Shoals Lake in 20 years? What about Bull Shoals Lake is most important to you? What is the least important to you? again Outting What changes, if any, would you like to see at the lake? PROBLEM tional comments on the Master Plan Revision or about issues that should be studied: for being sparsely populated Comments may be submitted via mail, email, fax or the project website with attention to: Dana Coburn, Chief, good fish Environmental Branch, Planning and Environmental, USACE, Little Rock District, P.O. Box 867, Little Rock, AR 72203. Hopfully we can Keep Fax: (501) 324-5605, Email: CESWL-BSMasterPlan@usace.army.mil it that way! Website: http://go.usa.gov/5hGF Written comments must be postmarked, e-mailed, faxed, or otherwise submitted by September 30, 2014. 65 and older 51 - 6441 - 5030 - 4018 - 29Age

(optional)

Bull Shoals Lake Master Plan Revision and Environmental Assessment



Please use this form to respond to the following three questions that will be asked in this workshop. You may also use this form to provide additional comments about how you would like to see the Bull Shoals Lake Master Plan revised or on the issues that should be studied before a decision is made on Master Plan revisions.

Your Na Pri	vacv Ad	ct of 1	974.5	JU.S.	C. § 552a
Address			· · · · ·		0.5000
Address					
E-mail:					
FARCAM	WITH I AV	E IN L	AW/DENS	ITY BE	CLEAR SHORELING
What about Bu	II Shoals Lake i	s most impor	tant to you? \	What is the le	ast important to you?
FISHIN	G SHOR	ELINE	FROM	BAAT-	+ BANK.
OF HYDR	, if any, would y DELECTRI NERATIN	C TO I	REDUCE	MAXIMUM DEPENDA	NCY ON FOSSIL
Additional con	nments on the I	Master Plan R	evision or ab	out issues tha	at should be studied:
Comments Environmental	Branch, Planning a	and Environmen 1) 324-5605, Em a	tal, USACE, Little ail: <u>CESWL-BSM</u> a	sterPlan@usace	tention to: Dana Coburn, Chief, O. Box 867, Little Rock, AR 72203. army.mil
			e: http://go.usa.g		20 2014
Written c	omments must be	postmarked, e-n	nailed, faxed, or	otherwise subm	itted by September 30, 2014.
Age	18 – 29	30 – 40	41-50	51 – 64	65 and older
Age (optional)	0				

Bull Shoals Lake Master Plan Revision and Environmental Assessment



Please use this form to respond to the following three questions that will be asked in this workshop. You may also use this form to provide additional comments about how you would like to see the Bull Shoals Lake Master Plan revised or on the issues that should be studied before a decision is made on Master Plan revisions.

Pri	vacv A	ct of	1974	5 U.S	S.C. § 552a
Address	i acy i		,	0.0.0	7.5. 3.50 <u>2</u> a
Address					
E-mail:					
changes	went we are a company of the company	e have	5000 a		Rock Lake.
What about Bu Tours Breads		is most impor			east important to you? to the Corps ivate hoat Lock
What changes	if any, would	you like to se			te 11
Additional con More Co of Residuish to		Master Plan R W Should Decess	1 4	out issues the	at should be studied: an aging popular e take-line and the water
HANCICA	a walve	ns for	ATVS AK	e very	difficult to obtain
Comments	I Branch, Planning	via mail, email, f	ax or the project tal, USACE, Little	Rock District, P.	O. Box 867, Little Rock, AR 72203.
	1 87. (30.		: http://go.usa.g		
Written o	comments must be				itted by September 30, 2014.
	10 20	30 – 40	41 – 50	51 – 64	65 and older
Age (optional)	18 – 29	30-40	<u> </u>		8

See attached

Bull Shoals Lake Master Plan Revision and Environmental Assessment



Please use this form to respond to the following three questions that will be asked in this workshop. You may also use this form to provide additional comments about how you would like to see the Bull Shoals Lake Master Plan revised or on the issues that should be studied before a decision is made on Master Plan revisions.

Your Nam Address:	rivacy /	Act of	1974,	5 U.S	S.C. § 552	la
E-mail:						
How would yo	ou like to see Bu	ıll Shoals Lak	ke in 20 years	?		
What about B	ull Shoals Lake	is most impo	ortant to you?	What is the I	east important to yo	ou?
What changes	s, if any, would	you like to se	ee at the lake	?		
Additional cor	nments on the	Master Plan	Revision or al	oout issues th	at should be studied	l:
	Branch, Planning	and Environmer	ital, USACE, Little		tention to: Dana Coburn, O. Box 867, Little Rock, A army.mil	
Written c	omments must be		e: http://go.usa. mailed, faxed, or		itted by September 30, 2	014.
Age (optional)	18-29	30 – 40	41-50	51-64	65 and older	

Name: Privacy Act of 1974, 5 U.S.C. § 552a Addres
E-mail:
Phone:

How would you like to see Bull Shoals Lake in 20 years? Have an alternate way to cross lake with a bridge. I would like to see a state owned restaurant and hotel located close to the Dam on the east side. I would like to see the trees cleared out by the Dam on the east side of the Dam in the park where you can see the lake better and with a gazebo for parties, weddings, etc.

What about Bull Shoals Lake is most important to you? What is the least important to you? Most important-to keep lake clean and stocked. Least important-is minimum flow.

What changes, if any, would you like to see at the lake? Have poultry/pig operations treat and disclose where they put their waste/manure and make them have a treatment plant before allowing runoff into a stream. Have septics inspected if they are close to the lake.

Additional comments on the Master Plan Revision or about issues that should be studied: For a time, the Corp. office on Beaver and Tablerock Lakes would issue a permit for tree trimming on Corp. property for trees 2 inches and smaller with a permit and inspection. I wish you would consider this on Bull Shoals.

On boat dock zoning-Bull Shoals is so big-many of us are too far away to go to a marina, and a boat dock is the only choice. Getting a boat dock is too hard to achieve. Even in a boat dock zoned area, you have to have a corp. road, 200 foot distance with an elevation of 254 feet. If you have boat dock zoning, you should be able to have a dock without adding a A, B, C part to it When you add all of that up, it makes it almost impossible. If in the new master shore plan, if you are in a cove that has existing boat dock zoning and then you place that same area into a new heading as being (environmentally sensitive), it would seem that this would totally eliminate any future boat docks. It seems your goal is to force us into a marina. If the corp. does not want any more individual boat docks, they should just say so and build some on their own, a 4 or 8 stall, and let the people buy one or rent one and pay an annual fee for upkeep.

I wish that every local corp. office could have some leeway in interpreting the rules in a reasonable manor for Bull Shoals Lake instead of all decisions coming from Little Rock and/or Washington D.C. The local corp. office knows more about Bull Shoals than anyone else. Anytime there is a new master plan, it usually means there are more regulations, more power for the government and less say for the people it serves. Please keep this thought in mind when making any changes. Please write any new changes in plain English and use a diagram, if needed.

I wish we could have a public meeting every two years, where people could come and talk to the corp. over a microphone and have the corp. come and listen and respond over a microphone so that everyone can hear the questions, comments and answers from both sides. The recent workshops, were not set up that way, and I wish you would consider a change.

I think you did the people on Bull Shoals Lake a disservice by halting any shoreline management requests from 5/23/14 thru 12/31/15(release 35-14). I think you should have continued to issue requests until your new plan was in place. The people of the United States own that lake. The corp. is the caretaker.

In closing, the corp. does many good things such as providing electricity from the dams and flood control. If there were no corp. of engineers, there would be no city of New Orleans without their levies and pumps.

Thanks for letting us respond. My age group is 51 to 64.

Bull Shoals Lake Master Plan Revision and Environmental Assessment



Please use this form to respond to the following three questions that will be asked in this workshop. You may also use this form to provide additional comments about how you would like to see the Bull Shoals Lake Master Plan revised or on the issues that should be studied before a decision is made on Master Plan revisions.

be studied before a decision is made on Master Plan revisions. Feel free to take an extra form and send it back by September 30, 2014, to USACE at the addresses below. rivacy Act of 1974, 5 U.S.C. § 552a Address E-mail: How would you like to see Bull Shoals Lake in 20 years? BULL BE A BEAUTIFUL , CLEAN, PUBLIC RECREATIONAL LAKE, THAT MAINTAINS A BALANCE AS AND POWER GENERATING LAKE. CLEAN AND CLEAR WAT QUALITY * WATER * WATER BUALITY & WATER What about Bull Shoals Lake is most important to you? What is the least important to you? _ - MOST IMPORTANT IS THAT, "IT IS MANAGED TO BE PUBLIC RESOURCE FOR GENERATIONS TO COME," SO MY GRANDEHILDREN AND YOURS CAN ENJOY THE LAKE AS WE ALL DO TODAY. T IMPORTANT IS USING MONEY IT GENERATES FEDERAL SPENDING. (WHICH I UNDERSTAND IS CURRENT What changes, if any, would you like to see at the lake? MORE ATTENTION TO PUBLIC USE: BETTER RAMPS, IMPROVED SIGNAGE. CAMPING, MORE COMMERCIAL ACCKS, MORE EMPHASIS Additional comments on the Master Plan Revision or about issues that should be studied: KNOW SOHE WOULD SAY THAT INCREASED RECREATIONAL WOULD DEBRADE WATER QUALITY, I DON'T FEEL THIS IS IF PROPERLY MANAGED. RECREATIONAL USE GENERATE MAKES THE LAKES BUACITY ALSO TO THOSE USING IT. Comments may be submitted via mail, email, fax or the project website with attention to: Dana Coburn, Chief, Environmental Branch, Planning and Environmental, USACE, Little Rock District, P.O. Box 867, Little Rock, AR 72203. Fax: (501) 324-5605, Email: CESWL-BSMasterPlan@usace.army.mil Website: http://go.usa.gov/5hGF Written comments must be postmarked, e-mailed, faxed, or otherwise submitted by September 30, 2014. 65 and older 51 - 6441 - 5030 - 4018 - 29Age

(optional)

I AM INTERESTED IN BEING ON A FOCUS GROUP ON THIS ISSUE.

Privacy Act of 1974, 5 U.S.C. § 552a

3

Bull Shoals Lake Master Plan Revision and Environmental Assessment



Please use this form to respond to the following three questions that will be asked in this workshop. You may also use this form to provide additional comments about how you would like to see the Bull Shoals Lake Master Plan revised or on the issues that should be studied before a decision is made on Master Plan revisions.

Feel free to take or	vacy A	ct of	1974	5 II S	.C. § 552a
Your Na	vacy /		1011,	0.0.0	.C. 3 002a
Address					
E-mail:					
-			-		a Apped for
How would yo	ou like to see Bu	III Shoals Lak	e in 20 years	? Uncho	anged - a hope fal
future -		112.11			3
3.5.1. Sec. 5	745 F - 17 - 174 - 1			The State of the S	77 74 77 77 77 77
					east important to you?
	ean clear				
	d how much				
Some of	the other	akes, 1	ney may b	e Closer to	tier and has fewer
	Bull Shoals				
	cs. Having p			e lake in	
			J		on this lake
					Swim beach at
Lakeview	- boat ra	mps tart	her away	trom su	uim beaches.
17.77.7		D. ACC. ACC.	Season and a		arran Carana arrangan
					at should be studied:
The close					hat due to budget
and staff	Cing issues	that so	me parks	have to be	· closed · I also
understand	Some par	KS ares	unter not	used as	much as expected
But the	closure of	Darks is	upsetting	and indi	cates a need for
better publ	licity about	Corps	Parks.		
Comments	may be submitted	via mail, email, i	fax or the project	website with at	tention to: Dana Coburn, Chief,
Environmenta	l Branch, Planning a	and Environmen	ital, USACE, Little	Rock District, P.	O. Box 867, Little Rock, AR 72203.
	Fax: (501) 324-5605, Em	ail: CESWL-BSMa	isterPlan@usace	.army.mil
		Website	e: http://go.usa.g	gov/5hGF	
Written c	comments must be	postmarked, e-r	mailed, faxed, or	otherwise subm	itted by September 30, 2014.
Age	18 – 29	30 – 40	41 – 50	51 – 64	65 and older
(optional)	10-25		71 30		



Your feedback will help shape the vision for Bull Shoals Lake in the future.



How would you like to see Bull Shoals Lake in 20 years?

SWLUSACE ARMY MIL | BY LITTLE ROCK DISTRICT

14,976 people reached

See Results

Like Comment - Share

Privacy Act of 1974, 5 U.S.C. § 552a and 41 others like

Top Comments +

this.

6 shares



Write a comment_





Little Rock District, U.S. Army Corps of Engineers These are all great comments. Please make sure you fill out a comment card. You may also use this form to provide additional comments about how you would like to see the Bull Shoals Lake Master Plan revised or on the issues that should be studied before a decision is made on Master Plan revisions. Comment cards are here: http://go.usa.gov/5JcF



Little Rock District > Missions > Planning > Bull Shoals Lake Master Plan Revision

The official public website of the Little Rock District, U.S....

SWL USAGE ARMY MIL | BY LITTLE ROCK DISTRICT

Like Reply Remove Preview Commented on by Jay Townsend [?] - August 21 at 12:40pm

I want you to stop shutting down the long-established campgrounds that allow convenient public access to the lake. No reason for it.

Like Reply 4 - August 19 at 9:54pm

Without you involved

Like Reply 2 - August 19 at 6:26pm

rivacy Act of 1974, 5 U.S.C. § 552a

h Clean

Like - Reply 1 1 - August 21 at 12:51am rivacy Act of 1974, 5 U.S.C. § 552a

r leave it alone its fine the way it is

Like - Reply 1 - August 20 at 9:23am

Privacy Act of 1974, 5 U.S.C. § 552a Without you involved Like Reply 12 August 19 at 8.25pm Privacy Act of 1974, 5 U.S.C. § 552a Clean Like Keply 17 | August 21 at 12:51am Privacy Act of 1974, 5 U.S.C. § 552a leave it alone its fine the way it is Like Keply 1 August 20 at 9:23am Přivacy Act of 1974, 5 U.S.C. § 562a The same as it is today! Reply 1 - August 20 at 7:27am Quit changing lake levels... my favorite fishing holes are under water and have been for almost 2 years. Like - Reply - August 21 at 4:46pm I don't about Bull Shoals but on Greers Ferry you need to let the landowners clean up the property below the white line dead trees and thorns aren't pretty. Like - Reply - August 21 at 3:44pm Privacy Act of 1974, 5 U.S.C. § 552a, Propane customers!!! Like - Reply - August 21 at 3:25pm ct of 1974, 5 U.S.C. § 552a Leave the stripers outta this theyre great eatin mountain home nas grown so much the lakes are good the way they are Like Reply August 21 at 9:23am. Privacy Act of 1974, 5 U.S.C. § 552a. Left alone. Unless you figure out how to kill stripers. Like Reply August 21 at 2:14am rivacy Act of 1974, 5 U.S.C. § 552a Empty Like Reply - August 20 at 4:34pm Privacy Act of 1974, 5 U.S.C. § 552a Like everything else, less government and more nature. You guys have wasted tax dollars every year on reworked parking and boat ramps and closing and removing campgrounds. Don't develop and stop trying to fix what's not broken! Like Reply August 20 at 4:27pm Privacy Act of 1974, 5 U.S.C. § 552a | agree with the restaurants and night life. We do have a great restaurant on the lake now "just Jackie's." But I would love to see more. Like Reply August 20 at 1:43pm Privacy Act of 1974, 5 U.S.C. § 552a Some restaurants and night life. I would also like to have a house and dock on the lake. Like Reply August 20 at 12:04pm Privacy Act of 1974, 5 U.S.C. § 552a A big bass fishery. Like - Reply - August 20 at 8:21am Privacy Act of 1974, 5 U.S.C. § 552a Every day! Like - Reply - August 19 at 8:36pm vacy Act of 1974, 5 U.S.C. § 552a Develop Like Reply August 19 at 6:01pm



We are in the process of updating the Bull Shoals Master Plan and need your input.



Your feedback will help shape the vision for Bull Shoals Lake in the future.

SWL USAGE ARMY MIL | BY LITTLE ROCK DISTRICT

14,392 people reached

See Results

Like - Comment - Share

Privacy Act of 1974, 5 U.S.C. § 552a and 46 others like this.

Top Comments +

(O)

♠ 2 shares



Write a comment_

The communities around the lake are like ghost towns. I think more snould be done to increase tourism.

Like Reply 3 August 21 at 1:04pm

Privacy Act of 1974, 5 U.S.C. § 552a

Like Reply 1 1 August 22 at 1:48pm

Privacy Act of 1974, 5 U.S.C. § 552a The Corp has repeatedly stated over the years, that Bull Shoals is a "flood pond and will be treated as such". They do not consider it to be a recreational lake. There is too much money on Table Rock to allow it to flood.

Like Reply 1 August 21 at 3:32pm

Privacy Act of 1974, 5 U.S.C. § 552a

Accol 1974, 5 U.S. Like Reply - August 21 at 1:22pm

rivacy Act of 1974, 5 U.S.C. § 552a welder right herd

Like Reply August 20 at 8:21pm

Act of 1974, 5 U.S.C. § 552a Sounds Good!

But trying to deal with the Core, is like trying to talk to a wall! Man we pay tax's to fund the Core, and they act like we don't know anything.

Like Reply 1 August 21 at 9:11pm

From:

To: <u>CESWL-BS Master Plan</u>

Subject: [EXTERNAL] ATTN: Master Plan Revision Comments

Date: Monday, September 29, 2014 9:49:22 PM

Dana Coburn, Chief, Environmental Branch, USACE, Little Rock District

In 20 years I would like to see Bull Shoals Lake remain largely undeveloped. I know that some development is inevitable, but except for some more docks and some more homes the lake has not changed that much since I was a child. I think that if people want a highly developed area Table Rock Lake is right next door. Keeping Bull Shoals Lake undeveloped provides a unique recreational experience that is difficult to find and hard to beat.

I have been coming to Bull Shoals lake since I was a young child. I have made many great memories over the years. I now own property on the lake and bring my family to enjoy the paradise that it is. Bull Shoals is unique and wonderful in that it has a "wilderness" feel. It provides for an amazing recreational experience to visitors. Preserving this experience is what is most important to me. Least important to me is further development. I think that there are many resorts and parks which are in decline that could be developed to their potential before further development would be desired or required.

As far as changes, I would like to see a decrease in the land zoned for high density recreation, and more land zoned for environmentally sensitive area or low density recreation. Specifically, I would like to see MUSIC CREEK PARK - FUTURE changed to an environmentally sensitive area. This is a remote and difficult area to get to by land, and I know that people who live in this area would like to see the option for development of MUSIC CREEK PARK removed. I think that there are plenty of other areas nearby that are also currently zoned high density recreation that would provide for easier access for people to enjoy the lake.

In conclusion, I love Bull Shoals lake because of the memories I have created with friends and family over the years. I hope that the new master plan allows this unique experience to be enjoyed by future generations. Thank you for the opportunity to voice my opinion.



From:

To: <u>CESWL-BS Master Plan</u>

Subject: [EXTERNAL] Bull Shoals Lake Master Plan Revision

Date: Monday, September 29, 2014 7:47:55 PM



After 20 years I would like to see Bull Shoals Lake as Clean and Pristine as it is now.

Clean and clear water is of most importance to me but everything about Bull Shoals Lake is important.

The one change that I would make is to create a ATV Trail Fee so that an ATV could reach all

Docks. We have a four slip dock in which two of the owners because of the terrain and climb

do not go to their dock. All four of the owners have a fear of an accident and there being no easy access to the dock or any dock near by. I personally have young grandchildren. It is very difficult to

get them to the dock. In 5 to 10 years it will be difficult for me to get to the dock. With a trail fee and regulations on how the trail would be maintained, access could be made safer and easier for all the owners and their friends and family.

I am located near the music creek park area in old plan. This area could be converted to WILDLIFE MANAGEMENT AREA or LOW DENSITY RECREATION. Because of funding it is hard for the Corp.

to maintain what parks we already have.

Thank you for this opportunity to express our opinion about the lake we love.

vacy Act of 1974, 5 U.S.C. § 552a From: CESWL-BS Master Plan To: Subject: [EXTERNAL] Bull Shoals master plan comments Friday, August 29, 2014 2:58:28 PM Date: Dana Coburn, Chief **Environmental Branch** CESWL-BSMasterPlan@usace.army.mil August 29, 2014 Dear Ms. Coburn: I enjoyed meeting you at the public meeting in Theodosia. In addition to my previous comments submitted at that meeting, I have two additional comments. Comment 1. Federally endangered bat species from Tumbling Creek Cave forage heavily over the riparian corridor lands along the Big Creek Arm of Bull Shoals. In view of this use I recommend that all ACE lands in this area be classified as "Environmentally Sensitive". Comment 2. ACE lands on the west side of Big Creek from approximately the mouth of Hampton Hollow downstream to a point about 1,200 feet downstream of the Highway U bridge over Big Creek overlie the spring system that drains Tumbling Creek Cave. These lands are also immediately adjacent to designated Critical Habitat for the federally endangered Tumbling Creek Cavesnail (Antrobia culveri). These lands should be managed in such a manner as to recognize that they provide presumptive habitat for the Cavesnail. Thank you.

Sincerely,

Privacy Act of 1974, 5 U.S.C. § 552a	

From:

To: <u>CESWL-BS Master Plan</u>

Subject:[EXTERNAL] Bull shoals master planDate:Monday, August 25, 2014 10:05:41 AM

I apologize for not using the form but I was unable to print it or edit it to send. My name is and I live My family and I have been using Bull Shoals Lake for recreation as long as I can remember. I like the lake as it is with the exception of the closing of campgrounds. Yes resorts are nice and I know they contribute to the local economy but there are many low income families in these areas that can't afford to stay in a resort and camping is their only vacation. We use the lake year round. My husband and sons fish fall, winter and spring. In the summer we swim, ski, and tube and just enjoy boating. We do not want to see the kind of commercialization that has taken place on Table Rock and Lake of the Ozarks. We want the lake to be available to our grandchildren to use when they have children.

Thank you,



 From:
 Privacy Act of 1974, 5 U.S.C. §

 To:
 CESWL-BS Master Plan

Subject:[EXTERNAL] Bull Shoals Master Plan RevisionDate:Monday, September 29, 2014 8:46:23 PM

Ms. Coburn:

Pertaining to the questions listed on the Master Plan our responses are as follows:



Our primary interests are with specific Army Corp camp grounds, namely Beaver Creek Marina. Campers were led to believe that a year ago a number of improvements were going to be made to this area. We were disappointed to learn of the minor improvements that occurred. A 50 amp service option at ALL campsites is strongly encouraged. This would allow larger campers to have a better selection. Currently, the 50 amp service sites are located in an area that is difficult for larger campers to enter, exit and turn around. Doesn't seem feasible to install 50 amp service to sites that only small campers can utilize. Smaller campers don't typically have dual AC units in which they would need 50 amp service for.

In addition, due to the proximity of camp sites to the bathroom it would be helpful to install another air conditioned, 4-stall family bathroom on the lower road. I would think this would be a marketing strategy and assist in generating more revenue for this campground. During holidays and summer months, 4 bathrooms for a sold out campground of this size is not practical.

A clearly marked swim area for families and children away from the boat launch is much needed. It has become a safety issue since the best access for swimming is at the boat launch. No swimming signs are being ignored simply because it is easier for families to keep track of their little ones in this clearly visible area. Marketing more family friendly amenities will encourage more quality, loyal customers.

The mowing service schedule should be adjusted prior to high volume dates. Obviously, holidays attract more customers. It would be helpful to all campers, tent campers especially, if the grounds were maintained prior to their stay. This would also assist in preventing unwanted guests (wildlife) and bugs from taking over. I have witnessed a number of campers, myself included, mowing their own campsite for the reason previously mentioned.

A decent Dock store or café would also attract more customers. Specifically one that was supervised and maintained in a consistent way that people could rely on that service. Rarely do we purchase fuel at the current dock store simply for the fact that management is never on site.

Finally, better management of lake levels. As lake levels rise and fall, management of the docks at access points are preferred.

Should the Army corp ever consider to privatize Beaver Creek marina or consider leasing campsites to individuals a number of regular campers would be very interested.

Thank you for the opportunity to provide my suggestions/input.

Sincerely,

Privacy Act of 1974, 5 U.S.C. § 552a

 From:
 Privacy Act of 1974, 5 U.S.C. § 552a

 To:
 CESWL-BS Master Plan

Subject: [EXTERNAL] Bull Shoals Master Plan Update Comments

Date: Thursday, September 25, 2014 12:58:56 PM

Dana Coburn,
Chief, Environmental Branch,
USACE, Little Rock District,
P.O. Box 867, Little Rock, AR 72203
CESWL-BSMasterPlan@usace.army.mil < mailto:CESWL-BSMasterPlan@usace.army.mil >

I appreciate the opportunity to comment on the update to the Bull Shoals Lake master plan. Although I have not personally used the lake as a recreational area, because Privacy Act of 1974, 5 U.S.C. § 552a we often are asked about various recreational facilities and things to do in Arkansas by guests and others seeking information on the regional attractions. I am a strong Privacy Act of 1974, 5 U.S.C. § 552a focused on preserving Arkansas' surface and ground water quality. I am also extremely concerned about the ongoing depletion of our aquifers in eastern and southern Arkansas with essentially no plan to protect or replenish this critical water resource. Springs and storm water are of coursed the source for our surface waters and, replenishment of our aquifers. Bull Shoals represents much more than a means for controlling flood waters and power generation. It also presents a great recreational opportunity for the public and a source of high quality drinking water for municipal water systems.

With regard to Bull Shoals Lake and the update to the Master Plan, I believe there is a balance which can be struck between conserving the majority of the existing and pristine environment which currently surrounds Bull Shoals Lake, protecting the lakes water quality and its sources and, increased opportunities for development of the lands within COE control. Protecting the natural environment which provides necessary filtering of stormwater runoff and wildlife habitat is extremely important to the long term health of the lake, wildlife and the esthetic beauty of the area for future generations. I also believe the lake use for public recreation has been underutilized as a resource for Arkansans and the Nation. Obviously recreational development will necessarily include not only campgrounds and swimming beaches, but requires other commercial facilities such as short term rental units, boat launching ramps, boat docks and fuel stations for marine vessels.

I firmly believes we as a Nation and a State need to protect our forests, wildlife and waters from the rape which has and continues to be common across the U.S.. However, I also believe that business, industry and environmentalists can work together to reach solutions that protect the environment and allow business to prosper. Practices such as clear-cutting which is apparently the timber industry standard and pollution of our waters by industry, developers, ranchers and farmers must be curtailed. Bull Shoals Lake is not immune from the pollution which results from the lack of adequate land protection practices. The COE and State Environmental Protection Agencies have often failed in their missions to protect the surface waters of our Nation as evidenced by the declining surface water quality across Arkansas.

I feel it is extremely important that the Bull Shoals Master Plan update address the specific regional issues which are causing the decline in the water quality of the lake and streams which feed the lake. Also, I feel it is critical that this Master Plan concurrently address the issue of septic, other waste treatment system pollution and stormwater borne chemical contaminants from other operations which affects the lake water quality.

High levels of turbidity result from erosion due to the destruction of reparian buffers along waterways, clear cutting of timber and the failure of developers to provide or maintain stormwater pollution prevention devices and State/County road maintenance crews to follow best management practices when repairing unimproved roadways are all contributors to deteriorating water quality. Also, excess nutrients from stormwater borne fertilizers from farmland, failed private septic systems near waterways, permitted livestock access to waterways are big contributors to our deteriorating water quality. And, of course stormwater also carries pollutants from city and development paved surfaces. I believe the COE

not only shares in the responsibility to protect our waters but should be proactive in assuring our constructed lakes are also protected from the sources of pollution above.

So I offer the following suggestions relative to the Bullshoals Master Plan update:

I agree with many others in the surrounding lake region that Bull Shoals Lake and its surrounding area are an underutilized Arkansas resource. I would propose consideration being given to designating two or three additional areas of shoreline with an appropriate supporting area of land surrounding this shoreline for further "recreational development such as campgrounds, RV parking, daytime picnic and swimming areas. These areas should be spaced relatively the same distance apart from one another and opened such that the public access to the lake and recreationally related supporting businesses such as boat rentals, marine fuel, campgrounds is increased. Hotels, motels, RV parks and private campgrounds with supporting restaurants and other businesses should be encouraged on privately held lands above the lake. I believe this would draw both National and Arkansas visitors which would help the local economy by providing jobs and the expanded service businesses which could provide additional opportunities to grow the local population. I feel that in conjunction with these large resorts, the tourist draw would ultimately increase the number of surrounding business that would include home (private and rental units) and other construction necessary to support this tourist and local services population. It of course would be critical that during construction and afterward the lake is well protected from pollutants.

I believe some additional shoreline development can be accomplished without endangering the overall surrounding environment and water quality only if other COE controlled lands around the lake are permanently set aside as nature reserves and, if coupled with regulations and local ordinances enacted to support green building and proper waste disposal could actually improve the lakes overall water quality. Hiking trails, riding stables, boat rentals, swimming areas and fishing opportunities would certainly grow as Bull Shoals began to draw more visitors.

Coupled with this increased development, I believe that the areas dedicated to wildlife habitat, forested and grass lands should be permanently established, including water surface and shoreline areas for waterfowl migration, breeding and fish spawning. This may mean closing off some shoreline and cove areas to the public, but I believe would be in the best long term interest of preserving the pristine and natural settings surrounding the lake while preserving the esthetic and pristine nature of the lake.

This master plan update must not be taken lightly and I feel it is extremely important that the general public, government, conservation and environmental groups come together to address issues and differences which arise as a result of the inputs the COE will be receiving. The plan update will likely require multiple reviews if it is to be effective and must not be dominated by one group.

I thank you for the opportunity to comment and sincerely hope my suggestions are found constructive.



 From:
 Privacy Act of 1974, 5 U.S.C. § 552a

 To:
 CESWL-BS Master Plan

Subject:[EXTERNAL] Bull Shoals Master PlanDate:Friday, August 29, 2014 5:18:12 PM

Hello,

are in Privacy Act of 1974, 5 U.S.C. § 552a Bull Shoals Lake. What has attracted us to Bull Shoals is the peaceful water that people like to enjoy without the issues of over crowding. From being on Table Rock we believe that the added pollution, noise, building etc would bring the same element to the lake. The prestine waters of Bull Shoals is like none other in the area. Though the added advertisement would somewhat benefit our resort, mom and pop run resorts, as seen on Indian Point at Table Rock, sit in the shadows of the condiminiums and struggle for guests. Once the lake is opened for more docks and building, the peaceful element will soon be gone. Its nice to be in the Ozarks, on a lake, and still have that being in the "Wilderness" feeling without parties, big boats, rough waters, etc. People ran from Lake of the Ozarks to Table Rock. Now they're running from Table Rock to Stockton Lake and Bull Shoals. I think that these are the signs of what NOT to do. There are small resorts on Lake of the Ozarks that the owners are having a hard time giving away. Take a look at a satalite pic of Lake of the Ozarks and Indian Point. I don't think you want your shoreline to be wall to wall docks..........I sure don't.

Thanks for your time and hope to be down there soon!



From: Privacy Act of 197

To: CESWL-BS Master Plan

Subject: [EXTERNAL] Comments on Bull Shoals Master Plan

Date: Friday, August 29, 2014 2:27:35 PM

Sir:

For the most part, I would not like to see any changes to the way Bull Shoals Lake is managed with the exceptions below:

1. No additional restrictions of any type.

- 2. Removal of all gates and barriers restricting the access to the lake for the poorer people unable to afford marinas and pay to park areas. The argument that erosion will take place is a smoke screen to hide the increase in government control of people and their activities.
- 3. Reversal of policies designed to funnel lake access to just a few locations.

What is most important to me is that we, the people, are allowed to use our lakes and streams. What is least important to me is well manicured public access areas.



From:

Privacy Act of 1974, 5 U.S.C. § 55

CESWL-BS Master Plan

Subject: [EXTERNAL] Comments regarding Scoping Activity for Revised Bull Shoals Master Plan

Date: Wednesday, August 13, 2014 11:05:56 AM

Thank you for the opportunity to submit comments during the Scoping phase of the Bull Shoals Master Plan revision.

The questions you have raised in your comment sheet are somewhat tangential to my primary concern...

Primary Concern

Bull Shoals Lake is located in a primarily rural area. It is an important driver of economic activity since agricultural and mineral extraction interests are now secondary. The local communities have now become enclaves for older (senior) residents. The younger residents in the communities with children face the prospect of watching the best and brightest of those children move away for job/career reasons. One of the management goals should be the creation of industries or opportunities for economic expansion in areas not related to senior focused service industries such as food service, medical care or care giving. Only with a vibrant and growing local economy can families grow and watch their children become contributing members of the local economy.

I believe that a management goal should be supporting an economic environment that would sustain multiple-generation family units from birth to latter years.

20 Year View

My view of the lake in 20 years is more 'developed'. The resort paradigm of the past is no longer viable. Most likely what is needed are changes that focus on individual ownership and the associated activity which will improve the economic activity in this area.

Importance of Bull Shoals

The fact of the lake and its views and recreation are important. Of equal importance is the consequence of the current regional economic isolation.

Changes in lake

Recognize that local economic activity is focused on better opportunities and expanded use and appreciation of the lake values and associated environs. Keeping a 97 mile long lake in a state of isolation and regulatory restriction penalizes the local community and its residents.

From:
Privacy Act of 1974, 5 U.S.C.

To:
CESWL-BS Master Plan

Subject: [EXTERNAL] Lake Use Master Plan

Date: Tuesday, August 26, 2014 12:02:20 PM

Q. How would I like to see Bull Shoals Lake in 20 years?

A. If possible, I would prefer it to return to the more primitive state it was in its early days. That would mean fewer private docks.

Q. What is most and least important?

A. Water quality is most important. Least would be availabity for expanding commercial enterprises.

Q. What changes would I like to see?

- A. 1. A restriction on additional private docks and a more stringent assessment on the older docks that remain in disrepair.
- 2. Improve or add to the launch areas so people would no longer launch from the gravel shores. A perfect example of this is at Buck Creek Park where the only usable launch at the present lake level is a one lane launch with the courtesy ramp occupying the second lane. The west ramp is too flat for safe launching but just west of that ramp is an area with a slope ideal for launching at most lake levels but is all gravel. Also, a 5 or 6 lanes launch would easily fit in this location. Has no one ever looked at this alternative spot? Perhaps consideration should be given to having someone function to reevaluate the possible launch areas in the parks.
 - 3. I believe the recreational aspects, particularly the fishery industry, should be given serious consideration. I've seen the lake level drawn down at a time when the fish's spawning beds were left without water, thus killing untold numbers of fish. Also, it would be a dream for the Corps and Game & Fish to work co-operatively in reducing the number of carp and gar. The carp, alone, cause the death of millions of Bass and Crappie every year by

eating all the eggs in the spawning nests. This was a problem in Lake

Carlyle in Illinois until the state allowed a controlled netting of the carp with the result that it brought back the major game fish. I know there is a vast difference between the features of the two lakes but a partial solution is possible if the powers that be will only ask.

4. Additional comments.....

My wife and I owned and operated the and during that time, we had a good working relationship with the Corps but it was explained to us by in the Little Rock office at the time we first bought the dock that our agreement with the Corps stipulated, for our business protection, that no one was allowed to establish a commercial slip rental business within 6 shore miles of our marina. However, in the early 90's, the

Corps allowed Lakewoods Resort to put in covered dock slips for their guest who paid an additional \$5.00 above their room rate for the slips. We paid a percentage of our gross income as part of our concessionaire's agreement to

the Corps while the resort paid nothing from their rental income. I saw this as a flagrant disregard for one of your concessionaires. When did the rules change? This was a shame on you!!

I am 74 years old

From:

To: <u>CESWL-BS Master Plan</u>

Subject: [EXTERNAL] land use plan Bull Shoals - page 1

Date: Monday, September 29, 2014 9:09:52 AM

Hi - I am writing so you will have my input regarding your future plans for Bull Shoals Lake. The following are my concerns and thoughts based perhaps on common sense, life experiences, and property rights. I realize that this is long, but each section does have a valid point or observation. For you information I am not anti corp and I had given in years past the corp of engineers rep verbal access to walk my land so he could check the corp property that runs along my lake property near Fayetteville, AR. This was done as a friendly gesture on my part - as in letting someone visit you.

As you read this - think on what government rights are and what peoples rights are. Sometimes a group gets thinking in the mind set that what is yours is theirs.

Think of fracking - a gas resource - but how would you view it if it was under your land? My daugher had to go to the fracking fields and was told my a landowner that a big gas company offered them an x amount of money for their fracking easments(rights). They then told them that if they did not sign the agreement within x amount of days then they would take them to court and that they would win because really they had no rights. I told her that was an example of big business behind big money.

Common sense tells me that you do need a dam, there will be population shifts in case of long droughts, fracking is necessary (but more studies of environmental impact is needed) and you don't send Arkansas water to Texas so they can grow corn crops to fuel cars. ha

Life experience part:

Years ago a group asked my father for an easement so they could use a strip of his land so they could measure a water meter along the wet/dry river behind his house. I was surprised when he said no. They wanted something in writing recorded. My father had a nice driveway/parking area where they could easily park their truck. It wasn't an issue of them crossing his land to get to the river - the river had plenty of places for access a few feet away from where they wanted the access, they had in the past walked on my fathers property to get to the river, they just wanted a place to park. There were places to park, just across the street. Easy access and parking aside, they wanted easement. My father then explained to me how EASEMENTS are FOREVER, and I realized that he was protecting his future use of the land. His past experience also included power companies putting lines across the middle of his property instead long fence lines - I've even had phone companies run lines without my easement consent.

Over the years I have seen where local, county, federal and utility companies come into an area and bulldoze a person's rights. The terms "good for the growth" are used. Some are used more for personal gain - "friends of friends". Some examples are when a city decides it wants to place "nicer" growth along an older established seaside village. You take out the smaller homes and put in resorts. My thoughts are mixed on this. Marietta, GA has reclaimed a poor section where most of the homes are rentals. As the tenants leases are up they are not renewed, the house torn down, and new homes put up and sold to wealthy folks. If I was an owner of one of the homes I would be happy unless they forced me to sell when the market was low, as a tenant it would cause undo hardship with the added cost of moving expenses to find other low cost housing.

I believe government (county and federal) needs to offer funding for growth. I understand your need to do a updated land use plan for future growth so you can get funding. However while watching the video I noticed some wording which overflowed your plans onto my private property. It stated in the video that some of these programs were not used along our lake, but it concerns me and raised some questions.

What if I keep my oak trees on my lake property and then you decide that the current deer population needs my oak trees? If you see my home, I am the one person in our GA neighborhood that has keep their trees. This is where things get dicey. I feel I have the right to do whatever I want with my oak trees - it is on my land. I plan to move out to the lake one day - my family has been in the area before the Civil War. My family and relatives have fought in American Wars to protect their rights and future generations rights along with YOUR rights. Now if my tree falls on your land (corp property) You have the right to ask me to remove it. If deer are an endangered species than I am open minded.

So where is the balance? I grew up during the time when the Buffalo River National Park developed. We lost our swing on our tree because of Park rules. I can live with that, it makes me sad though. Recently they say we can't jump off the bluffs along the lake. I know a good jumping bluff that my future grandkids will not be able to have the thrill of. That makes me sad. I recently camped at a state park with a nice lake in GA - you could fish, motor and canoe on the lake - BUT you could only swim in their beach area. So who made that stupid rule? Again things get dicey. My wants may not be your wants and visa versa.

Sorry I have to go here - will continue with part 2 later. It would be great with talking face to face - so much is lost in text.

From:

To:

CESWL-BS Master Plan

Subject: [EXTERNAL] Master Plan Revision

Date: Wednesday, August 27, 2014 9:27:57 AM

Q: How would you like to see Bull Shoals in 20 years?

A: With no more private docks than it has now-even fewer if those here are not maintained well. I feel the public boat docks should be given the ability to grow as needed to accommodate the increase in boat owners. I do think there should be more public boat launches established so people don't use the shore lines to launch.

Q:What about Bull Shoals is most important to you?

A: The water quality and asthetic natural beauty. The maintaining of the fish population and habitat would score a very close 2nd. This means getting rid of the large number of carp, gar and now ZEBRA Mussels!! I would also like to see the established Corps Parks remain open for longer periods of time. No need to build new ones because the old ones are not being used to their potential.

Q: What is the least important? That's a hard question for me to answer because it seems to me the things that are most important all inter-relate. One action reflects on another, so all in all, everything is important.

Q: What changes, if any, would you like to see at the lake?

A: 1) Fewer or no Professional bass tournaments. Putting money on chatching fish changes the personalities of most of the people participating. They get really rude. It also opens up the lake to foreign species such as the zebra mussels which now coat the bottom of this mid-lake section.

- 2) Consideration of the fish spawns.
- 3) All septic tanks be in code with water quality.

Additional Comments: No foreign species of plants , fish, etc. should be introduced or maintained. For instance: Strippers. It seems to me that every time there is a "stocking" of strippers, the crappie and bass populations drop off.

I am 70 years old. We have been a part of Bull Shoals since 1981 when we purchased the The complexion of the waters and shore line have changed greatly in that time - not for the better. Thank you for the opportunity to "sound off".

From:

To: CESWL-BS Master Plan

Subject: [EXTERNAL] Master Plan Survey

Date: Monday, September 29, 2014 8:41:23 PM



Camp at TUCKER HOLLOW around 10 times a year.

Lake in 20 years:

Pretty much the same. Anything to do for water quality and better fishing.

What I like most:

Low level of traffic, clean water, fishing, beauty of lake, not houses everywhere.

What I like least:

Snakes, ha, debris in lake when lake has risen, and the awful water tower.

Changes:

Would love to have hiking trails! Wildlife management is always great. Love the eagles.

More low level density areas for availability for boat docks for residents.

Do not need any more high density areas.

Would like recreation areas maintained, open longer, full hookup would be great.

Thank you for allowing us to be apart of this revision for the lake I love. Plans are to move to lake as soon as we can.



Sent from my iPad

From:

To: <u>CESWL-BS Master Plan</u>
Subject: [EXTERNAL] Master Plan

Date: Monday, September 29, 2014 2:53:02 PM

Dear Ms. Coburn,

Twenty years ago we bought our property, we required two things we wanted several acres and we wanted a dock approved cove. We found what we wanted and were willing to pay extra for it. We feel that it is very unfair that we will loose our right to put in a dock because of the new Master Plan. It will hurt us financially and I believe it is morally wrong under the Grandfather laws of this country.

We believe that it is only fair that we retain our dock approved cove and our right to a path to have access to it. The property is surrounded on three sides by the lake we own sixty eight acres, with the new zone it will virtually make the lake inaccessible to us.

I hope you will take this into consideration, before the final decision is made.

Thank you for your time



Our property is located on Privacy Act of 1974, 5 U.S.C. § 552a(b)

 From:
 Privacy Act of 1974, 5 U.S.C. § 552a(b)

 To:
 CESWL-BS Master Plan

 Subject:
 [EXTERNAL] My suggestion

 Date:
 Friday, August 22, 2014 9:43:45 AM

I moved here in 1998 and have seen some very damaging things happen to this lake since then. The biggest is the runoff of septic systems into the lake, which is most obvious in the winter after the vegetation has died off. This lake was crystal clear from early winter up until late Aug or Sept know it is green with slim almost all year round. It won't be long until this lake will be like the Lake of the Ozarks. Unfit to swim in.

The second problem that needs to be fix is the rules the Corp. lay down. Rules are good. We need them to keep things on an equal playing field, so to speak. The problem is that doesn't happen. The Corp. lay out a rule and give people the time needed to fix there violation then turn around and either give out extensions or does nothing to those who are still violating the rules. Example boat dock's. Resorts have had plenty of time to replace there flotation devises and are obviously not going do do so. You make idle threats and they ignore them. Rules that are not backup with consequences have no meaning. You seem to have two separate set of rule. One for the average person who has a dock and one for the resorts who ignore your rules. You even have a rule that the average person ignores. The one that say's you cannot have more than a two slip dock unless it is a community dock. There is one in Howard Creek that has been there since before I moved here and has been threaten many times and nothing has been done. This is a 8 boat dock slit that is owned by one person and doesn't even have a boat in it most of the time. It still has the Styrofoam floatation devices. I wonder how he got the permit in the first place? So you see what I am getting at all the work you are planning to do will have no meaning if you don't enforce the Corp. own rules in a timely manor.

Third why are you spending the money to put ponds in for deer to drink when there is a lake so close? This is a very poor use of taxpayers money. Now I understand that the Corp. is putting in feed plots of the deer? I hope this is false. Please tell me that it isn't true. The locals feed the deer and the population is booming. No need for feed plot's.

Please don't do the corporate bailout thing when it comes the resorts. I have heard how tuff it is to run a resort from so many of them that it makes me sick. They drive around in new cars and go to Wal Mart and spend there profits instead of putting it back into the business as any good business man would do. Besides the resorts have already received there bailout in a form of water bailout by HUD.

Thank You Privacy Act of 1974, 5 U.S.C. § 552a(b)

Bull Shoals Lake Master Plan Revision and Environmental Assessment



Please use this form to respond to the following three questions that will be asked in this workshop. You may also use this form to provide additional comments about how you would like to see the Bull Shoals Lake Master Plan revised or on the issues that should be studied before a decision is made on Master Plan revisions.

Your Name/Organiz Address: Privacy Act of 1	eation: P 974, 5 U.S.C. § 552a	rivacy	Act of 1	974, 5	U.S.C. § 55	2a(b)
E-mail: \overline{f}						
How would you like as if is now some what want this lake	. Ili	te the	the take	Pretty at I for "Time ! e some a		
What about Bull Sho	oals Lake is i	most impor	tant to you?	What is the le	ast important to you	1?
The water	clarity	for boo	atins and	swimmi	s is important	tame
What changes, if an	y, would you	u like to see Ramps f	at the lake?	Possibl	y to improve	some
Additional comment	2 17 18 2 2				t should be studied:	,
Environmental Branch	n, Planning and Fax: (501) 32	Environmenta 24-5605, Emai Website:	al, USACE, Little I: <u>CESWL-BSMas</u> http://go.usa.go	Rock District, P.C terPlan@usace. pv/5hGF	ention to: Dana Coburn, D. Box 867, Little Rock, Al army.mil ted by September 30, 20	R 72203.
	18 – 29	30 – 40	41-50	51 – 64	65 and older	- 7.

Bull Shoals Lake Master Plan Revision and Environmental Assessment



Please use this form to respond to the following three questions that will be asked in this workshop. You may also use this form to provide additional comments about how you would like to see the Bull Shoals Lake Master Plan revised or on the issues that should be studied before a decision is made on Master Plan revisions.

Your N						
Addre						
E-mail						
						UU
How would yo	ou like to see E	ull Shoals Lak	e in 20 years?	Malu	ial sesson	asqu
P. Jases	red. A	deliona	STORY	ation	4 10 are	color
tocan	Bruch .	- EDICE	expan	2100	of Son	e Mou
ascas.					<u> </u>	
				A TOTAL OF THE PARTY OF THE PAR		
What about B	ull Choole Lake	a is most impo	stant to you?	What is the l	east important	to you?
Wilde about B	all Silogia Favi	2			case important	
Tian	drase	Lian	·			1
	3					7
				× ×	100	
	s, if any, would	you like to se			(Sis)	ude
Marrag	I wan &	m lo	most la	renty		
•	7	***		(1)		
		·				die de
Additional cor	nments on the	Master Plan F	Revision or ab	out issues th	at should be stu	died:
					tention to: Dana Co	
Environmenta		g and Environmen 01) 324-5605, Em a			O. Box 867, Little Rearmy.mil	JCK, AR 72203.
	· um (se		e: http://go.usa.g			
Written c	omments must be				itted by September	30, 2014.
Age	18 – 29	30 – 40	41 – 50	51 – 64	65 and older	
(optional)	18-23	30 - 40				

Bull Shoals Lake Master Plan Revision and Environmental Assessment



Please use this form to respond to the following three questions that will be asked in this workshop. You may also use this form to provide additional comments about how you would like to see the Bull Shools Loke Master Plan revised or on the issues that should be studied before a decision is made on Master Plan revisions.

2 233 (232)	· · · · · · · · · · · · · · · · · · ·	ν.		
Privacy	Act of	1974, 5	U.S.C.	§ 552a(b)

1					***************************************	-
How would you	u like to see Bu	li Shoais Lake	e in 20 years?	Unspoi	led, just like	
1+ 15 10	ady					
			(1.1.1.1.1.1.1.1.1.1.1.1.1.1.1.1.1.1.1.			
-						
What about Bu	III Shoals Lake i	s most impor	tant to you? W	/hat is the le	ast important to you	?
I've abilit	y to avoid	the crow	Nd. The	undevelope	d Shoreline a	nd
distance	bletween ac	cess points	, make eu	ery trip a	d Shoreline a great experience	e,
	3300000 000					
What changes,	, if any, would y	ou like to see	e at the lake?_	More c	ontrol of lake the year fish	
levels to	allow more	shoreline	e cover for	young of	the year fish	
				1 1		
	100000000					
Additional com	ments on the M	aster Plan R	evision or abo	ut issues tha	t should be studied:_	
	*	1	4			
Э.				00 ADT - 00 ADT -	· · · · · · · · · · · · · · · · · · ·	1000 117
-						
	Branch, Planning a	nd Environment 324-5605, Ema	same that the second reason we have the	ock District, P.C erPlan@usace.a	ention to: Dana Coburn, C J. Box 867, Little Rock, AR army.mil	
Written co	omments must b e p				ted b y September 30, 201	l4.
Age	18 – 29	30 – 40	41 – 50	51 – 64	65 and older	
(optional)						
	_			1000 - 1000 P		

Bull Shoals Lake Master Plan Revision and Environmental Assessment



Please use this form to respond to the following three questions that will be asked in this workshop. You may also use this form to provide additional comments about how you would like to see the Bull Shoals Lake Master Plan revised or on the issues that should be studied before a decision is made on Master Plan revisions.

Feel free to take an extra form and send it back by September 30, 2014, to USACE at the addresses below.

Privacy Act of 1974, 5 U.S.C. § 552a(b)

How would you the is would !!	/ / . 1 / 1	ill Shoals Lak Olvelog e more	- //	I II	ne it the nature 1) the lake	way
- I	Il Shoals Lake eness of like to 2		11	4	family.	you? ±
What changes,	if any, would y	you like to se	e at the lake?	more	vivate bo	at
Additional com	ly has a	pproxIO	acres or	, the 1	hat should be stud	ed@
at law de revises H	-1-01	one, we dooks.	ie army	corp of	Engineero	repit
	ranch, Planning a	nd Environment	, ,	Rock District,	attention to: Dana Cob P.O. Box 867, Little Roc ce.army.mil	,
Written cor	nments must be p		: http://go.usa.go nailed, faxed, or o		mitted by September 3	0, 2014.
Age (optional)	18 – 29	30 – 40	41-50	51-64	65 and older	

		Postage Required

Dana Coburn, Chief Environmental Branch, Planning and Environmental Little Rock District, U.S. Army Corps of Engineers P.O. Box 867 Little Rock, AR 72203

------Fold Here------

Tape ends before mailing

Bull Shoals Lake Master Plan Revision and Environmental Assessment



Please use this form to respond to the following three questions that will be asked in this workshop. You may also use this form to provide additional comments about how you would like to see the Bull Shoals Lake Master Plan revised or on the issues that should be studied before a decision is made on Master Plan revisions.

Feel free to take an extra form and send it back by September 30, 2014, to USACE at the addresses below.

Privacy Act of 1974, 5 U.S.C. § 552a(b)

How would ve	ou like to see Bu	II Shoals Lak	ce in 20 vears	? NOT A	LOT OF DEVELOPMENT.
	LY NO LAR		-		VATURAL:
The state of the s	CE TO SEE			,	LISING THE LAKE
		FISHI	NG, Gos		PATER + A NICE
What change	s, if any, would y	ou like to se	ee at the lake	? more p	ZIVATE BOAT DOCKS
Additional co	mments on the I	Aaster Plan F	Revision or al	oout issues that	at should be studied:
					LAKE LOCKTED P
LAT. 36°					"+ 9,38" W.
PLEASE KE	EP IT AT L	OW DEN	ISITY. W	HEN ARMY	CORPS OF ENGINEERS
					PROPERTY ZONED
FOR PRI	VATE BON				
Comments	may be submitted v l Branch, Planning a	ia mail, email, f nd Environmen	ax or the projectal, USACE, Little		ention to: Dana Coburn, Chief, D. Box 867, Little Rock, AR 72203. army.mil
		Website	: http://go.usa.	gov/5hGF	
Written o	omments must be p			-	tted by September 30, 2014.
Age (optional)	18 – 29	30 – 40	41 – 50	51-64	65 and older

 _		Postage Required
 _		

Dana Coburn, Chief Environmental Branch, Planning and Environmental Little Rock District, U.S. Army Corps of Engineers P.O. Box 867 Little Rock, AR 72203

-----Fold Here----------------------------Fold Here-----------------------------

Tape ends before mailing



Please use this form to respond to the following three questions that will be asked in this workshop. You may also use this form to provide additional comments about how you would like to see the Bull Shoals Lake Master Plan revised or on the issues that should be studied before a decision is made on Master Plan revisions.

Privacy Act of 1974, 5 U.S.C. § 552a(b)

Feel free to take an extra form and send it back by September 30, 2014, to USACE at the addresses below.

Α

Privacy Act of 197						
				11	Taller and Market Control	
•	ou like to see Bu		•		lake as it is now for the	most part
_			any commercia	<u>al developm</u>	ent in the red areas.	
	el, and clairity ar	-	,			
	, ,					
					dead trees and select tre	
	·	•			ble to extend an existing	
		•	•		least important to you?	·
			•			
Commercial	development is le	east importan	ıt			
What changes	s, if any, would y	ou like to se	e at the lake?_		nents above and maintair	<u>ı boat r</u> amps
				better		
			Revision or abo	ut issues th	nat should be studied:	
Allow ATV's to	<u>o be used in sele</u>	ct areas.				
Comments	may be submitted y	ia mail. email. fa	ax or the project v	vehsite with a	ttention to: Dana Coburn, Chi	ef.
	•				O. Box 867, Little Rock, AR 7	
			il: CESWL-BSMas			
		Website	: http://go.usa.go	v/5hGF		
Written o	comments must be p	ostmarked, e-m	nailed, faxed, or o	therwise subm	nitted by September 30, 2014	
Age	18 – 29	30 – 40	41 – 50	51 – 64	65 and older	
(optional)	10-29	30 - 40	41 - 30	71 - 04	OS and older	



Please use this form to respond to the following three questions that will be asked in this workshop. You may also use this form to provide additional comments about how you would like to see the Bull Shoals Lake Master Plan revised or on the issues that should be studied before a decision is made on Master Plan revisions.

APrivacy Act of 1974, 5 U.S.C. § 552a(b) S.C. § 552a(b)

Feel free to take an extra form and send it back by September 30, 2014, to USACE at the addresses below.

Yo

Ad				
E-mail:	Privarivacy Act of 1974, 5 U.S.C. § 552a(b)		Privacyacy Act of 1974, 5 U.S.C. § 55:	
trails in on the state like to se	our area. We have the Dam or federal government will	We don't believe the Site campground in not provide the funds	re should be more cam our area now that has be to fix or repair so that	p grounds & rv parks or hiking been closed for several years and it can be re-opened. We would the there are enough marina on
	cout Bull Shoals Lake is reciate how clean the water			
What ch	nanges, if any, would yo	u like to see at the	lake?	
We wou	ld like to make sure that peo	ople pick up after the	nselves. Better policin	g of the area & higher fines for
	o break the rules. We wo			
Environ	entally Sensitive so that no	Hiking/ATV trails or	camp ground are add	ed to our area
Addition	nal comments on the Ma	ster Plan Revision	or about issues that	should be studied:
	perty at Big Music /Little Mu			
	Ve do not want any camp g		_	•
		Environmental, USACE 24-5605, Email : <u>CESWL</u>	, Little Rock District, P.O -BSMasterPlan@usace.a	. Box 867, Little Rock, AR 72203.
		Website: http://go		
W	ritten comments must be pos	tmarked, e-mailed, fax	ed, or otherwise submitt	ed by September 30, 2014.
Age	18 – 29	30 – 40 41 – 5	50 51 – 64	65 and older
(optional)	
· •				

	Postage Required
Dana Coburn, Chief	
Environmental Branch, Planning and Environmental	
Little Rock District, U.S. Army Corps of Engineers	
P.O. Box 867 Little Rock, AR 72203	

Tape ends before mailing



Please use this form to respond to the following three questions that will be asked in this workshop. You may also use this form to provide additional comments about how you would like to see the Bull Shoals Lake Master Plan revised or on the issues that should be studied before a decision is made on Master Plan revisions.

Feel free to take an extra form and send it back by September 30, 2014, to USACE at the addresses below.

Privacy Act of 1974, 5 U.S.C. § 552a(b)

400 30 00
How would you like to see Bull Shoals Lake in 20 years? More personal for the formation of
AND SCENIE WITH CLEANER WATER
on ATLEAST AS CLEAN AS NOW!
What about Bull Shoals Lake is most important to you? What is the least important to you?
OST SCENIC BEAUTY - CLEAN WATER -
FLOUD CONTROLL - HOBITAT FOR ANIMA
AND PISH
EAST - POWER GENERATION
- COMMERCIAL DEVELOPMENT
- HOUSING
What changes, if any, would you like to see at the lake? NATURAL SETTINGS
FOR CAMPING HIKING - EZIMINATE ANY
DEVELOPMENT WITHIN A MILE OF SHORE
LINE - LIMIT BOAT DOCK STOBUSTING WITH NO
EXDANSION
Additional comments on the Master Plan Revision or about issues that should be studied:
FISH SPECIES AND COUNTS
WATER CLEAN LINESS SANDARDS
METHODS TO ELIMINATE POLLYTION PROM 190475
AND USENS DETHE LAKE
ANIMAR SPECIES SYNNOWN DING THE LAKE AND THE
Comments may be submitted via mail, email, fax or the project website with attention to Dana Coburn, Chief,
Environmental Branch, Planning and Environmental, USACE, Little Rock District, P.O. Box 867, Little Rock, AR 72203.
Fax: (501) 324-5605, Email: CESWL-BSMasterPlan@usace.army.mil

Website: http://go.usa.gov/5hGF
Written comments must be postmarked, e-mailed, faxed, or otherwise submitted by September 30, 2014.

41 - 50

51 - 64

65 and older

Age

(optional)

18 - 29

30 - 40

How we would like to see Bull Shoals Lake in 20 years?

Much the way it is now. We don't desire any more commercial locations than those already developed. The undeveloped commercial (red) locations that are marked on your lake map should be re-zoned to prohibit development. The other lakes in this area are generally more developed. Can't we have just one lake that is mostly natural and undeveloped?

What about Bull Shoals Lake is most important to you? What is least important to you?

Most important is the preserved natural look. The feel of remoteness. Least important: None

What changes, if any, would you like to see at the lake?

Property owners that live on the lake (on the Corps line) should be able to have a meandering trail to the water. The arbitrary limit of 250 feet is a huge sore point for everyone we know. It shouldn't matter how far the water level is to the Corps line. We have heard that the reason for the 250 foot trail length limit is that the USACE believes longer trails are too much of a temptation for ATV owners. There is an easy way to prevent motorized abuse of trails. Merely limiting the width of the trails to two feet makes it impossible for ATVs to pass. Trails would still need to be approved and permitted as they are for boat dock trails. A small number of approved volunteers could assist with this program if the USACE is personnel limited. Please contact Todd Boyers if you would like my ideas.

Additional comments: None

Household of two, between the ages of 51-64



65 and older

Please use this form to respond to the fallowing three questions that will be asked in this workshop. You may also use this form to provide additional comments about how you would like to see the Bull Shoals Lake Master Plan revised or on the issues that should be studied before a decision is made on Master Plan revisions.

Feel free to take an extra form and send it back by September 30, 2014, to USACE at the addresses below.

Privacy Act of 1974, 5 U.S.C. § 552a(b)

E CONTRACTOR DE LA CONT
How would you like to see Bull Shoals Lake in 20 years? I LIKE THE PERCEFULATES
Y LOW TRAFFIC THE LAVE CURRENTLY OFFERS. I WOULD LIKE TO SEE,
CONTINUED CONTROL ON DOCK PERMITS & LUATER FRONT PROPERTIES!
DEVELOPMENTS TO KEEP IT THAT WAY. HOWRICK, I WILLIE LIKE TO
SEE IMPROVEMENTS TO PECENTLY ADDED BOAT RAMPS. SIME ADDED
PETENTIY ARE CORAVER + I WOULD LIKE TO SEE MORE PAVEMENT.
What about Bull Shoals Lake is most important to you? What is the least important to you?
ME. KEEPING FISH STOCKING PROLERANS IS ALSO INDUCTANT.
EXISTING FACILITIES)
What changes, if any, would you like to see at the lake? I WOULD LIKE TO SIJE MOITE PID OF TRAMPS PONGO. I WOULD ASSO LIKE TOSEE MORE SPECIES STOCKED IN THE LAKE, SIYLY AS STRIPHYES ON HYBRIOS.
Additional comments on the Master Plan Revision or about issues that should be studied: WE SHOUD STUDY ADMIT APPING OTHER FISH-SPECIES IN THE LAKE TO MAKE SURE WE PROTECT THE BASS & WOLLEYE POPULATIONS.
Comments may be submitted via mail, email, fax or the project website with attention to: Dana Coburn, Chief, Environmental Branch, Planning and Environmental, USACE, Little Rock District, P.O. Box 867, Little Rock, AR 72203. Fax: (501) 324-5605, Email: CESWL BSMasterPlan@usace.army.mil
Website: http://go.usa.gov/5hGF
Written comments must be postmarked, e-mailed, faxed, or otherwise submitted by September 30, 2014.

(optional)

Bull Shoals Master Plan Revision

Privacy Act of 1974, 5 U.S.C. § 552a(b)

How would you like to see Bull Shoals Lake in 20 years?

There have not been many changes in the past 50+ years as far as I can tell. Growth in this area has been slow which has allowed the lake to remain healthy...a good thing!

The health of the lake should stay a top priority.

I would love to see some controls placed on noise levels, as well as size of motors allowed. Fishing tournaments are great money-makers for this area. However, before this activity grows and creates a nuisance, some limits should be set that will protect permanent residents, as well as maintain safe and friendly boating conditions.

Concerns for boats bringing harmful invasive species into our lake might make it beneficial to install, at major launch sites, some way for boats to be cleaned before entering the lake. Pressurized water? Chemical sprays?

Are water usage plans already on the books? Does the Corps have long term plans in place for sharing water with towns? Are the locations for accessing water for towns already mapped? Are safeguards in place to monitor water quality that is entering Lake Bull Shoals, both from up stream lakes and from local streams? If not, this must be a part of a long term plan.

Improvements wanted.....

There are swim areas near Bull Shoals and Lakeview, but for people who live west and north of the Jimmy Creek Access, there are no improved swimming areas. Some improvements, that would be beneficial to the public, would be parking, public docks, port-a-pottys that are well serviced, and picnic tables with shade at boat launch areas and at primitive lake access points. Campgrounds would not be necessary.

Mainly, I am thinking about the boat launch at Jimmy Creek, off MC 8050 and the launch area at Yokum Bend, both of which serve as swimming areas where families, often with small children, come.

Improved Technology....

Along with fishing, interest in hiking and kayaking are growing. A user-friendly website with information for "dummies" on real time water levels on the White River, at successive launch and take out points, would be useful.

Clearer maps showing locations for launch and take out for kayaks, as well as info on miles and time from one point to another and photos of the launch and take out spots, would help newcomers feel more confident about recognizing the desired <u>take out</u> location as they float down river, a major safety concern for persons in a boat with no motor!

For people with boat docks, there is info on lake level changes, but putting in some kind of automatic computerized system to "text" or email daily lake levels to the dock owners would be useful.

As for hiking....

We have many beautiful places where old roads are already in place, but not maintained. Those areas could be improved with small parking areas and maintained hiking trails.

Horse trails along the edges of the lake would also be great.

Improved roads to lake access points, especially in Marion County, are badly needed.

I realize that much of what I have written would not be part of a Master Plan Revision, but maybe you can file my comments away under a proper heading of "hopes" for the future.

Current designation of high use, vs. future designations.....

The peninsula that juts out into the water opposite Bull Shoals boat dock was shown on the map to be designated high use. That area is next to Thunder Ridge Ranch, an area that has stayed undeveloped since 1963, when land was bought by the family. The old CCC road that

must be used to access the Corp land at the end of this peninsula is not well maintained or improved, so getting to the end of this peninsula would not be easy. High use is quite unlikely unless MC 8060 and MC 8088 both are vastly improved. Also, current family members are continuing to support limited access to their property, no subdividing, and only minimal hunting for trophy size deer. So, leaving this adjoining Corps land natural and undeveloped would be a better designation.

That said, the Corps chose to close off access to their portion of the CCC road, which was a public road and was ruled as such when the Garrisons tried to gate their portion of this peninsula off. No longer can anyone get onto the Corps property other than by foot. I'm not at all sure this was legal. I know I miss being able to reach the water at the end of that peninsula, as I was once able to do. What was once a county road can no longer have any maintenance, so an access that was already well built has been left to grow back into it's natural state. I think this was an error in long term planning judgement and should be revisited.



Please use this form to respond to the following three questions that will be asked in this workshop. You may also use this form to provide additional comments about how you would like to see the Bull Shoals Lake Master Plan revised or on the issues that should be studied before a decision is made on Master Plan revisions.

Feel free to take an extra form and send it back by September 30, 2014, to USACE at the addresses below.

			- 3
Privacy Act of	1974, 5 l	J.S.C. § 552a(b)

How would yo	u like to see Bu	II Shoals Lake	in 20 years?	Not	too much	development see more
poaters		lake				
What about B	ull Shoals Lake i	is most impor	tant to you?	What is the l	east importan	at to you?
teast:						
						, , ,
What changes	, if any, would y	you like to se	e at the lake?	More	private	e boat doeks
Additional cor	nments on the I	Master Plan R		out issues th		
Additional cor	nments on the l	Master Plan R	evision or ab	out issues th	at should be s O Catell ease Kee	studied:
Additional cor	Privacy Act of DENSIT JULY 1, Ke or may be submitted to 1 Branch, Planning a	Master Plan R OFOX 10 Ac 1974, 5 U.S.C. § 552a(b) 1974, 5 U.S.C. § 552a(b) Via mail, email, fa	Army (ty Zone ax or the project tal, USACE, Little	cout issues the lake	at should be s 10 Cately 10 Cat	studied:
Additional cor	Privacy Act of DENSIT JULY 1, Ke or may be submitted to 1 Branch, Planning a	Master Plan R 0 8 0 X . 10 Ac 1974, 5 U.S.C. § 552a(b) 1974, 5 U.S.C. § 552a(b) 1974, 6 U.S.C. § 552a(b)	Army (ty Zone ax or the project tal, USACE, Little	cout issues the lake	at should be s 10 Cately 10 Cat	studied:
Additional cor	Privacy Act of DENSIT JULY 1, Ke or may be submitted to 1 Branch, Planning a	Master Plan R OFOX . 10 Ar 1974, 5U.S.C. \$ 552a(6) V. When via mail, email, for and Environment 1) 324-5605, Ema Website	Army (Ty Zone) ax or the project tal, USACE, Little ail: CESWL-BSMa e: http://go.usa.s	t website with at PasterPlan@usace	at should be s 10 Cately 10 Cat	Studied: Be SMP 2016 H dock. Coburn, Chief, e Rock, AR 72203.
Additional cor	Privacy Act of Privacy Act of DENSIT LL L'ILE OF may be submitted to Branch, Planning a Fax: (501	Master Plan R OFOX . 10 Ar 1974, 5U.S.C. \$ 552a(6) V. When via mail, email, for and Environment 1) 324-5605, Ema Website	Army (Ty Zone) ax or the project tal, USACE, Little ail: CESWL-BSMa e: http://go.usa.s	t website with at PasterPlan@usace	at should be s 10 Cately 10 Cat	Coburn, Chief, e Rock, AR 72203.



Please use this form to respond to the following three questions that will be asked in this workshop. You may also use this form to provide additional comments about how you would like to see the Bull Shoals Lake Master Plan revised or on the issues that should be studied before a decision is made on Master Plan revisions.

Feel free to take an extra form and send it back by September 30, 2014, to USACE at the addresses below.

Privacy	Act of	1974.	5 U.S.	C. §	552a(b)
		,				

How would yo		Bull Shoals Lak	e in 20 years	T			-
Thor	Coo M	done on	mento	ent			-
¥00	2 SOLATO	natul	ial	,			
mi	he non	ters she	reld use	the la	ke		
What about B		e is most impo	rtant to you?	Wate	east importan	t to you?	-
							(1)
Nhat changes	i. if any, would	d vou like to se	e at the lake	More	private	boat &	loci
What changes	, if any, would	d you like to se	e at the lake	More	private	boat a	locs
What changes	s, if any, would	d you like to se	e at the lake	More	private	boat s	loc.
What changes	s, if any, would	d you like to se	e at the lake?	More	private	boat o	loci
Additional cor	nments on the	e Master Plan F	Revision or ab	out issues th	at should be s		loc. - - -
	mments on the	e Master Plan F	Revision or ab	out issues the	at should be s		
Additional cor	nments on the nily has Privacy	Master Plan F Approx Act of 1974	Revision or ab	out issues the second s	at should be s		loc.
Additional cor	nments on the nily has Privacy	e Master Plan F	Revision or ab	out issues the	at should be s		loc.
Additional cor	nments on the nily has Privacy	Master Plan F Approx Act of 1974	Revision or ab	out issues the second s	at should be s ake L		loc.
Additional cor Mu fan It at We wo	mments on the pily has Privacy Low Den Like may be submitted I Branch, Planning	Master Plan F Approx Act of 1974	Revision or about 10 across, 5 U.S.C. Rem All external across a contract a contract across a contract a contract across a contract across a contract a cont	out issues the 552a(b) Section of the formal website with at Rock District, P	at should be so when I have the a private tention to: Dana o. Box 867, Little	ctudied: protest of lease Ke SMP 30 Logat d Coburn, Chief,	loc.
Additional cor Mu fan Mu fan We wo	mments on the pily has Privacy Low Den Like may be submitted I Branch, Planning	Act of 1974 Act of 1974 Sify W d via mail, email, f g and Environmen 01) 324-5605, Email	Revision or about 10 across, 5 U.S.C. Rem All external across a contract a contract across a contract a contract across a contract across a contract a cont	out issues the state of the sterPlan@usace	at should be so when I have the a private tention to: Dana o. Box 867, Little	ctudied: protest of lease Ke SMP 30 Logat d Coburn, Chief,	lac.
Additional cor Mu tan We wo Comments Environmenta	mments on the pily has Privacy Low Den like may be submitted I Branch, Planning Fax: (50	Act of 1974 Act of 1974 Sify W d via mail, email, f g and Environmen 01) 324-5605, Email	Revision or ab 10 acco 5 U.S.C. Rem. Al external control ax or the project tal, USACE, Little ail: CESWL-BSMa e: http://go.usa.g	out issues the 2 on the 552a(b) 1552a(b) 166 website with at Rock District, PaterPlan@usaces	at should be so when I have I	coburn, Chief, e Rock, AR 72203.	loc.
Additional cor Mu + an We wo Comments Environmenta	mments on the pily has Privacy Low Den like may be submitted I Branch, Planning Fax: (50	Act of 1974 Act of	Revision or ab 10 acco 5 U.S.C. Rem. Al external control ax or the project tal, USACE, Little ail: CESWL-BSMa e: http://go.usa.g	out issues the 2 on the 552a(b) 1552a(b) 166 website with at Rock District, PaterPlan@usaces	at should be so when I have I	Coburn, Chief, e Rock, AR 72203.	loc.



Please use this form to respond to the following three questions that will be asked in this workshop. You may also use this form to provide additional comments about how you would like to see the Bull Shoals Lake Master Plan revised or on the issues that should be studied before a decision is made on Master Plan revisions.

Feel free to take an extra form and send it back by September 30, 2014, to USACE at the addresses below.

Privacy Act of 1974, 5 U.S.C. § 552a(b)
HOW would you like to see Bull Shoals Lake in 20 years? I HOPE THE LAKE AND SHORELINE REMAINS AS WILD AND NATURALLY RUGGED WITH ITS WATER AS CLEAR + CLEAN OR CLEANER. THAN TODAY.
What about Bull Shoals Lake is most important to you? What is the least important to you?
SHORELINE DEVELPMENT - LEAST IMPORTANT
What changes, if any, would you like to see at the lake? <u>Maentain Low Deusiry</u>
dditional comments on the Master Plan Revision or about issues that should be studied: FISIT + GAME MONITORING ALONG WITH POLUTION SOURCES FOUND METHODS TO CONTROL OR ELIMINATE SAME FORMULATION
Comments may be submitted via mail, email, fax or the project website with attention to: Dana Coburn, Chief, Environmental Branch, Planning and Environmental, USACE, Little Rock District, P.O. Box 867, Little Rock, AR 72203. Fax: (501) 324-5605, Email: CESWL-BSMasterPlan@usace.army.mil

Website: http://go.usa.gov/5hGF
Written comments must be postmarked, e-mailed, faxed, or otherwise submitted by September 30, 2014.

41 - 50

51 - 64

65 and older

Age

(optional)

18 - 29

30 - 40



Please use this form to respond to the following three questions that will be asked in this workshop. You may also use this form to provide additional comments about how you would like to see the Bull Shoals Lake Master Plan revised or on the issues that should be studied before a decision is made on Master Plan revisions.

Feel free to take an extra form and send it back by September 30, 2014, to USACE at the addresses below.

Your Name/Organization:
Address:
E-mail: Phone:
How would you like to see Bull Shoals Lake in 20 years? No more boats. Leave number of slips as is. Keep land surrounding lab natural. Add sewer hook ups to campgrounds.
natural. Add bewel nook upb to campgrounds.
What about Bull Shoals Lake is most important to you? What is the least important to you?
Most important: quietness, serenity, wildlife, natural/ undeveloped land surrounding lake. Low amount of boats unlike Table Rock. Depth of lake.
Least important: minimum flow.
What changes, if any, would you like to see at the lake?
Stop additional boat slips and water supply intakes.
Additional comments on the Master Plan Revision or about issues that should be studied:
Comments may be submitted via mail, email, fax or the project website with attention to: Dana Coburn, Chief, Environmental Branch, Planning and Environmental, USACE, Little Rock District, P.O. Box 867, Little Rock, AR 72203 Fax: (501) 324-5605, Email: CESWL-BSMasterPlan@usace.army.mil
Website: http://go.usa.gov/5hGF

Age (optional)

18 - 29

30 - 40

41 – 50

Written comments must be postmarked, e-mailed, faxed, or otherwise submitted by September 30, 2014.

51 – 64

65 and older



Please use this form to respond to the following three questions that will be asked in this workshop. You may also use this form to provide additional comments about how you would like to see the Bull Shoals Lake Master Plan revised or on the issues that should be studied before a decision is made on Master Plan revisions.

Feel free to take an extra form and send it back by September 30, 2014, to USACE at the addresses below.

Privac	y Act o	f 1974	l, 5 U.	S.C.§	552a(b)
How would yo	ou like to see B	ull Shoals Lak	ce in 20 years	. NO	CHANGE	
What about Bu	ull Shoals Lake	is most impo	ortant to you?	What is the l	east importar	nt to you?
What changes CRSCK ARSA	FARK OR LOU	you like to se	GNUIR	PECRED	IDC SEN	MUSIC
Additional con	nments on the	Master Plan I	Revision or al	oout issues th	at should be s	tudied:
Environmental	may be submitted Branch, Planning Fax: (503	and Environmen L) 324-5605, Ema Website	tal, USACE, Little ail: <u>CESWL-BSMa</u> a: http://go.usa.	e Rock District, P. asterPlan@usace gov/5hGF	O. Box 867, Little .army.mil	Rock, AR 72203.
Age (optional)	18 – 29	30 - 40	41 – 50	51 – 64	65 and older	

 From:
 CESWL-PA SWL

 To:
 CESWL-BS Master Plan

Subject: FW: [EXTERNAL] Little Rock District Contact Form: Att, Dana Coburn / BS Master Plan Revision coments

(UNCLASSIFIED)

Date: Thursday, September 25, 2014 8:40:13 AM

Classification: UNCLASSIFIED

Caveats: NONE

This message regarding the BSMP was sent to the PAO inbox. See Below

----Original Message-----

From: noreply@dma.mil [mailto:noreply@dma.mil] Sent: Wednesday, September 24, 2014 3:24 PM To: CESWL-PA SWL; dburrows@filmfarms.com

Subject: [EXTERNAL] Little Rock District Contact Form: Att, Dana Coburn / BS Master Plan Revision

coments

This message was sent from the Little Rock District website.

Privacy Act of 1974, 5 U.S.C. § 552a(b)

Response requested: Yes

Message:

Hello,

My name is Not below the mouth of Bull Shoals. Our property is frontaged by roughly 138 acres of Army Corp of Engineers land which is currently classified as "Limited Use".

The addresses of my home and property are:



and



Regarding the revised Master Plan, I would very much like to see the 138 acres of Army Corp land fronting my property reclassified as " Environmentally Sensitive". It is quite a wide swath of low land that used to be good for growing hay but since the 5' elevation in water level a few years ago it's no longer fit for much besides wildlife habitat.

Thank you for your consideration.

Regards,

Classification: UNCLASSIFIED

Caveats: NONE



Please use this form to respond to the following three questions that will be asked in this workshop. You may also use this form to provide additional comments about how you would like to see the Bull Shoals Lake Master Plan revised or on the issues that should be studied before a decision is made on Master Plan revisions.

Feel free to take an extra form and send it back by September 30, 2014, to USACE at the addresses below.

How would yo	u like to see Bu	ıll Shoals Lake	e in 20 years:	· Very	much like it i
now.	20 not u a bunc	h of big	See it of	get over	rupping around
What about Be Our pr Plus to	he view i	is most impor at dock ve have	tant to you? Ond you Overlook	What is the leath permitting the le	east important to you?
no wak	, if any, would உ ப்பிர்த்த சிர்த் நடித்	outs/de	Singer	s and	ler placing Coves that
Am uni	ertain wh	oat the	PURPOSE	of a re	nt should be studied:
revision	on does n	of chang	e anyth	ring suk	d hope any startically
Environmental	Branch, Planning a Fax: (501	and Environment .) 324-5605, Ema Website:	al, USACE, Little il: <u>CESWL-BSMa</u> : http://go.usa.g	Rock District, P. sterPlan@usace ov/5hGF	
Age (optional)	18 – 29	30 – 40	41 – 50	51 – 64	65 and older



Please use this form to respond to the following three questions that will be asked in this workshop. You may also use this form to provide additional comments about how you would like to see the Bull Shoals Lake Master Plan revised or on the issues that should be studied before a decision is made on Master Plan revisions.

Feel free to take an extra form and send it back by September 30, 2014, to USACE at the addresses below.

E-mail:			Phone:		
	ou like to see Bu	III Shoals Lak	e in 20 years	y Used	for low density
Most im	portant: av	a lably for	- Dublic i ercialize	ecreation d	east important to you? with low density. or any development
What changes	s, if any, would	you like to se	e at the lake	?	
Additional cor	mments on the I	Master Plan R	Revision or al	out issues th	at should be studied:
	Branch, Planning a	and Environmen) 324-5605, Ema	tal, USACE, Little	e Rock District, P. asterPlan@usace	tention to: Dana Coburn, Chief, O. Box 867, Little Rock, AR 72203.
Written	comments must be			Contract the second	itted by September 30, 2014.
Age (optional)	18-29	30-40	41-50	51-64	65 and older

From:
To:

Privacy Act of 1974, 5 U.S.

CESWL-BS Master Plan

Date: Thursday, September 11, 2014 12:06:06 PM

I would like for you to leave the lake just as it is. nice and peaceful and not over crowed

Please use this form to respond to the following three questions that will be asked in this workshop. You may also use this form to provide additional comments about how you would like to see the Bull Shoals Lake Master Plan revised or on the issues that should be studied before a decision is made on Master Plan revisions.

Feel free to take an extra form and send it back by September 30, 2014, to USACE at the addresses below.

US Army Corps of Engineers % Utlle Rock District

Your Name/Organization:

Privacy Act of 1974, 5 U.S.C. § 552a(b)

Privacy Act of 1974, 5 U.S.C. § 552a(b)

Privacy Act of 1974, 5 U.S.C. § 552a(b)

How would you like to see Bull Shoals Lake in 20 years?

Just the way it is now. Clean water, not covered with boats making waves that erode our shorelines. More boats and boat traffic means more pollution into the lake.

We also do not need any more commercial property. No large hotels who flood the lake with summer people who do not know how to treat the lake. They don't know any better than to zip past our boat docks throwing large wakes causing the docks to shift and shake and strain at their moorings. We do not need any more summer traffic of people who throw their trash into the lake and have no respect for it.

What about Bull Shoals Lake is most important to you? What is the least important to you?

I never have to think about the water being clean and jump in for a swim any time I feel like doing so.

What changes, if any, would you like to see at the lake? I would like to see more "Designated No-Wake" zones established. We should have more "Fish and Wildlife Sanctuary" areas and less participation areas for the local government agencies. We should establish more "Low Density Recreation" land and prevent further commercial areas.

Additional comments on the Master Plan Revision or about issues that should be studied:

When I first visited the lake 16 years ago I thought it was the most wonderful place I had ever seen. It reminded me of my summers as a kid when the family would visit Lake Whitney or Lake Possum Kingdom in Texas. How open and inviting they were and how nice to get into your boat and hardly ever see anyone else around as you fished the day out.

With the world population growing the way it is we may never have another place like this to enjoy. Let's keep it just the way it is for our great grand kids to enjoy. It took me five years to find and purchase my little piece of heaven and I like it just like it is.

Comments may be submitted via mail, email, fax or the project website with attention to: Dana Coburn, Chief, Environmental Branch, Planning and Environmental, USACE, Little Rock District, P.O. Box 867, Little Rock, AR 72203.

Fax: (501) 324-5605, Email: CESWL-BSMasterPlan@usace.army.mil

Website: http://go.usa.gov/5hGF

Written comments must be postmarked, e-mailed, faxed, or otherwise submitted by September 30, 2014.



Please use this form to respond to the following three questions that will be asked in this workshop. You may also use this form to provide additional comments about how you would like to see the Bull Shoals Lake Master Plan revised or on the issues that should be studied before a decision is made on Master Plan revisions.

Feel free to take an extra form and send it back by September 30, 2014, to USACE at the addresses below.

How would yo	u like to see Bu	II Shoals Lake	e in 20 years?	Same a	is now	
			<u> </u>			
What about Ri	ıll Shoals I ake	is most impoi	rtant to you?	What is the le	east important to you? _	
		_			+ Oute, Access To	2
1060 7/2	uch Path +	Marta al	Anade	c y react	- was regnered	
Lake Inter	uch july	7, a. n. a. n. c. q	11/203-			
What changes	, if any, would y	you like to se	e at the lake?	More hon	Tramps To ProTec	7
Shore Inc	of lake, Mo.	re boat 57	orabe on 1	ake, CAHA	W RESERTS on OTHER	
TO Allow BO	AT STORAGE V	When Mari	na's are	TOU FAY AU	(AY.)	
Additional con	nments on the I	Master Plan R	evision or ab	out issues tha	at should be studied:	
					ned Areas. As WA	
	al MASTER A		17.			
W. 14 776.11	al Mariez F	72.71.				
	Branch, Planning a	and Environment	tal, USACE, Little		ention to: Dana Coburn, Chie O. Box 867, Little Rock, AR 72 army.mil	
		Website	: http://go.usa.g	ov/5hGF		
Written co	omments must be	postmarked, e-m	nailed, faxed, or	otherwise submi	tted by September 30, 2014.	
Age	18 – 29	30 – 40	41 – 50	51 – 64	65 and older	
Age (optional)	10-29	30-40	41=30	A	OS and older	
(optional)	\bigcirc	\bigcirc	\bigcirc		\bigcirc	



Please use this form to respond to the following three questions that will be asked in this workshop. You may also use this form to provide additional comments about how you would like to see the Bull Shoals Lake Master Plan revised or on the issues that should be studied before a decision is made on Master Plan revisions.

Feel free to take an extra form and send it back by September 30, 2014, to USACE at the addresses below.

This is	5 today. 11	I lake of	1	1	r commercia	alized
	0 1)000,011,7 67	1911 18 0	10 .10110	anung ar	243	
* ****						
	ull Shoals Lake is a	/ /				you?
water 6	xualify and	natural	Deauty	are ver	y importan	+
Commercia	lization not	gs imp	portant			
						70 - 10 - 10 - 10 - 10
					2 (-	1
What changes	if any, would you	like to see	at the lake?	Fried	a Packs a.	1
	y is diryy abouted you		ac are lane:	UX13111	4 ICINS UN	
access p	1		d mainte		J 101/13 01	
access p	1		1		<u> </u>	
	piats Kept	open an	nd mainta	ained		
	1	open an	nd mainta	ained		ied:
	piats Kept	open an	nd mainta	ained		ied:
	piats Kept	open an	nd mainta	ained		ied:
	piats Kept	open an	nd mainta	ained		ied:
	piats Kept	open an	nd mainta	ained		ied:
	mments on the Ma	ster Plan Re	evision or ab	out issues th	at should be stud	
Additional cor	may be submitted via r	ster Plan Re	evision or ab	out issues the	at should be stud	urn, Chief,
dditional cor	may be submitted via r	ster Plan Re	evision or ab	out issues th	at should be stud	urn, Chief,
dditional cor	may be submitted via r	ster Plan Remail, fax Environmenta 24-5605, Email	evision or ab	website with at Rock District, P. sterPlan@usace	at should be stud	urn, Chief,
Comments Environmenta	may be submitted via r	mail, email, fax Environmenta 24-5605, Email	c or the project lt. USACE, Little http://go.usa.g	website with at Rock District, PasterPlan@usace	at should be stud tention to: Dana Cobu .O. Box 867, Little Roc .army.mil	urn, Chief, ck, AR 7220
Comments Environmenta	may be submitted via relation Branch, Planning and Fax: (501) 32	mail, email, fax Environmenta 24-5605, Email	c or the project lt. USACE, Little http://go.usa.g	website with at Rock District, PasterPlan@usace	at should be stud tention to: Dana Cobu .O. Box 867, Little Roc .army.mil	urn, Chief, ck, AR 7220
Additional cor Comments Environmenta	may be submitted via r Branch, Planning and Fax: (501) 32	mail, email, fax Environmenta 24-5605, Email	c or the project lt. USACE, Little http://go.usa.g	website with at Rock District, PasterPlan@usace	at should be stud tention to: Dana Cobu .O. Box 867, Little Roc .army.mil	urn, Chief, ck, AR 7220



Please use this form to respond to the following three questions that will be asked in this workshop. You may also use this form to provide additional comments about how you would like to see the Bull Shoals Lake Master Plan revised or on the issues that should be studied before a decision is made on Master Plan revisions.

Feel free to take an extra form and send it back by September 30, 2014, to USACE at the addresses below.

How would y CLEAN!	ou like to see Bu			from the lo	ch like it is righ	t now,
CCCIIIO :	NOT a	0	E3 1121012	110m 4re 10	CICE .	
				· - -		
	Bull Shoals Lake tant - to keep		- 1	What is the I	east important to yo	ou?
least un	portant,					
to 5-e-	e more play	de bull	around 4	re lake	4	
What change	es, if any, would	you like to se	e at the lake	2 would	like to see the	Corps be
more acce	easible to 44	2 public.	Everything	is such a k	ong sectret. Make	es me that
a political	group. they	should w	orle more	with the	Beophe Than	ley are not against the
Additional co					at should be studied	
understan		1			to everyone.	
What Bu	+ Where seem			when it can		again-
	- esk for s				ers so we can	anges
In forme	de de	scor up fo	toman	new sect	as so we con	Stay
	s may be submitted v	via mail, email, f	ax or the project	t website with at	tention to: Dana Coburn	, Chief,
Environment	_				O. Box 867, Little Rock,	AR 72203.
	Fax: (501			sterPlan@usace	<u>.army.mil</u>	
122 ***			: http://go.usa.g			204.4
Written	comments must be p	oostmarked, e-n	nailed, faxed, or	otherwise subm	itted by September 30, 2	2014.
Age	18 – 29	30 – 40	41 – 50	51 – 64	65 and older	
(optional)						



Please use this form to respond to the following three questions that will be asked in this workshop. You may also use this form to provide additional comments about how you would like to see the Bull Shoals Lake Master Plan revised or on the issues that should be studied before a decision is made on Master Plan revisions.

Feel free to take an extra form and send it back by September 30, 2014, to USACE at the addresses below.

i .						
	ou like to see Bu			No las	rge Olveh	opmen 13
	330016	7 05(11100	Mourore		

What about B	Sull Shoals Lake	is most impo	rtant to you? Lean Way	What is the I	east important t	_

What change	s, if any, would	you like to se	ee at the lake	more	private	Don'T do
						P. 1. /a. ca
Additional co	mments on the l	Privacy A	Act of 1974	, 5 U.S.C.	at should be stu § 552a(b)	ned: prease
	And Tome					
Comments	may be submitted y	via mail. email. 1	fax or the project	website with at	tention to: Dana Col	ourn, Chief,
	ıl Branch, Planning a	and Environmen		Rock District, P.	O. Box 867, Little Ro	
	•	•	e: http://go.usa.g			
Written o	comments must be p	oostmarked, e-r	nailed, faxed, or	otherwise subm	itted by September	30, 2014.
Age	18-29	30 – 40	41 – 50	51 – 64	65 and older	
(optional)	\bigcirc		\bigcirc	\bigcirc	\bigcirc	



Please use this form to respond to the following three questions that will be asked in this workshop. You may also use this form to provide additional comments about how you would like to see the Bull Shoals Lake Master Plan revised or on the issues that should be studied before a decision is made on Master Plan revisions.

Feel free to take an extra form and send it back by September 30, 2014, to USACE at the addresses below.

Priva	cy Act	of 19	74, 5	U.S.C	5. § 552a(b)
How would yo	ou like to see Br	ull Shoals Lak	te in 20 years	No fai	ge derelopmen B
	ull Shoals Lake				east important to you?
What changes	s, if any, would	you like to se	ee at the lake	more	private boot o
Additional con	nments on the land at 1				at should be studied: please 552a(b) n Low Dens
	Branch, Planning	and Environmen L) 324-5605, Em		Rock District, P. sterPlan@usace	tention to: Dana Coburn, Chief, O. Box 867, Little Rock, AR 72203.
Written c	omments must be				itted by September 30, 2014.
Age (optional)	18-29	30 – 40	41-50	51-64	65 and older



Please use this form to respond to the following three questions that will be asked in this workshop. You may also use this form to provide additional comments about how you would like to see the Bull Shoals Lake Master Plan revised or on the issues that should be studied before a decision is made on Master Plan revisions.

be studied before	e a decision is made on	Master Plan revis	sions.			
Feel free to take	an extra form and send	l it back by Septer	mber 30, 2014, to	USACE at the addr	esses below	Fals. Gal.
Drive	201/ A O	t of 1	071	FILE	2	EE90/
PIVE	acy Act	lOII	9/4,	$\mathbf{S} \cup \mathcal{S}$	5.U. <u>S</u>	222a(
	•		•			`
				T1 1	: Va La ca	aut as
How would	you like to see Bu	III Shoals Lak	e in 20 years		ike to se	
	fishery i	W DAGGE	a, espe	CIALLY	Walleye	•
110101	THE to SP	M MAH Q	TWINKING IN	flow k	ent to a v	MILMINIM
becau	se our bu	LINDESC	- Attain	Clake a	ann wi an	Lant-Lan
occau	se our ou	3146330	2 010 1001	y lane a	- C THE YOU	14 KI 100.
				70.		
What about	Bull Shoals Lake	is most impo	rtant to you?	What is the	east important	to you?
	ved here					
Was Tu	e wost pr				-INA IU TU	e USA,
and syl	ill have go	on acces	s and c	ockage.		
Tmak	e a good p	ant of v	WIND NA	as a fi	slains auis	12024
dock w	noving ser	VICP.	Ky (1010)	20 4 11	July gare	16 crad
				TC. 11	1 1 1	بران بران
What change	es, if any, would	you like to se	e at the lake	1 1981	halil kan	lensity
VECTER	HON COULD	CALK - BY COMPANY	nea up a		1	pa 9000
pristin	e waters			T-11 MP	W L	1 1 .
we wou	ria like Two	obborn	unity to	bull4 a k	DOAT GOCK	bordering
Additional co	omments on the	Master Plan I	Tuナイス、 Revision or ab	out issues th	at should be st	udied:
	uld like to				recreation	
we KN	ow it is th	le temp	orary in	te usive	- use the	
	neutly so		outsto	indinac	noitibna	of the lake
we do	11 11	A	ull shoa			le Rock on
Lake of	- the Ozan					
Comment	s may be submitted	via mail, email, f	ax or the project	website with at	tention to: Dana C	oburn, Chief.
	tal Branch, Planning a					
	Fax: (501) 324-5605, Em	ail: CESWL-BSMa	isterPlan@usace	.army.mil	
		Website	e: http://go.usa.g	gov/5hGF		
Written	comments must be	postmarked, e-r	mailed, faxed, or	otherwise subm	itted by Septembe	r 30, 2014.
Age	18 - 29	30 - 40	41-50	51 - 64	65 and older	

(optional)



Please use this form to respond to the following three questions that will be asked in this workshop. You may also use this j in to provide additional comments about how you would like to see the Bull Shoals Lake Master Plan revised or on the issues that in all be studied before a decision is made on Master Plan revisions.

Feel free to take an extra form and send it back by September 30, 2014, to USACE at the addresses below.

10 5	I feel Alot of the compland no
What about B	Bull Shoals Lake is most important to you? What is the least important to you?
The M	rest is the Fishing & Evenss
-	
What changes	s, if any, would you like to see at the lake? I would like the
	The state of the s
SAAP	Creek cove EAST side to be REE
FRAT	Environmentally sensitive to vegetitive
Fenn	Environmentally sensitive to vegetitive
	Environmentally sensitive to vegetitive
Additional cor	Environmentally Sensitive to Wegathitive a
Additional con	mments on the Master Plan Revision or about issues that should be studied: 1 that that borden 9200 feet of lake
Additional con	mments on the Master Plan Revision or about issues that should be studied: 1 that that borden 9200 feet of lake
Additional con	mments on the Master Plan Revision or about issues that should be studied: It felson I have found that this is 4 John because of An old Foundation located of a the thing is 4 John the that this is 4 John the that this is 4 John the that this is 4 John the the thing is 4 John the the things is 4 John the the things is 4 John the the the things is 4 John the things is 4 John the the things is 4 John the the things is 4 John the
Additional con I OWA The OX ARCA IS I clean 2 I was	mments on the Master Plan Revision or about issues that should be studied: It of that borden 9200 feet of lake It felson I have found that this is 4 son because of an old foundation located of a pthe tank A dobeis At the lake Armad ald like to be Alle to Figh the bank in a Small
Additional con I OWA The OX AREA IS I Clean 2 I was Comments	mments on the Master Plan Revision or about issues that should be studied: It of that borden 9200 feet of lake It felson I have found that this is 4500 feet of a felson because of an old foundation lowated op a The track A debeis At the lake Animal and like to be Able to Figh the hark in +5 mail may be submitted via mail, email, fax or the project website with attention to: Dana Coburn, Cl
Additional con I OWA The OX AREA IS I Clean 2 I was Comments	mments on the Master Plan Revision or about issues that should be studied: It of that borden 9200 feet of lake It felson I have found that this is 4 son because of an old foundation located of a pthe tank A dobeis At the lake Armad ald like to be Alle to Figh the bank in a Small
Additional con I OWA The OX AREA is I clean 2 I was Comments	mments on the Master Plan Revision or about issues that should be studied: It of that borden 9200 feet of lake It fleds of I have found that this is 4500 Secure of an old foundation lowated of a feet of the lake that the It have found that the lake Advantage of the lake the lake It for the lake It is 4500 and lake the lake in 4500 and lake the lake the lake in 4500 and lake the lake the lake in 4500 and lake the lake
Additional con Town The or And is Comments Environmenta	mments on the Master Plan Revision or about issues that should be studied: It and that borders 9200 feet of lake It Person I have found that this is 4 tel Secrete of An eld foundations located op a of the true of An eld foundations located op a of the true of An eld foundations located op a of the true of An eld foundations located op a of the true of An eld foundations located op a of the true of An eld foundations located op a of the true of Alle to Fish the bask is a 5 mall may be submitted via mail, email, fax or the project website with attention to: Dana Coburn, Cl il Branch, Planning and Environmental, USACE, Little Rock District, P.O. Box 867, Little Rock, AR Fax: (501) 324-5605, Email: CESWL-BSMasterPlan@usace.army.mil Website: http://go.usa.gov/5hGF
Additional con Town The or And is Comments Environmenta	mments on the Master Plan Revision or about issues that should be studied: It of that borden 9200 feet of lake It fleds of I have found that this is 4500 Secure of an old foundation lowated of a feet of the lake that the It have found that the lake Advantage of the lake the lake It for the lake It is 4500 and lake the lake in 4500 and lake the lake the lake in 4500 and lake the lake the lake in 4500 and lake the lake
Additional con Town The or And is Comments Environmenta	mments on the Master Plan Revision or about issues that should be studied: It and that borders 9200 feet of lake It Person I have found that this is 4 tel Secrete of An eld foundations located op a of the true of An eld foundations located op a of the true of An eld foundations located op a of the true of An eld foundations located op a of the true of An eld foundations located op a of the true of An eld foundations located op a of the true of Alle to Fish the bask is a 5 mall may be submitted via mail, email, fax or the project website with attention to: Dana Coburn, Cl il Branch, Planning and Environmental, USACE, Little Rock District, P.O. Box 867, Little Rock, AR Fax: (501) 324-5605, Email: CESWL-BSMasterPlan@usace.army.mil Website: http://go.usa.gov/5hGF
Additional con I OWA The OX Ance in I clean 2 I was Comments Environmenta	mments on the Master Plan Revision or about issues that should be studied: I'm of that borden 9200 feet of lake The Deffort I have found that this is 4500 Because of An old foundation located of a the thing of the thing of the thing of the lake things of the thing of the lake things of the project website with attention to: Dana Coburn, Cl. Branch, Planning and Environmental, USACE, Little Rock District, P.O. Box 867, Little Rock, AR Fax: (501) 324-5605, Email: CESWL-BSMasterPlan@usace.army.mil Website: http://go.usa.gov/5hGF comments must be postmarked, e-mailed, faxed, or otherwise submitted by September 30, 201



Please use this form to respond to the following three questions that will be asked in this workshop. You may also use this form to provide additional comments about how you would like to see the Bull Shoals Lake Master Plan revised or on the issues that should be studied before a decision is made on Master Plan revisions.

Feel free to take an extra form and send it back by September 30, 2014, to USACE at the addresses below.

	-				
Privacy	Act of	1974,	5 U.S.	.C. §	552a(b)

- American	INTAI	SEC	AS 15	AND) 1011	POVED	IN 1	CURP	FEAN 1	
HIGH	DENS	ITY	AREAS	, (Z)		ER BOI	AT DE	OCK	RES	TRICTIONS
FOR		ENCE	5 P68	UETING	- 11	MOTE	USA	4GR	OF	THE
LAKE										
What about I	RECRE	ATION)				ne least	importa	ant to	you?
(2)	LAND	DENEL	ofmen -	T - R6	ESIDEA	TIAL				
What change	e if any	would v	ou like to	coo at th	a laka2	CH	ANGE	LA	NO	CUPPENTI
0100	s, il ally,	would y								
Chass	SIFIED	AS	"HISH	DENS		THAT	HAS	NOT	BEE	N
DEVEL	SIFIED	AS AS		DENS		THAT	HAS	-	-	N
DEVEL	offien open	AS AS	"HIGH SUCH	+ DENS	174" Te	THAT , "LO	HAS W D	NOT ENSI	741	, in
DEVEL Additional co	may be sub	A S on the M	a mail, email	Revisio	n or abo	THAT Lo out issues website with	that sh	ould be	studi	ied:
Chass DEVEL Additional co	may be sub	A S on the M	a mail, email d Environme	Revisio I, fax or the ental, USAG mail: CESW	n or abo	THAT Lo out issues website with Rock District terPlan@us	that sh	ould be	studi	ied:
Comments Environmenta	may be sub	A S on the M mitted via anning an ax: (501)	a mail, email d Environme 324-5605, El	Revision Rev	n or about the project of the projec	vebsite with terPlan@us	that sh	ould be	studi a Cobu	ied: urn, Chief, k, AR 72203.
Comments Environmenta	may be sub	A S on the M mitted via anning an ax: (501)	a mail, email d Environme 324-5605, El	Revision Rev	n or about the project of the projec	vebsite with terPlan@us	that sh	ould be	studi a Cobu	ied: urn, Chief, k, AR 72203.
Additional co Comments Environmenta	may be sub	A S on the M mitted via anning an ax: (501)	a mail, email d Environme 324-5605, El	Revision Rev	n or about the project of the projec	vebsite with terPlan@us	that sh	ould be	studi	ied: urn, Chief, k, AR 72203.



Please use this form to respond to the following three questions that will be asked in this workshap. You may also use this form to provide additional comments about how you would like to see the Bull Shoals Lake Master Plan revised or on the issues that should be studied before a decision is made on Master Plan revisions.

Feel free to take an extra form and send it back by September 30, 2014, to USACE at the addresses below.

BLUE, C	like to see Bull	Shoals Lake i	in 20 years?	THE SI	AME CLEAR
What about Bul	Shoals Lake is	most import	ant to you? V	that is the lea	ast important to you?
What changes,	if any, would y	ou like to see	at the lake?	ABILITY TO	O DRIVE GOLF
	-				
	-				nt should be studied:
Additional com	ments on the M	fiaster Plan Rovina mail, faind Environment	evision or abo ex or the project eal, USACE, Little	website with at Rock District, P. sterPlan@usace	tention to: Dana Coburn, Chi O. Box 867, Little Rock, AR 77
Comments Environmental	ments on the M may be submitted v Branch, Planning a Fax: (501	ia mail, email, fand Environment) 324-5605, Ema	evision or above or the project tal, USACE, Little oil: CESWL-BSMa	website with at Rock District, P. sterPlan@usace	tention to: Dana Coburn, Chi O. Box 867, Little Rock, AR 77



Please use this farm to respond to the following three questions that will be asked in this workshop. You may also use this form to provide additional comments about how you would like to see the Bull Shoals Lake Master Plan revised or an the issues that should be studied before a decision is made on Master Plan revisions.

Feel free to take an extra form and send it back by September 30, 2014, to USACE at the addresses below.

	ou like to see B			better	Fishing	-A510
to con	spete de	a I'd	estinatu	in Wi	ifn Vabi	e Rock
other	Bass La	Kes in	Texas,	Alaba	ma ! G	corgia
What about to MOST' (Fishe	CLEAN W	is most impo	INIMAL	What is the	least important to	to you? Freat
LEAST:	POWER C	ENERAT	TON			
Like i	s, if any, would The Co mments on the	os = 7	O's		nat should be stu	died:
MAILE	THE	NON-LE	A's F	AIR 1	o the	dock.
bwnes	3 who	happen	to be	in 4	rem.	ached /
	Branch, Planning	and Environmen 1) 324-5605, Ema	tal, USACE, Little ail: <u>CESWL-BSM</u> a	Rock District, P esterPlan@usace	ttention to: Dana Col .O. Box 867, Little Ro e.army.mil	
Written c	omments must be		e: http://go.usə.p nailed, faxed, or	The state of the s	itted by September	30, 2014.
Age (optional)	18-29	30 - 40	41 - 50	51 - 64	65 and older	

In the past 30 years, the nature of the small resorts on Bull Shoals Lake has changed dramatically. This change has been largely driven by societal changes in the United States. Many of these changes are making it difficult, sometimes impossible, for small "Mom and Pop" resorts to stay in business. In order for these businesses to continue, they need some help from the USACE.

In the 60s, 70s and 80s, families usually went on vacation with their families for a week or more every summer. Very few families owned their own boats, and if they did, they were generally small boats, 20 ft. or less, with small outboard motors. According to historical records from Pontiac Cove Marina, the busiest times at the lake were in the spring and fall, with 65 john boats rented out every weekend in the spring and fall and huge stringers of fish on display. Summer business on the lake at this time was almost non-existant.

Over the past 30 years, resorts have seen their seasons become shorter and shorter, with less emphasis on fishing in spring and fall and much more emphasis on water sports and vacations in the summer. Most families own boats and the boats are much bigger than in the past. Waverunners and PWC's are prevalent.

In addition, there has been a marked reduction in "length of stay." In the 70s, 80s and 90s, one week stays, or longer, were the norm. It was unheard of to drive 250 miles from St. Louis to Bull Shoals Lake for a weekend. Today, two and three night stays are becoming the norm. People don't have as much vacation time, children are busier in the summer with organized sports and other activities, and many people won't stay a full week in the same location. The combination of the shorter season, from mid-June to early August, with just minimal business in the spring and fall, and the shorter stays, creating vacant cabins during the week, is putting great financial pressure on small resorts.

One additional trend we have noticed in the 20 years we have lived on Bull Shoals Lake is that many of the homes within 1-5 miles of the lake have been purchased by "weekenders" – people who live within 100 miles of the lake and have purchases a second home on or near the lake to use primarily on summer weekends. As a result, Spring Creek Park is packed with boaters and swimmers on

SEP-30-14 TUE 06:50 PM

Saturdays and Sundays in the summer. Other ramps on the lake are likely experiencing similar trends.

Many small resorts on Table Rock and other Corps lakes have gone private, much like condominiums. Cabins have been sold off individually and Owner's Associations formed to handle decision-making for the property. Currently, under the existing SMP (Shoreline Management Plan) resorts who have docks that are NOT in LDA's can NOT convert their dock leases from Resort Docks to Private Docks. This means the property cannot be sold off as individual units. This puts these resorts at a SIGNIFICANT competitive disadvantage when it comes to valuation of property and resale opportunities.

Resorts who happen to be in LDAs can add rental units to their resorts and slips to their boat docks, thereby expanding their businesses and improving their property values. Resorts which are not in LDAs cannot. This puts resorts who, by chance, happen to be outside of LDAs, at a serious competitive disadvantage.

- 1. One recommendation I have is to allow current Resort Leases to be converted to Private, Residential docks so that ALL Resorts have the option to go private like Lakepoint Resort (in Isabella, MO) did in the early 1990s. There is no reason NOT to allow this the docks will stay where they are and this would not create additional development on the lake.
- Continue to maintain the boat ramp at Spring Creek Park this is widely used by Ozark County residents and numerous resorts on HH Highway.
- 3. I would like to see Waverunners (PWCs) limited to the times of 10 a.m. 6 pm. during the summer months. Early morning and late evening should be times reserved for fishing and skiing.
- 4. I would like to see fishing restored to the way it was in the 1960s and 1970s. This would require cooperation between the USACE, Arkansas Fish & Game and Missouri Department of Conservation. This would increase use of the Lake in the spring, fall and winter.

 From:
 Coburn, Dana O SWL

 To:
 CESWL-BS Master Plan

 Cc:
 Porter, Tony SWL

Subject: Fw: BS Master Plan comment (UNCLASSIFIED)

Date: Tuesday, September 30, 2014 3:24:09 PM

---- Original Message -----From: Driver, Laurie SWL

Sent: Tuesday, September 30, 2014 03:09 PM Central Standard Time

To: Coburn, Dana O SWL

Subject: BS Master Plan comment (UNCLASSIFIED)

Classification: UNCLASSIFIED

Caveats: NONE

-----Original Message-----

Privacy Act of 1974, 5 U.S.C. § 552a(b)

Sent: Tuesday, September 30, 2014 3:09 PM

To: Driver, Laurie SWL

Subject: [EXTERNAL] Re: test (UNCLASSIFIED)

Ms. Driver, These CESWL addresses do not seem to operate. Please forward my input to the proper address. Thank you.

Thank you for accepting inputs for such an important project.

The things that are most important to me about the lake is the clean water, safe environment, and serenity.

My interest is primarily in the Music Creek area. I enjoy the level of activity that exists there now. I would support and would vote for the area and any proposed development be kept or changed to a low density level.

Thank you for the opportunity to participate in the process. I will continue to be in touch as the updated plan progresses.

Regards,



ote:

2014 3:06 PM, "Driver, Laurie SWL" <Laurie.T.Driver@usace.army.mil>

wrote:

Classification: UNCLASSIFIED

Caveats: NONE

Classification: UNCLASSIFIED

Caveats: NONE

9/17/2014

Dana Coburn

Re: Bull Shoals Lake Master Plan Revision

A major concern I have with the plan revision is the potential removal of private boat dock zones on this lake. In the past 5-10 years the siting requirement or rules have become so restrictive for permitting of private docks that it has almost become a moratorium on any new permits.

There may be the temptation from within the Corps that a number of these zones should be removed because of non-use or no applications for permits. It is my opinion that the siting requirements (200' from take line maximum) are way to restrictive and unreasonable considering the average distances of the take line to water's edge.

It is my suggestion that there be no removal of any dock zones and more flexibility be allowed in permitting. Consideration should be given to reasonable proposals to trade or modify zones that otherwise are unusable. I realize that some of my comments will be more applicable to the shoreline management plan, but still these are important points to make now.

Sincerely,



Please use this form to respond to the following three questions that will be asked in this workshop. You may also use this form to provide additional comments about how you would like to see the Bull Shoals Lake Master Plan revised or on the issues that should be studied before a decision is made on Master Plan revisions.

Feel free to take an extra form and send it back by September 30, 2014, to USACE at the addresses below.

How would you like to see Bull Shoals Lake in 20 years?

Privacy	Act of	974	<u>5 II S (</u>	C = 8	5552a(h)
i iivacy		1317,	<i>J</i> 0.0.	し . と	z Juzai	UJ

the sharelise. I want to see the lake fas
Treated as Calles as Theat.
What about Bull Shoals Lake is most important to you? What is the least important to you?
The most important thing to me about Bull Shoals
Lake is the tremendous access to fishing and
cuithout crown The beautiful meters and
the de les side live to see a sulto live there
least important this a bout the Pake, is any further de volume.
of any sharelises
What changes, if any, would you like to see at the lake? would like to see Lakonie
get city servage. I feel all offorts should be made to ensure
that our water guality remains pure. This lake takes on the
controlle Reservoirs upleas, and supports an
Additional comments on the Master Plan Revision or about issues that should be studied:
Pay attention to the trout fishing economy on the White
Piver. attend to the mussels In the Slake as they
are effecting the fishing industry. Make sure that
current packs/marinal/public areas that currently
are not in use or cared bol are put back intouse.
Comments may be submitted via mail, email, fax or the project website with attention to: Dana Coburn, Chief,
Environmental Branch, Planning and Environmental, USACE, Little Rock District, P.O. Box 867, Little Rock, AR 72203.
Fax: (501) 324-5605, Email: CESWL-BSMasterPlan@usace.army.mil
Website: http://go.usa.gov/5hGF
Written comments must be postmarked, e-mailed, faxed, or otherwise submitted by September 30, 2014.
S. Kenenber that when people come here they do to for
Age 18-29 30-40 41-50 51-64 65 and older
(optional)
the beautyand remoteress of the lake. Let's Keep



Please use this form to respond to the following three questions that will be asked in this workshop. You may also use this form to provide additional comments about how you would like to see the Bull Shoals Lake Master Plan revised or on the issues that should be studied before a decision is made on Master Plan revisions.

Feel free to take an extra form and send it back by September 30, 2014, to USACE at the addresses below.

Privacy Act of 1974, 5 U.S.C. § 552a(b)

Clean	you like to see Bu				live down here	
	reperu				· · · · · · · · · · · · · · · · · · ·	_
					east important to you? utiful place to	
Least in of Engin	mportant we needs	ould be t	he rules	+ regulat	ions of the Corps	
accessi	ble to put	a boat	into the	lake.	poat ramp at ed to be more toget rid of the area of Moore Bene	
Additional co	omments on the	Master Plan I	Revision or at	oout issues th	at should be studied:	
	tal Branch, Planning	and Environmen		Rock District, P	tention to: Dana Coburn, Chief, O. Box 867, Little Rock, AR 72203 carmy.mil	
		Website	e: http://go.usa.	gov/5hGF		
Written	comments must be	postmarked, e-r	mailed, faxed, or	otherwise subm	itted by September 30, 2014.	
Age	18 – 29	30 – 40	41 – 50	51 – 64	65 and older	

(optional)



Please use this form to respond to the following three questions that will be asked in this workshop. You may also use this form to provide additional comments about how you would like to see the Bull Shoals Lake Master Plan revised or on the issues that should be studied before a decision is made on Master Plan revisions.

<u> </u>	A 1 C	4074		\circ	C = C /	1 \
Privacy	Act of	1974,	5 U	.S.C.	§ 552a(D)

	00	0			
How would you But I wheeling	1	all Shoals Lak	e more	Basic places, nimitiv	Greas to go 4-
	is not so	lar + C	ed as	Table Re Lakes	
0 1 1	s, if any, would	you like to se		the prolaces;	
					at should be studied: ed with More Fi
Environmenta	Branch, Planning a Fax: (501	and Environmen L) 324-5605, Ema Website	tal, USACE, Little ail: CESWL-BSM e: http://go.usa.	e Rock District, P esterPlan@usace gov/5hGF	
Written c	omments must be	postmarked, e-r	nailed, faxed, or	otherwise subm	litted by September 30, 2014.
Age	18 - 29	30 - 40	41 - 50	51 - 64	65 and older



Please use this form to respond to the following three questions that will be asked in this workshop. You may also use this form to provide additional comments about how you would like to see the Bull Shoals Lake Master Plan revised or on the issues that should be studied before a decision is made on Master Plan revisions.

Feel free to take an extra form and send it back by September 30, 2014, to USACE at the addresses below.

	9					
More a	like to see But the to	oints for the	corp s		mping ont of the	friendly use of desire
1 122 4	ull Shoals Lake nportan The cor le man		at the.		east importa	1
What changes	s, if any, would	you like to se	n / 6 h	more.	access	- points
Land no badly the cro	mments on the	creek cutting dis non	beds a project	on the re not website with at	lake (bept) - Muc - Muc - Muc - tention to: Dana	Corp land clean + h of the the lake a Coburn, Chief,
		l) 324-5605, Em	ail: CESWL-BSM	sterPlan@usace		
1.000			: http://go.usa.			
Written c	omments must be	postmarked, e-r	nailed, faxed, or	otherwise subm	itted by Septem	ber 30, 2014.
Age	18-29	30 – 40	41 – 50	51 – 64	65 and olde	er
(optional)						



Please use this form to respond to the following three questions that will be asked in this workshop. You may also use this form to provide additional comments about how you would like to see the Bull Shoals Lake Master Plan revised or on the issues that should be studied before a decision is made on Master Plan revisions.

Feel free to take an extra form and send it back by September 30, 2014, to USACE at the addresses below.

Privacy Act of 1974, 5 U.S.C. § 552a(b)

How would you like to see Bull Shoals Lake in 20 years? This is A beautiful lake
AND WE have hear through the whole lake And for the
most part its clear.
mest provide a second
What about Bull Shoals Lake is most important to you? What is the least important to you?
The comparounds, love Beaver Creek Comparound, Its close and
for Fishing AND Swimming, We have the most wonderful jark
attendants, that have been here for a few years. They are helpful
and always there it you need them. We as compers do our
part to keep the park and lake clean. This is very important
TO US. KEEP UP THE GOOD WOLK:
What changes, if any, would you like to see at the lake? Would like to see 50 AMD
Service at this sight plus a swimming great would like to see
It open earlier and close later, I be lieve we would use it
more is this were to happen.
Additional comments on the Master Plan Revision or about issues that should be studied:
Comments may be submitted via mail, email, fax or the project website with attention to: Dana Coburn, Chief,
Environmental Branch, Planning and Environmental, USACE, Little Rock District, P.O. Box 867, Little Rock, AR 72203. Fax: (501) 324-5605, Email: CESWL-BSMasterPlan@usace.army.mil
Website: http://go.usa.gov/5hGF
Written comments must be postmarked, e-mailed, faxed, or otherwise submitted by September 30, 2014.

41 - 50

65 and older

30 - 40

18 - 29

Age

(optional)

Ball Shoals - army copps of engineers -

I write to tell you how much we appreciate the way the laheis, the way the woods are, the amount of care + concern put nowour natural resources, we love our I ife of Self-Sustinary, I truly At hope there will be no Charge to the core line (whto marks) or regulation about Cutting trees or more boat docks there are no need for more daks. This take is narrow is so many areas. lets Keeps thing beautiful Thenho for mountine (Privacy Act of 1974, 5 U.S.C. § 552a(b)



Please use this form to respond to the following three questions that will be asked in this workshop. You may also use this form to provide additional comments about how you would like to see the Bull Shoals Lake Master Plan revised or on the issues that should be studied before a decision is made on Master Plan revisions.

	. /	
Privacy Act of 197	'4, 5 U.S.C	5. § 552a(b)

			,		0. 3 002a(k
ow would you	u like to see Bu	II Shoais Lake	e in 20 years:		
	Un	chanse	1		
/hat about Bu	ıll Shoals Lake	is most impo	rtant to you?	What is the le	east important to you?
K	of the	share 1	line un	deve lap	ed
/hat changes,					raducedi
dditional com	nments on the I	Master Plan R	tevision or ab	out issues th	at should be studied:
	Branch, Planning a	and Environment	tal, USACE, Little		tention to: Dana Coburn, Chief, O. Box 867, Little Rock, AR 72203 army,mil
			: http://go.usa.g		
Written co	omments must be	oostmarked, e-n	nailed, faxed, or	otherwise subm	itted by September 30, 2014.
Age	18 – 29	30 – 40	41-50	51 - 64	65 and older



Please use this form to respond to the following three questions that will be asked in this workshop. You may also use this form to provide additional comments about how you would like to see the Bull Shoals Lake Master Plan revised or on the issues that should be studied before a decision is made on Master Plan revisions.

Feel free to take an extra form and send it back by September 30, 2014, to USACE at the addresses below.

Privacy Act of 1974, 5 U.S.C. § 552a(b)

How would you like to see Bull Shoals Lake in 20 years? Much I. Kg it is too with low traffic and only a few businesses and along the shoreline Access via private and public docked Improvements made to handle 695 leve Additional fish habitats	la L
What about Bull Shoals Lake is most important to you? What is the least important to you? Value quiet living on the lake with easy access to dark and water Value great fishing. Wildland interface.	
Least is more people traffic, and businesses.	_
What changes, if any, would you like to see at the lake? WHA COLAS SWART AND TO A COLAS SWART	
Mony citizens homes. Is a safety acress issue.	
Comments may be submitted via mail, email, fax or the project website with attention to: Dana Coburn, Chief, Environmental Branch, Planning and Environmental, USACE, Little Rock District, P.O. Box 867, Little Rock, AR 72203. Fax: (501) 324-5605, Email: CESWL-BSMasterPlan@usace.army.mil	
Website: http://go.usa.gov/5hGF	
Written comments must be postmarked, e-mailed, faxed, or otherwise submitted by September 30, 2014.	

41 - 50

51 - 64

65 and older

Age

(optional)

18 - 29

30 - 40



Please use this form to respond to the following three questions that will be asked in this workshop. You may also use this form to provide additional comments about how you would like to see the Bull Shoals Lake Master Plan revised or on the issues that should be studied before a decision is made on Master Plan revisions.

Feel free to take an extra form and send it back by September 30, 2014, to USACE at the addresses below.

Age

(optional)

Privacy Act of 1974, 5 U.S.C. § 552a(b)

How would you like to see Bull Shoals Lake in 20 years? Presting less-shoreline clutter, fewer private boat docks. In order to accomplish these goals, stop issue of any new private boat dock permits, as permit expire, should not be renewed unless clocks meet new standards. Advate clocks need to be limited because it's probably a higher source of pollution-people carrying fuel, spilling it trying to fuel boats. Dock permits only should be transferable with the land transaction, otherwise resorts are selling stalls & his have absenter owners that don't take care of the property as should be
What about Bull Shoals Lake is most important to you? What is the least important to you?
least important - generation of hydroelectric powder
What changes, if any, would you like to see at the lake? Those stated in the 1st item + would like to see free use of recreational areas launch swim areas by residents (of all residents constituted adjain the lake + reduce camping fees for the same They already pay a portion toward the use through higher property tax
Additional comments on the Master Plan Revision or about issues that should be studied: No new rec. areas should be constructed until those that have been closed are re-opened and in use CIE Dzark Isle, Bull shouls park Engineer. When sites are re-built located parking areas above high water mark to avoid damage & help the folks yet exercise
Comments may be submitted via mail, email, fax or the project website with attention to: Dana Coburn, Chief, Environmental Branch, Planning and Environmental, USACE, Little Rock District, P.O. Box 867, Little Rock, AR 72203, Fax: (501) 324-5605, Email: CESWL-BSMasterPlan@usace.army.mil
Website: http://go.usa.gov/5hGF
Written comments must be postmarked, e-mailed, faxed, or otherwise submitted by September 30, 2014.

51 - 64

65 and older



Please use this form to respond to the following three questions that will be asked in this workshop. You may also use this form to provide additional comments about how you would like to see the Bull Shoals Lake Master Plan revised or on the issues that should be studied before a decision is made on Master Plan revisions.

Privacy Act of 1971 5115 C 8 5522(b)

Feel free to take an extra form and send it back by September 30, 2014, to USACE at the addresses below.

Add
Privacy Act of 1974, 5 U.S.C. § 552a(b) How would you like to see Bull Shoals Lake in 20 years? as clean as it
docks so it doesn't herome mother take of the
What about Bull Shoals Lake is most important to you? What is the least important to you?
What changes, if any, would you like to see at the lake? where there is accessible for the public.
Additional comments on the Master Plan Revision or about issues that should be studied:
Comments may be submitted via mail, email, fax or the project website with attention to: Dana Coburn, Chief, Environmental Branch, Planning and Environmental, USACE, Little Rock District, P.O. Box 867, Little Rock, AR 72203. Fax: (501) 324-5605, Email: CESWL-BSMasterPlan@usace.army.mil
Website: http://go.usa.gov/5hGF

Written comments must be postmarked, e-mailed, faxed, or otherwise submitted by September 30, 2014.

41 - 50

51 - 64

65 and older

30 - 40

Age (optional)



Please use this form to respond to the following three questions that will be asked in this workshop. You may also use this form to provide additional comments about how you would like to see the Bull Shoals Lake Master Plan revised or on the issues that should be studied before a decision is made on Master Plan revisions.

Privac	cy Act	of 197	74, 5 l	J.S.C	. § 552a(b)
Re-Popen	u like to see Bu and m composi ia fastor	ark cur		lo on co	hiking trails up s proper	ty.
That pro is protect the Cord a Good	ple moving ted, and lava, stor 20 line, thing-a KEEPJ the	nat cu corpa	ting do	stand wering been don't so with a see tested!	east important to you hay the Corps in real lost be treatise to which the Lake and	line ate sell unt is l'hane
the alga	e and a contain and contains	nolity of	the wa	ter is d	elegent. De	ars Lout collute
As Journal W. H. D John Criscon Criscon Criscon Criscon Criscon Criscon Children Comments of Commen	ler of a help and be submitted of Branch, Planning a	e worse but tel via mail, email, f	t mark L me fer ax or the project tal, USACE, Little	trails and active description	At should be studied: Ring The Ozar Round B. S. Sung Master Want un Su tention to: Dana Coburn, O. Box 867, Little Rock, A	Norfor Natural pervise which this Chief,
	rax. (301		: http://go.usa.g		.army.um	
Written co	omments must be	postmarked, e-n	nailed, faxed, or	otherwise subm	itted by September 30, 20	014.
Age (optional)	18 – 29	30-40	41-50	51-64	65 and older	



Please use this form to respond to the following three questions that will be asked in this workshop. You may also use this form to provide additional comments about how you would like to see the Bull Shoals Lake Master Plan revised or on the issues that should be studied before a decision is made on Master Plan revisions.

Feel free to take an extra form and send it back by September 30, 2014, to USACE at the addresses below.

Age

(optional)

18 - 29

30 - 40

Privacy Act of 1974, 5 U.S.C. § 552a(b)

How would you like to see Bull Shoals Lake in 20 years? Prestine, fewer private boat dockpermits, ess should not be renewed unless docks meet new standards (foam, solar). Private locks need to be limited-it's probably a higher source of pollution. People carrying fired & spilling trying to fuel hoats. Dock permits should be transferable with the land transaction - resorts now can sell hold stalls to we have absentee owners - don't take care of the property as should.
What about Bull Shoals Lake is most important to you? What is the least important to you?
least important - electricity
What changes, if any, would you like to see at the lake? - refer to the 1st question + answers. Also would like to see fireuse of swim areas + launch areas by residents of the counties that adjoin the lakes + reduce their camping fees. Those residents pay a portion allready because of the higher property tax
Additional comments on the Master Plan Revision or about issues that should be studied: No new sec areas until the ones that have been closed are re-opened + in use For example Ozark Isle - Bull shouls engineer park (what an eye sore When building new ones think of where the water line is to save parking lot damage & etc
Comments may be submitted via mail, email, fax or the project website with attention to: Dana Coburn, Chief, Environmental Branch, Planning and Environmental, USACE, Little Rock District, P.O. Box 867, Little Rock, AR 72203. Fax: (501) 324-5605, Email: CESWL-BSMasterPlan@usace.army.mil
Website: http://go.usa.gov/5hGF
Written comments must be postmarked, e-mailed, faxed, or otherwise submitted by September 30, 2014

41 - 50

51 - 64

65 and older



Please use this form to respond to the following three questions that will be asked in this workshop. You may also use this form to provide additional comments about how you would like to see the Bull Shoals Lake Master Plan revised or on the issues that should be studied before a decision is made on Master Plan revisions.

Feel free to take an extra form and send it back by September 30, 2014, to USACE at the addresses below.

					AND ADDITIONAL
ABENE		17865	June 10 1	THE FIRE	VED FOUND DE
					east important to you?
			/		
IN FLOOP					E AND ECONOMIC
4-09		LOCAL BI	USINESS	ES /4A	S BEEN BADLY
VAMAGE	0.				
			= 152771.00		FIGURE 124 1 4 1 5 1 1 1 1 1 1
					LAND BOAT DOCK
					4
					ADEQUATE. THEY
					ADEQUATE. THEY LIMITING ACCE
GETTIL					
GETTIE TOTOIL	EP LIP WI	THPEOR	Revision or ab	out issues th	at should be studied:
GET TIL	EP LIP WI	THPEOR	Revision or ab	out issues th	LIMITING ACCE
GETTIA TOTOIS Additional con	ETS mments on the	Master Plan R	Revision or ab	out issues th	at should be studied:
Additional con	mments on the	Master Plan R	Revision or at	out issues the	at should be studied: TABLES IS NEED
Additional con FOR SI	mments on the ROOL	Master Plan P	Revision or all ER ALL	OUT ISSUES THE BEEN K	at should be studied: TABLES 13 NEEP EPACED, ANNUALY SINCE
Additional con Additional con EARCH WEVEC MUCHCO	mments on the ES ROOL WADE, THE	Master Plan R	Revision or at	OUT ISSUES THE BEEN KE	at should be studied: TABLES IS NEED EPACED. ANNUALY SINCE OME BAD MOVES
Additional con Additional con ANCE FOR SI WEVE C MUCH C Comments	mments on the ROOL RADE, THE	Master Plan R	Revision or about the project of the	out issues the PICNIC BEEN RO	at should be studied: TABLES IS NEED EPACED, ANNUALY SINCE OME BAD MOVES tention to: Dana Coburn, Chief,
Additional con Additional con Energy FOR SI WEVE C MUCH C Comments	mments on the ROOL THE MADE. THE MADE AS MADE	Master Plan F S OVE S S HO S TOAKLAN Wia mail, email, f and Environmen	Revision or about the PALL REPARENTE PALL RE	OUL issues the PICNIC BEEN ROS YRS. St. website with at Rock District, P	at should be studied: TABLES IS NEED EPACED. ANNUALY SINCE THENTON BAD MOVES Itention to: Dana Coburn, Chief, O. Box 867, Little Rock, AR 72203
Additional con Additional con Enrop WEVE C MUCH C Comments	mments on the ROOL THE MADE. THE MADE AS MADE	Master Plan R S OVE S HOU WIS Y S HOU WIS MAIL, email, frand Environment 1) 324-5605, Email	Revision or above the project tal, USACE, Little ail: CESWL-BSMa	Dout issues the PICNIC BEEN K. GROUNG 5 YR5. 5 t website with at a Rock District, PlasterPlan@usace	at should be studied: TABLES IS NEED EPACED. ANNUALY SINCE THENTON BAD MOVES Itention to: Dana Coburn, Chief, O. Box 867, Little Rock, AR 72203
Additional conference of the Comments Environmental	mments on the ROOL ROE. THE MANGE IS Branch, Planning & Fax: (501)	Master Plan F S OVE C Y S HO C Via Mail, email, f and Environmen 1) 324-5605, Email Website	Revision or about the project tal, USACE, Little ail: CESWL-BSMars. http://go.usa.	Dout issues the PICNIC BEEN ROS VRS. St. website with at a Rock District, PasterPlan@usacegov/5hGF	at should be studied: TABLES IS NEED EPACED. ANNUAL Y SINCE COME BAD MOVES Itention to: Dana Coburn, Chief, O. Box 867, Little Rock, AR 72203
Additional conference of the Comments Environmental	mments on the ROOL ROE. THE MANGE IS Branch, Planning & Fax: (501)	Master Plan F S OVE C Y S HO C Via Mail, email, f and Environmen 1) 324-5605, Email Website	Revision or about the project tal, USACE, Little ail: CESWL-BSMars. http://go.usa.	Dout issues the PICNIC BEEN ROS VRS. St. website with at a Rock District, PasterPlan@usacegov/5hGF	at should be studied: TABLES IS NEED EPACED. ANNUALY SINCE THENTON BAD MOVES Itention to: Dana Coburn, Chief, O. Box 867, Little Rock, AR 72203
Additional con ANCE FOR SI WEVE C MUCH C Comments Environmenta	mments on the ROOL AMPED A: HANGE/IM may be submitted at Branch, Planning at Fax: (501)	Master Plan For Superior Super	Revision or about the project tal, USACE, Little ail: CESWL-BSMar the project	Dout issues the PICNIC BEEN K. BEEN K. GROUND Website with at a Rock District, Planter acceptant accept	at should be studied: TABLES IS NEED EPACED. ANNUAL Y SINCE COME BAD MOVES Itention to: Dana Coburn, Chief, O. Box 867, Little Rock, AR 72203 Earmy.mil itted by September 30, 2014.
Additional conference of the Conference of the Comments Environmental	mments on the ROOL ROE. THE MANGE IS Branch, Planning & Fax: (501)	Master Plan F S OVE C Y S HO C Via Mail, email, f and Environmen 1) 324-5605, Email Website	Revision or about the project tal, USACE, Little ail: CESWL-BSMars. http://go.usa.	Dout issues the PICNIC BEEN ROS VRS. St. website with at a Rock District, PasterPlan@usacegov/5hGF	at should be studied: TABLES IS NEED EPACED. ANNUAL Y SINCE COME BAD MOVES Itention to: Dana Coburn, Chief, O. Box 867, Little Rock, AR 72203



Please use this form to respond to the following three questions that will be asked in this workshop. You may also use this form to provide additional comments about how you would like to see the Bull Shoals Lake Master Plan revised or on the issues that should be studied before a decision is made on Master Plan revisions.

Feel free to take an extra form and send it back by September 30, 2014, to USACE at the addresses below.

5/1//	a wito	terness	Take		
Vhat about Bu	II Shoals Lake i	s most import	tant to you? \	What is the le	east important to you?
5 cenic	quality				
	4 1	1	/		
Comper	cial devi	clopment			
	Alaba and in	Illes ha and	at the lake?		
Vhat changes	if any, would y	S to	ateh A	TUU	iolators on week
0 1 5 4 3 1 8	7				
4	1			acad to	
Germits	to remo		or disc		rees
Germits			or disc		
Perm ; +5	nments on the M	Aaster Plan R	evision or abo	out issues th	at should be studied:
erm ; +5		Aaster Plan R	evision or abo	out issues th	at should be studied:
erm ; +5	nments on the M	Master Plan R	evision or abo	out issues th	at should be studied:
Additional con	ments on the M	Master Plan R	evision or about	m from me	at should be studied:
Additional con	may be submitted of	Via mail, email, fa	evision or above	website with at	tention to: Dana Coburn, Chief, O. Box 867, Little Rock, AR 72203.
Comments Environmenta	may be submitted of Fax: (501	via mail, email, faind Environment) 324-5605, Ema	evision or above some some some some some some some som	website with at Rock District, P. sterPlan@usace	tention to: Dana Coburn, Chief, O. Box 867, Little Rock, AR 72203.
Comments Environmenta	may be submitted of Fax: (501	via mail, email, faind Environment) 324-5605, Ema	evision or above some some some some some some some som	website with at Rock District, P. sterPlan@usace	tention to: Dana Coburn, Chief, O. Box 867, Little Rock, AR 72203
Additional con Where their Byed or Comments Environmenta	may be submitted of Fax: (501	via mail, email, faind Environment) 324-5605, Ema	evision or above some some some some some some some som	website with at Rock District, P. sterPlan@usace	tention to: Dana Coburn, Chief, O. Box 867, Little Rock, AR 72203.



Please use this form to respond to the following three questions that will be asked in this workshop. You may also use this form to provide additional comments about how you would like to see the Bull Shoals Lake Master Plan revised or on the issues that should be studied before a decision is made on Master Plan revisions.

Feel free to take an extra form and send it back by September 30, 2014, to USACE at the addresses below.

ow would vou	like to see Bul	l Shoals Lake	in 20 years?	Dus	+ like i	4 13
w would you						
hat about Bu	1 1 1		4. 0	SMARR	past important to ye	
DOST LAY	septic ta	ike etc	How w	atter wit	I become N	iore
	Grounds -	- A11 1	- pallad	ioù		
for the second of		1200				
hat changes,		ou like to see	at the lake?	Batter	Lighting S	yslee
hat changes,	if any, would y	you like to see	ran p	Datter out issues that	Lighting S	d:
hat changes,	if any, would y	you like to see	ran p	Datter out issues that	at should be studie	d:
dditional com	if any, would y	Master Plan R	e at the lake?	out issues the	at should be studie tention to: Dana Cobur O. Box 867, Little Rock,	d:n, Chief,
that changes,	if any, would y	Master Plan R	e at the lake? Para P evision or above the project cal, USACE, Little call: CESWL-BSMa	out issues the website with at Rock District, P. sterPlan@usace	at should be studie tention to: Dana Cobur O. Box 867, Little Rock,	d:n, Chief,
Comments r	may be submitted Branch, Planning :	wia mail, email, fa	e at the lake? evision or above the project al, USACE, Little iii: CESWL-BSMa thttp://go.usa.g	website with at Rock District, P. sterPlan@usace	at should be studie tention to: Dana Cobur O. Box 867, Little Rock,	d: n, Chief, AR 72203
Comments r	may be submitted Branch, Planning :	wia mail, email, fa	e at the lake? evision or above the project al, USACE, Little iii: CESWL-BSMa thttp://go.usa.g	website with at Rock District, P. sterPlan@usace	tention to: Dana Cobur O. Box 867, Little Rock,	d:



Please use this form to respond to the following three questions that will be asked in this workshop. You may also use this form to provide additional comments about how you would like to see the Bull Shoals Lake Master Plan revised or on the issues that should be studied before a decision is made on Master Plan revisions.

Feel free to take an extra form and send it back by September 30, 2014, to USACE at the addresses below.

	u like to see Bu	II Chaola I aka	20 uaawa'	11/1/6/	t AS 10 15	Day
How would yo	u like to see Bu	II Shoals Lake	in 20 years	7010-11	113 11 60	70 - 00
						. 21
What about B	ull Shoals Lake	is most import	ant to you?	What is the I	east important	to you?
PERRET	47/0N X ENTERGY	TO URISM PURDOUTION	ACT	Housett 6	BUIOUSLY	Flood (20)
What changes	s, if any, would	you like to see	at the lake	MARIOS	COUNTRE	7 otto
MYNICIO	ALITIES REC	conve Mon	Dey INC.	iew of	TAKES 4 EN	Delley
_RESOURCE	6 Remove	g Mon 4	ake			
Additional cor	nments on the I	Master Plan Re	vision or ab	out issues th	at should be st	udied:
11000	Driavion A	ecosAA +	3 5140	1.10 1/1	ens ruigion	le Min. of
+OINP	RELAXIED A	ony OF R	CAL EST	Te + To	WEISM	100/7
Comments	may be submitted.	da mail amail fay	or the project	website with at	ttention to: Dana C	oburn Chief
Environmenta	l Branch, Planning a	and Environmenta	I, USACE, Little	Rock District, P	.O. Box 867, Little	Rock, AR 72203.
	Fax: (501) 324-5605, Email			e.army.mil	
			http://go.usa.			
Written c	omments must be	oostmarked, e-ma	iled, faxed, or	otherwise subm	nitted by Septembe	r 30, 2014.
Age	18 – 29	30 – 40	41 – 50	51 – 64	65 and older	
(optional)						



Please use this form to respond to the following three questions that will be asked in this workshop. You may also use this form to provide additional comments about how you would like to see the Bull Shoals Lake Master Plan revised or on the issues that should be studied before a decision is made on Master Plan revisions.

Feel free to take an extra form and send it back by September 30, 2014, to USACE at the addresses below.

			in 20 years?			
	3 800 800 20 4			urri - a la also la	and important to you?	
Mat about Bu	II Shoals Lake is	Ality Fish	TANT TO YOU?	What is the R	east important to you?	FE
	OMMECIAL				FRONT	
EDONT	WANTA	NOFER	LAKED	FTHE C	IARKS WITH	
UALL TO	WALL CO	ONDOS.				
					and the second	
that changes	if any would y	ou like to see	at the lake?	THE DAM	SITE PARK 15	
What changes	if any, would y	vou like to see	e at the lake?	OLY ONES S	NOGED BE RESTORE	D
What changes	if any, would y	vou like to see	e at the lake?	THE DAM OLY ONES S	NOTE PARK IS HOULD BE RESTURE	P
IN EYESORE	BEFORE DE	VERDELLING K	ACM SIES	ely enes s	HOUCH BE NOSTONE	D
IN EYESORE	BEFORE DE	VERDELLING K	ACM SIES	ely enes s	NOULD BE RESTURE	D
IN EYESORE	BEFORE DE	VERDELLING K	ACM SIES	ely enes s	HOUCH BE NOSTONE	P
IN EYESORE	BEFORE DE	VERDELLING K	ACM SIES	ely enes s	HOUCH BE NOSTONE	P
IN EYESORE	BEFORE DE	VERDELLING K	ACM SIES	ely enes s	HOUCH BE NOSTONE	P
Additional con	ments on the N	Master Plan R	evision or ab	out issues th	at should be studied:_	
Additional con	nments on the M	Master Plan R	evision or ab	out issues the	at should be studied:	nief,
Additional con	may be submitted v	Master Plan R	evision or ab	out issues the	tention to: Dana Coburn, Ch. O. Box 867, Little Rock, AR 7	nief,
Comments Environmental	may be submitted via Branch, Planning a Fax: (501	via mail, email, fand Environment) 324-5605, Ema	evision or ab	out issues the website with at Rock District, PasterPlan@usace	tention to: Dana Coburn, Ch. O. Box 867, Little Rock, AR 7	nief, 72203
Comments Environmental	may be submitted via Branch, Planning a Fax: (501	via mail, email, fand Environment) 324-5605, Ema	evision or ab	out issues the website with at Rock District, PasterPlan@usace	tention to: Dana Coburn, Ch. O. Box 867, Little Rock, AR 7	nief, 72203
Additional con Comments Environmental	may be submitted via Branch, Planning a Fax: (501	via mail, email, fand Environment) 324-5605, Ema	evision or ab	out issues the website with at Rock District, PasterPlan@usace	tention to: Dana Coburn, Ch. O. Box 867, Little Rock, AR 7	nief, 72203



Please use this form to respond to the following three questions that will be asked in this workshop. You may also use this form to provide additional comments about how you would like to see the Bull Shoals Lake Master Plan revised or on the issues that should be studied before a decision is made on Master Plan revisions.

	m extra form and sen					
PIIVE	acy Ac	t OF F	9/4,	o U.S	.C. § 55	Za(D)
A						
E						
		Access to the second		1 1		
15. No	LARGE I W ROATI	SUREDURES	NON	EW CAR	THE ROUNDS	AVIT
What about B	ull Shoals Lake	is most impo	rtant to you?	What is the I	east important to yo	nu?
THE M	OST IMP	ORTAN	T IS P	RESERV	ING WHAT	we
PRESEN	TLY HA	UE, TH	E LEAS	TIMPO,	ETANT KIL	CREASING
AREAS	FOR MO	RE UIS	ITATIO	U. 167	r's COUSTRY.	E, NOT
WORKY	ABOUT	MAKIN	MONE	· Y		
				>		
What changes	s, if any, would $ARFAS$	you like to se	e at the lake	EE BOA	TOOCKS S	ANY
ASIDE	AREAS F	OR WA	TER SKI	UG. WA	LKE BOARDIM	JE AND
PFR SO	NAI WA	TERCRE	AFT.	1		
Additional cor	mments on the	Master Plan F	Revision or at	out issues th	at should be studied	11)481
					ERSAND CAM	
THEY D	D NOT R	ESPECT	THEIR	SFAUTY	. THE ROADS	EANA
WATER	BECONK	THEIR	TRASH	PANS	THE WATE	RSAND
LANDS	ARE CL	EAN AN	D BEAL	ITIFUL	. LET'S KE	EP
746M	THAT	UAY.				
	l Branch, Planning a		tal, USACE, Little	Rock District, P.	tention to: Dana Coburn, O. Box 867, Little Rock, A	
			: http://go.usa.g	A STATE OF THE STA		
Written c	omments must be				itted by September 30, 20	014,
Age	18 – 29	30 – 40	41-50	51 – 64	65 and older	
(optional)						



Please use this form to respond to the following three questions that will be asked in this workshop. You may also use this form to provide additional comments about how you would like to see the Bull Shoals Lake Master Plan revised or on the issues that should be studied before a decision is made on Master Plan revisions.

Feel free to take an extra form and send it back by September 30, 2014, to USACE at the addresses below.

How would yo	u like to see Bu	II Shoals Lake	e in 20 years?		
			100 0	HANGES	
What about B	Ull Shoals Lake	is most impo	rtant to you?	What is the le	east important to you?
	LEAST OF	/MPOR RESO	RTS D	S DE	VELOPMENT IEAR THE LIAKE
What changes	s, if any, would	you like to se	e at the lake?	PRIVATE	DOCKS
Additional cor	nments on the	Master Plan F	Revision or ab	out issues th	at should be studied:
Comments Environmenta	I Branch, Planning a	and Environmen 1) 324-5605, Em	tal, USACE, Little ail: <u>CESWL-BSM</u> a	Rock District, P. sterPlan@usace	tention to: Dana Coburn, Chief, O. Box 867, Little Rock, AR 72203.
			e: http://go.usa.g		
Written c	omments must be	postmarked, e-r	nailed, faxed, or	otherwise subm	itted by September 30, 2014.
Age	18 – 29	30 - 40	41-50	51 - 64	65 and older
(optional)					



Please use this form to respond to the following three questions that will be asked in this workshop. You may also use this form to provide additional comments about how you would like to see the Bull Shoals Lake Master Plan revised or on the issues that should be studied before a decision is made on Master Plan revisions.

Feel free to take an extra form and send it back by September 30, 2014, to USACE at the addresses below.

IT STAY	the same	HS IT IS	NOW. Qu	LET and a	good FAMILY FRIEND
LAKE 10	TAKE YOUR	CHILDREN			
What about I	Bull Shoals Lake	is most impo	ortant to you?	What is the le	east important to you?
TUE LES	NOT CROWL	DDD, 600	D HISHING	* WATER (JUALITY. I LOVE THE LAKE
THE WA	y IT IS	10 me	13 70	NOTHING.	I LOKE THE KAKE
What change	s, if any, would	you like to se		The same of	,
Additional co		Master Plan F	Revision or al	oout issues tha	ot should be studied:
Additional co	mments on the I	Master Plan F ND FLOOD via mail, email, f and Environmen	Revision or all PLAN ax or the projectal, USACE, Little	t website with att	ention to: Dana Coburn, Chief, D. Box 867, Little Rock, AR 72203.
Additional co	mments on the I	Master Plan F ND FLOOD via mail, email, f and Environmen) 324-5605, Ema	Revision or all PLAN ax or the projectal, USACE, Little	t website with atter Rock District, P.C.	ention to: Dana Coburn, Chief, D. Box 867, Little Rock, AR 72203.
Additional co	mments on the I QUALITY N may be submitted val Branch, Planning a Fax: (501	Master Plan F ND FLOOD Via mail, email, f and Environmen 324-5605, Ema	Revision or all PLAN ax or the projectal, USACE, Little ail: CESWL-BSMate: http://go.usa.g	t website with attended Rock District, P.CasterPlan@usace.	ention to: Dana Coburn, Chief, D. Box 867, Little Rock, AR 72203.
Additional co	mments on the I QUALITY N may be submitted val Branch, Planning a Fax: (501	Master Plan F ND FLOOD Via mail, email, f and Environmen 324-5605, Ema	Revision or all PLAN ax or the projectal, USACE, Little ail: CESWL-BSMate: http://go.usa.g	t website with attended Rock District, P.CasterPlan@usace.	ention to: Dana Coburn, Chief, D. Box 867, Little Rock, AR 72203.



Please use this form to respond to the following three questions that will be asked in this workshop. You may also use this form to provide additional comments about how you would like to see the Bull Shoals Lake Master Plan revised or on the issues that should be studied before a decision is made on Master Plan revisions.

Feel free to take an extra form and send it back by September 30, 2014, to USACE at the addresses below.

	as undeveloped shoreline. There are stanting
	theo for approbs, massive docks and party boat
	water, healthy wildlife - shore and fish
beato - C	about seural issued - docks with housed - hor
	ull Shoals Lake is most important to you? What is the least important to you?
Day up	for siching & suimming
Least imp	ortant-lakelevels
What changes	, if any, would you like to see at the lake? Albun docks 40 be moved
aloser	to land moner if lake access available.
Claser 1	nonitorina campois & fires on holidays
dditional cor	nments on the Master Plan Revision or about issues that should be studied:
additional cor	re-wake bodyus
A	The second secon
Allow r	un enforcement & corp work closely regarding
A	un enforcement & corp work closely regarding
Allow r	un enforcement & corp work closely regarding
Allow r Local lo Shorely	may be submitted via mail, email, fax or the project website with attention to: Dana Coburn, Chief,
Allow r Local lo Shorely Comments	un enforcement & corp work closely regarding
Allow r Local lo Shorely	may be submitted via mail, email, fax or the project website with attention to: Dana Coburn, Chief, I Branch, Planning and Environmental, USACE, Little Rock District, P.O. Box 867, Little Rock, AR 72203
Allous r Local lo Shorely Comments Environmenta	may be submitted via mail, email, fax or the project website with attention to: Dana Coburn, Chief, Branch, Planning and Environmental, USACE, Little Rock District, P.O. Box 867, Little Rock, AR 72203 Fax: (501) 324-5605, Email: CESWL-BSMasterPlan@usace.army.mil
Allous r Local lo Shorely Comments Environmenta	may be submitted via mail, email, fax or the project website with attention to: Dana Coburn, Chief, I Branch, Planning and Environmental, USACE, Little Rock District, P.O. Box 867, Little Rock, AR 72203 Fax: (501) 324-5605, Email: CESWL-BSMasterPlan@usace.army.mil Website: http://go.usa.gov/5hGF



Privacy	Act of	1974.	5 U.	S.C. 8	§ 552a(b)
·······································	, tot 01	,	O O .	O.O.	5 CCLa	

				21	
Annual Control of the	ou like to see Bu	III Shoals Lak			eline remain
under	1 eloped	asit	is Nou). DO V	not allow condes
or of	her Com	mercia	1 der	Come	at on the lake
Develo	pment a	12 +3	3 Corp	5 Canp	Sround 1 Boat Dock
2 curps	between	9 125	A Day	n (eit	ler shove)
Develo	pormit	we can	ping a	en > b	out in only on upper
What about B	ull Shoals Lake	is most impo	rtant to you?	What is the	least important to you?
act & Ko	enial th	e show	And the second s	indeve	A SOURCE OF THE
951 7 150	7 9	3,400			4 1 1 100,
			0.0	10.	1011 1 1 10000
1951 E	nowagu	y av a	llowin	Comy	version develor
	/	valor	2 The	Show	2 live
What changes	s, if any, would	vou like to se	e at the lake	More	liberal allowing
1000	owners	The second secon	And the second s	odes to	their avone 4 6
Expund	areas a	llowin	works	laut c	eineral APS trick
new do	de novim		FSS we for	is solid	never to each very
Additional	2 1	- /	71.7	E114 Fd	at should be studied:
Allen		duner		denla	no walse
12 NOVE	3/1	20-	> 10	acpia	Josk -
V/10/0	of willing	N 20-	30 y av.	12.00	acces.
Coro	s & Locas	1/ cont	-C/1-	10.000	forcement work.
Mon	2	antor CI	4 laws	/ vule	re' Shoneline vules
-		**	1	V L	V - 3 J V Q I - I I - C - C - C - C - C - C - C - C
	Control of the contro	Market Street Control of the Control			ttention to: Dana Coburn, Chief,
Environmenta			tai, USACE, Little ail: CESWL-BSMa		O. Box 867, Little Rock, AR 72203.
	Fax: (501				e.army.mii
		Website	: http://go.usa.g	gov/5hGF	
Written o	comments must be j	postmarked, e-n	nailed, faxed, or	otherwise subm	itted by September 30, 2014.
Age	18 – 29	30 – 40	41 – 50	51 – 64	65 and older
(optional)					
AT PERSONAL					



Please use this form to respond to the following three questions that will be asked in this workshop. You may also use this form to provide additional comments about how you would like to see the Bull Shoals Lake Master Plan revised or on the issues that should be studied before a decision is made on Master Plan revisions.

	cy Act	of 19	74, 5	U.S.C	C. § 552a(b
TO SEE STATE OF THE PARTY OF TH	like to see Bu 1041 Tema lake as		FS DUY		will be well would like to not many you
Most i	MoHant MoHant Atappin	is it's	Table To	setting Korl	east important to you? . Not having the Ke of the Oeark Would Say lake
private	one to	It don	e at the lake? e plope! se a b		albwance for 13 no leason
Additional con		Master Plan R	11 -	out issues th	at should be studied:
	Branch, Planning a	ind Environment) 324-5605, Ema		Rock District, P sterPlan@usace	tention to: Dana Coburn, Chief, O. Box 867, Little Rock, AR 7220: army.mil
Written co	omments must be p	oostmarked, e-n	nailed, faxed, or	otherwise subm	itted by September 30, 2014.
Age (optional)	18-29	30 – 40	41-50	51 - 64	65 and older



Please use this form to respond to the following three questions that will be asked in this workshop. You may also use this form to provide additional comments about how you would like to see the Bull Shoals Lake Master Plan revised or on the issues that should be studied before a decision is made on Master Plan revisions.

Feel free to take an extra form and send it back by September 30, 2014, to USACE at the addresses below.

1111		I Shoals Lake	in 20 years?	Last NES	noin a clean	heat
with To	und engi	7	turbing	the ge	aceful lake	2 6 6 6 6
What about Bu Control Lake Not al	toke Og	lacks.	Not all	What is the le	east important to you to be come bearing	? £ fiße tiful
What changes	if any, would y	ou like to see	e at the lake?			
	, , ,					_
					at should be studied:	
					at should be studied:	
Additional con	ments on the N	Master Plan R	evision or ab	out issues the	tention to: Dana Coburn, O. Box 867, Little Rock, Al	Chief,
Additional con	ments on the N	via mail, email, fa nd Environment) 324-5605, Ema	evision or ab	t website with at Rock District, PasterPlan@usace	tention to: Dana Coburn, O. Box 867, Little Rock, Al	Chief,
Additional con Comments Environmenta	may be submitted v Branch, Planning a Fax: (501	via mail, email, fa and Environment) 324-5605, Ema Website	ax or the project tal, USACE, Little iil: CESWL-BSMa	t website with at Rock District, P. RosterPlan@usace	tention to: Dana Coburn, O. Box 867, Little Rock, Al	Chief, R 72203.
Additional con Comments Environmenta	may be submitted v Branch, Planning a Fax: (501	via mail, email, fa and Environment) 324-5605, Ema Website	ax or the project tal, USACE, Little iil: CESWL-BSMa	t website with at Rock District, P. RosterPlan@usace	tention to: Dana Coburn, O. Box 867, Little Rock, Al .army.mil	Chief, R 72203.



Please use this form to respond to the following three questions that will be asked in this workshop. You may also use this form to provide additional comments about how you would like to see the Bull Shoals Lake Master Plan revised or on the issues that should be studied before a decision is made on Master Plan revisions.

Feel free to take an extra form and send it back by September 30, 2014, to USACE at the addresses below.

1						
How would you Keep it	like to see Bu like it is				e,	
-0-						
most impor	tanti W	e Karak	and sai	Small sa	east important to yo 160ats (14')	
and enjox	the pris	stine view	vs and g	ood wate	er quality, also	5 SWIMMI
least impor		tracting	more po	wer-boat	users and	
What changes,	if any, would se the po	you like to se	e at the lake above 65	Few 9 ft.	nen boat doc	ks.
Keep use	FREE a	t the s	pring Cre	ek Acces	at should be studied s area on Hh picnic/campin	Hwy
Watch for	pollution	especial	ly from t	he Branso	n area upstr	eam.
	Branch, Planning a	and Environmen	tal, USACE, Little		tention to: Dana Coburn, O. Box 867, Little Rock, A .army.mil	
		Website	e: http://go.usa.	gov/5hGF		
Written co	mments must be	postmarked, e-r	mailed, faxed, or	otherwise subm	itted by September 30, 20	014.
Age (optional)	18 – 29	30 – 40	41 – 50	51-64	65 and older	



Please use this form to respond to the following three questions that will be asked in this workshop. You may also use this form to provide additional comments about how you would like to see the Bull Shoals Lake Master Plan revised or on the issues that should be studied before a decision is made on Master Plan revisions.

Feel free to take an extra form and send it back by September 30, 2014, to USACE at the addresses below.

	u like to see Bu	II Shoals I ak	e in 20 years	21 10	maintain it's rank
					1st in 20 years.
2. Rem	ain a wa			g lake,	not a" Play Lake"
		+- I v		ot like +	east important to you? 0 Sces Low Density
What changes	, if any, would y	you like to se	e at the lake	None	
Additional con					at should be studied: 501L
EROSION"	" Land t	seing 50	old too c	lose to	lake Waters Sor cattle
EROSION"	" Land t	rees bei	nd too c	lose to	
EROSION' Grazing. It's way to	" = Land t	rees bei	ng remove	Lose to d - event	lake Waters Sor cattle
EROSION' grazing. It's way to Are ther the Lat	E Land k With manyt othe lake; e restrict sy Waters	neing 50 rees bei now we h	ng remove nave Pol these d	lose to d - event LUTION! evelopme	lake Waters Sor cattle wally drainage will Sind
EROSION OF AFE THE Late	with many to the lake; e restrict waters may be submitted v Branch, Planning a	new we have some some some some some some some som	ng remove nave Pol these d	lose to d - eventi LUTION! evelopme t website with at	tention to: Dana Coburn, Chief, O. Box 867, Little Rock, AR 72203.
EROSION OF AFE THE Late	with many to the lake; e restrict waters may be submitted v Branch, Planning a	now we have some some some some some some some som	ng remove nave Pol these d	LUTION! EVELOPME t website with at Rock District, P. esterPlan@usace	tention to: Dana Coburn, Chief, O. Box 867, Little Rock, AR 72203.
EROSION Grazing. It's way to Are ther the Lat Comments r Environmental	with many to the lake; e restrict Sy Waters may be submitted v Branch, Planning a Fax: (501)	nowl we have being sons sons sons sons sons sons sons so	ng remove Polyman Poly	LOSE TO IN - EVENT LUTION ! EVELOPME t website with at e Rock District, P. isterPlan@usace gov/5hGF	tention to: Dana Coburn, Chief, O. Box 867, Little Rock, AR 72203.
EROSION Grazing. It's way to Are ther the Lat Comments r Environmental	with many to the lake; e restrict Sy Waters may be submitted v Branch, Planning a Fax: (501)	nowl we have being sons sons sons sons sons sons sons so	ng remove Polyman Poly	LOSE TO IN - EVENT LUTION ! EVELOPME t website with at e Rock District, P. isterPlan@usace gov/5hGF	tention to: Dana Coburn, Chief, O. Box 867, Little Rock, AR 72203.



Please use this form to respond to the following three questions that will be asked in this workshop. You may also use this form to provide additional comments about how you would like to see the Bull Shoals Lake Master Plan revised or on the issues that should be studied before a decision is made on Master Plan revisions.

Feel free to take an extra form and send it back by September 30, 2014, to USACE at the addresses below.

						- 1
How would y	ou like to see Bu	III Shoals Lak	e in 20 years	ATA	east us pris	tine + clear
					ven cleaner -	+ more
					year long.	t love
	n water + na			-		NaIK W
Bull Show	lmost everya	ay and I	eury appi	eciale in	re unique peau	ay of
	Bull Shoals Lake Water Na				least important to y	ou?
No	Commercial	Develop	ment th	at threa	tens Bull Sh	oals
La	Ke-Especia	ally in th	e North	ast Arm	n in Missour	7
	s, if any, would	The state of the s		ranty of	the Lake	
Additional co	other Lake	s that had	Le more c	ommercia	at should be studied	
becaus			platively			150
have	the Vision	/ /	11	1 1 -		& back
once l	thas been	1 11		develope	7	cialized
	al Branch, Planning a	and Environmen		Rock District, P	ttention to: Dana Coburn O. Box 867, Little Rock, a garmy.mil	
		Website	: http://go.usa.g	ov/5hGF	Truce	7-4.
Written	comments must be	postmarked, e-n	nailed, faxed, or	otherwise subm	itted by September 30, 2	2014.
Age	18 – 29	30 – 40	41 – 50	51 - 64	65 and older	
(optional)						



Please use this form to respond to the following three questions that will be asked in this workshop. You may also use this form to provide additional comments about how you would like to see the Bull Shoals Lake Master Plan revised or on the issues that should be studied before a decision is made on Master Plan revisions.

Privacy Act of 1974,	, 5 U.S.C. § 552a(b
----------------------	---------------------

					a particular of the contract
How would you					
with no	NEW PACK	-			Littes & would
like to s	EE High	DENSITY	LECKED	tion KEP	t to A minimum
or, if fo	ssible,	REduce	d.		
important	tome is	Keeping.	the lake	and was	east important to you? Most
AS PRISTE	ve as pos		cention.	00 IT	used for activities
Vegetation Sprotus	E MANAGE	ment !	PREA, AN	VASAE	should Wildlife
LEAST Impor	CYANT=HI	gh Densi	ty Kecke	ofical ,	sabhorent to mE.
			/		Id Like to see
					REZONED to Not
		EVER 60	- hours		
Additional com	ments on the l	Macter Plan F	Pevision or al	out issues th	at should be studied:
					d the loke protected
	well do I o			and the second second	
	of dock -				
	reciplist.				
the wat	/ /	and Bull	-1.	1 ake 25	a water supply
	nay be submitted of Branch, Planning a	via mail, email, f and Environmen	ax or the projectal, USACE, Little		ttention to: Dana Coburn, Chief, .O. Box 867, Little Rock, AR 72203.
		Website	e: http://go.usa.	gov/5hGF	
Written co	mments must be	postmarked, e-n	nailed, faxed, or	otherwise subm	nitted by September 30, 2014.
Age	18 – 29	30 – 40	41-50	51 – 64	65 and older
PALIE.					
(optional)	10 23	30-40	71 30	31 04	OS and older



Please use this form to respond to the following three questions that will be asked in this workshop. You may also use this form to provide additional comments about how you would like to see the Bull Shoals Lake Master Plan revised or on the issues that should be studied before a decision is made on Master Plan revisions.

Feel free to take an extra form and send it back by September 30, 2014, to USACE at the addresses below.

	IN VOLVEME						
Mare h	andicap aco	cess to Lake	Makel	t farende	y for t	ounists,	busines
	ull Shoals Lake		Charles and the second			ortant to ye	ou?
What changes しなどを ひん	s, if any, would	you like to see	e at the lake?	No EPA than the	I WOU EPA	uld Rath	ER SEE
Additional cor	nments on the	Master Plan R w.Ke alone		out issues th			1:
_w wy							
Comments	may be submitted I Branch, Planning a Fax: (501		al, USACE, Little	Rock District, P.	O. Box 867		
Comments	Branch, Planning a Fax: (501	and Environment) 324-5605, Ema Website	al, USACE, Little il: <u>CESWL-BSMa</u> : http://go.usa.g	Rock District, P. sterPlan@usace ov/5hGF	O. Box 867 .army.mil	, Little Rock,	AR 72203.
Comments	I Branch, Planning	and Environment) 324-5605, Ema Website	al, USACE, Little il: <u>CESWL-BSMa</u> : http://go.usa.g	Rock District, P. sterPlan@usace ov/5hGF	O. Box 867 .army.mil	, Little Rock,	AR 72203.



Please use this form to respond to the following three questions that will be asked in this workshop. You may also use this form to provide additional comments about how you would like to see the Bull Shoals Lake Master Plan revised or on the issues that should be studied before a decision is made on Master Plan revisions.

Privacy Act of 1974, 5 U.S.C. §	§ 552a(b)

How would you	egger than	now with	usage tha	4	d like force the	lake as
Sa Crowder buffer 20	ne.	it is dime	aished. U	locluttere	d'shortine. Phe	a 1 thy
What about Bu	. / / /	is most impo flora + fai		What is the I	east important to you	1?
		F-F-D &		0.000		
	d plan the		er issues		th other partner septic tanks to	ns for Ther
Additional com	J	Manhan Dian I				
					at should be studied:	
7 1 1	proven reci		1 1 1 1 1	se viable i	atties that have	a real
0 1 1	n	1 1 m		nh II		
Comments m	Branch, Planning a	via mail, email, f and Environmen	ax or the project	website with at	tention to: Dana Coburn, (O. Box 867, Little Rock, AR .army.mil	
		Website	e: http://go.usa.	gov/5hGF		
Written co	mments must be	postmarked, e-r	nailed, faxed, or	otherwise subm	itted by September 30, 20	14.
Age	18 – 29	30 – 40	41 – 50	51 – 64	65 and older	



Please use this form to respond to the following three questions that will be asked in this workshop. You may also use this form to provide additional comments about how you would like to see the Bull Shoals Lake Master Plan revised or on the issues that should be studied before a decision is made on Master Plan revisions.

Feel free to take an extra form and send it back by September 30, 2014, to USACE at the addresses below.

		II Shoals Lake	1 1		1 1
Bull Shoals		- Pr			enty Regional Water
District, TI			is critical		
to protect 4	he public A	/	would li	e To see I	Dater quelity stay at
160st as goo	d as 1+ 15	now or b	etter.		-
	Il Shoals Lake			What is the I	east important to you?
			a at the lake	,	
What changes,	if any, would y	1 1 1			to a materilial alon
What changes, Work with	other stake	holders a	and parti	ers to cre	rate a watershed plan
What changes, Work with that addre	1. 1 1	holders a like failing	nd partn	ers to cre tanks and	ate a watershed plan
Work with that addre water gual	other stake esses issues ity in Bull	holders a like faili Sheals Lat	and parta	ers to cre tanks and s Confined	Animal Feeding Operation
Work with that addre water gual	other stake esses issues ity in Bull	holders a like faili Sheals Lat	and parta	ers to cre tanks and s Confined	ate a watershed plan other threats to Animal Feeding Operation at should be studied:
Work with that addre water gual	other stake esses issues ity in Bull	holders a like faili Sheals Lat	and parta	ers to cre tanks and s Confined	Animal Feeding Operation
Work with that addre water gual	other stake esses issues ity in Bull	holders a like faili Sheals Lat	and parta	ers to cre tanks and s Confined	Animal Feeding Operation
Work with that addre water gual	other stake esses issues ity in Bull	holders a like faili Sheals Lat	and parta	ers to cre tanks and s Confined	Animal Feeding Operation
Work with that addre water gual	other stake esses issues ity in Bull	holders a like faili Sheals Lat	and parta	ers to cre tanks and s Confined	Animal Feeding Operation
Work with that addre water gual has farms p Additional com	other Stake SSES 15548 The In Bull Odultry barns ments on the 1 Branch, Planning a	helders a like faili Sheals Lal etc) and p Master Plan R	and parting septic Revision or above tal, USACE, Little	ers to cre tanks and s Confined out issues the	Animal Feeding Operation at should be studied: ttention to: Dana Coburn, Chief, O. Box 867, Little Rock, AR 72203.
Work with that addre water qual they forms p Additional com	other Stake SSES 15548 The In Bull Odultry barns ments on the 1 Branch, Planning a	via mail, email, fand Environment	ax or the project	ers to cre tanks and s Confined cout issues the website with a Rock District, P	Animal Feeding Operation at should be studied: ttention to: Dana Coburn, Chief, O. Box 867, Little Rock, AR 72203.
Comments m	nay be submitted of Fax: (501	via mail, email, fand Environment 1) 324-5605, Ema	ax or the project tal, USACE, Little ail: CESWL-BSMa e: http://go.usa.g	website with an Rock District, Planter Blanter	Animal Feeding Operation at should be studied: ttention to: Dana Coburn, Chief, O. Box 867, Little Rock, AR 72203. e.army.mil
Work with that addre water gual the farms r Additional com Comments m Environmental B	nay be submitted of Fax: (501	via mail, email, fand Environment 1) 324-5605, Ema	ax or the project tal, USACE, Little ail: CESWL-BSMa e: http://go.usa.g	website with an Rock District, Planter Blanter	Animal Feeding Operation at should be studied: ttention to: Dana Coburn, Chief, O. Box 867, Little Rock, AR 72203.
Work with that addre water gual the farms r Additional com Comments m Environmental B	nay be submitted of Fax: (501	via mail, email, fand Environment 1) 324-5605, Ema	ax or the project tal, USACE, Little ail: CESWL-BSMa e: http://go.usa.g	website with an Rock District, Plaster Plan@usace	Animal Feeding Operation at should be studied: ttention to: Dana Coburn, Chief, O. Box 867, Little Rock, AR 72203. e.army.mil



Please use this form to respond to the following three questions that will be asked in this workshop. You may also use this form to provide additional comments about how you would like to see the Bull Shoals Lake Master Plan revised or on the issues that should be studied before a decision is made on Master Plan revisions.

Privacy Act of 1974,	5 U.S.C. § 552a(b)
----------------------	--------------------

THE LAI	CS RSMA	IN 05	IT 15.	1 BEL12	LD LIKE TO SEE EVE THERE IS N COMMERCIAL ELINE.
What about B	ull Shoals Lake	is most impo	ertant to you?	What is the I	east important to you?
COMMER THESE	RUALITIE	+ SHOU	4D BE 4	LIMITE	D TO MAINTAIN
What changes	s, if any, would	you like to se	ee at the lake		
Additional cor	nments on the	Master Plan I	Revision or al	oout issues th	at should be studied:
	Branch, Planning	and Environmen		Rock District, P.	tention to: Dana Coburn, Chief, O. Box 867, Little Rock, AR 72203. army.mil
			e: http://go.usa.g	-144 7015 401	
Written c	omments must be	postmarked, e-r	nailed, faxed, or	otherwise subm	itted by September 30, 2014.
Age	18 – 29	30 – 40	41 – 50	51 – 64	65 and older
(optional)				\otimes	



Please use this form to respond to the following three questions that will be asked in this workshop. You may also use this form to provide additional comments about how you would like to see the Bull Shoals Lake Master Plan revised or on the issues that should be studied before a decision is made on Master Plan revisions.

Feel free to take an extra form and send it back by September 30, 2014, to USACE at the addresses below.

Privacy Act of 1974, 5 U.S.C. § 552a(b)

How would y	ou like to see Bu	ull Shoals Lak	e in 20 years Bull 51	roals hal	se as it is no	ow.
	n. II 61 1- 1 - 1			Miles in the I		
					east important to you?	
	es, if any, would see no need	A CONTRACTOR MANAGEMENT OF THE PARTY OF THE				
Additional co	omments on the	Master Plan F	Revision or at	oout issues th	at should be studied:	
					tention to: Dana Coburn, Chi O. Box 867, Little Rock, AR 72	
Environment				asterPlan@usace		.203.
		Website	e: http://go.usa.	gov/5hGF		
Written	comments must be	postmarked, e-n	mailed, faxed, or	otherwise subm	itted by September 30, 2014.	
Age	18 – 29	30 – 40	41 – 50	51 – 64	65 and older	

(optional)



Please use this form to respond to the following three questions that will be asked in this workshop. You may also use this form to provide additional comments about how you would like to see the Bull Shoals Lake Master Plan revised or on the issues that should be studied before a decision is made on Master Plan revisions.

Privac	y Act o	f 1974	., 5 U.S	S.C. §	552a(b)	
'						9
1						
How would yo	u like to see Bu	Il Shoals Lak	e in 20 years?	The	Same	
- haue	10 MO- 0	vangxs				
What about Bu	ull Shoals Lake	is most impo	rtant to you?	What is the le	east important to you?	
Most I	sportant:	Very	Few Pec	ple, Per	re and quiet,	
	MOORTANT!	I the	ik every	thing is	insortant on	
	Bull	Shoals	to Keep	il the	way it is	
What changes	, if any, would	you like to se	e at the lake?	Nos	UEB	
			-	100		
Additional con	nments on the I	Master Plan R	Revision or ab	out issues th	at should be studied:_	
Comments	may be submitted v	via mail, email, f and Environmen	ax or the project	website with at Rock District, P.	tention to: Dana Coburn, Ch O. Box 867, Little Rock, AR 7	nief, 72203.
	Fax: (501) 324-5605, Ema	ail: CESWL-BSMa	sterPlan@usace	.army.mil	
			e: http://go.usa.g		itted by Fantambar 30, 201	Λ
Written c	omments must be	postmarked, e-n	nailed, faxed, or	otnerwise subm	itted by September 30, 2014	***
Age	18 – 29	30 – 40	41 – 50	51 – 64	65 and older	
(optional)						



Please use this form to respond to the following three questions that will be asked in this workshop. You may also use this form to provide additional comments about how you would like to see the Bull Shoals Lake Master Plan revised or on the issues that should be studied before a decision is made on Master Plan revisions.

Priva	cy Act	of 19	974, 5	U.S.	C. § 552a(b
How would yo	u like to see Bu		e in 20 years	r rey	y much same
What about Bi	ull Shoals Lake	is most impo	rtant to you?	What is the I	east important to you?
A 90 Not v	ery 11	mily	recm	Rankjan	hare line. I appartunity
Additional con	nments on the	Master Plan I	Revision or ab	oout issues th	at should be studied:
	Branch, Planning	and Environmen	tal, USACE, Little		tention to: Dana Coburn, Chief, O. Box 867, Little Rock, AR 72203. .army.mil
220-27			e: http://go.usa.	- Strong Strong	
Written co	omments must be	postmarked, e-r	mailed, faxed, or	otherwise subm	itted by September 30, 2014.
Age (optional)	18 – 29	30 – 40	41 - 50	51-64	65 and older



Please use this form to respond to the following three questions that will be asked in this workshop. You may also use this form to provide additional comments about how you would like to see the Bull Shoals Lake Master Plan revised or on the issues that should be studied before a decision is made on Master Plan revisions.

Feel free to take an extra form and send it back by September 30, 2014, to USACE at the addresses below.

How would you	ou like to see Bu	ill Shoals Lak	e in 20 years	? Zebi	ies + Profes	Tee!
events		0				
A Consi		ter Levi	el. Boa		east important to y	
What changes <u>to elem</u> Missouri	inating Z	you like to se Zebra Mu	e at the lake	An agre- More Ca	ssive approach	ch
	mments on the			[11] [1] 사용하시아 [1] 나타는 시대 [1] 사고 (1) [1] [1] [1]	at should be studie	ed:
Set no	more the	n 2 Pow	ex Pool /	vels for	a Calender Y	ear.
Comments	Branch, Planning a	via mail, email, f and Environmen	ax or the projec tal, USACE, Little	t website with at	tention to: Dana Cobur O. Box 867, Little Rock	
		Website	: http://go.usa.	gov/5hGF		
Written co	omments must be	postmarked, e-n	nailed, faxed, or	otherwise subm	itted by September 30,	2014.
Age (optional)	18 – 29	30 - 40	41 – 50	51-64	65 and older	



Please use this form to respond to the following three questions that will be asked in this workshop. You may also use this form to provide additional comments about how you would like to see the Bull Shoals Lake Master Plan revised or on the issues that should be studied before a decision is made on Master Plan revisions.

Feel free to take an extra form and send it back by September 30, 2014, to USACE at the addresses below.

30 - 40

Age (optional)

Privacy Act of 1974, 5 U.S.C. § 552a(b)

BUATS	RAMIDS & WITH TIE UP DOCKS.
THE U	ull Shoals Lake is most important to you? What is the least important to you?
AS GI	LEAN AS 11 WAS ABOUT 10 YRS AGO
hat changes	IF WAY IT IS NOT LAKE OU ORANKS
MAKK	DANGER SPOTS WITH BOYES
dditional cor	nments on the Master Plan Revision or about issues that should be studied: NEW PARKS ON BIG CHER IT WOULD
RESUR AS WH	ETS : BOOK ON BOAT DOCK ROOKES. TOO DIN
Comments Environmenta	may be submitted via mail, email, fax or the project website with attention to: Dana Coburn, Chief, I Branch, Planning and Environmental, USACE, Little Rock District, P.O. Box 867, Little Rock, AR 72203. Fax: (501) 324-5605, Email: CESWL-BSMasterPlan@usace.army.mil
	Website: http://go.usa.gov/5hGF
	comments must be postmarked, e-mailed, faxed, or otherwise submitted by September 30, 2014.

41 - 50

51 - 64

65 and older



Please use this form to respond to the following three questions that will be asked in this workshop. You may also use this form to provide additional comments about how you would like to see the Bull Shoals Lake Master Plan revised or on the issues that should be studied before a decision is made on Master Plan revisions.

Feel free to take an extra form and send it back by September 30, 2014, to USACE at the addresses below.

Privacy Act of 1974,	5 U.S.C. § 552a(b)
----------------------	--------------------

How would you like to see Bull Shoals Lake in 20 years? I WOULD LIKE IT TO BE
THE WAY IT IS NOW. PUBLIC ACCESS & WASE THE SAME ON INCREMIED. SOME OF THE KAUNCH ACCESSES COULD USE
BIGGEN BETTEN PANKING AREAS. THE SWIM AREAS AT
THE LAUNCH SITES QUID BE BIGGER, ALSO
What about Bull Shoals Lake is most important to you? What is the least important to you?
THAT THE LAKE ALWAYS BE ACCESSIBLE TO THE PUBLIC WHOSE TAXES SUPPOSET IT. MOST IMPORTANT IS TO KEE THE EPA OUT OF ANY ACTIVITY CONCERNING BULL
WHOSE TAXES SUPPORT IT MOST IMPERTANT IS TO KEE
SHOALS LAKE.
What changes, if any, would you like to see at the lake?
Comments may be submitted via mail, email, fax or the project website with attention to: Dana Coburn, Chief, Environmental Branch, Planning and Environmental, USACE, Little Rock District, P.O. Box 867, Little Rock, AR 72203. Fax: (501) 324-5605, Email: CESWL-BSMasterPlan@usace.army.mil
Website: http://go.usa.gov/5hGF
Written comments must be postmarked, e-mailed, faxed, or otherwise submitted by September 30, 2014.

65 and older

Age

(optional)

18 - 29

30 - 40



Please use this form to respond to the following three questions that will be asked in this workshop. You may also use this form to provide additional comments about how you would like to see the Bull Shoals Lake Master Plan revised or on the issues that should be studied before a decision is made on Master Plan revisions.

Feel free to take an extra form and send it back by September 30, 2014, to USACE at the addresses below.

Privacy	/ Act of	1974.	5 U.S.C.	§ 552a(b)
		,		3 3 3 3 3 4 (15)

The Charles	and clean as it is today	
What about B	Bull Shoals Lake is most important to you? What is the least important to you?	,
Cleanline	is most in perfant conditions of Roods and accome hit to	-
of put in	is most important conditions of Roads and across bility	n'hi
What change		-
	on if non-control contille to non-status labora	
	es, if any, would you like to see at the lake?	
		rD.
	es, if any, would you like to see at the lake? name of public use acros - particularly at HH put in builful expense promise are that he has a let over y	ra
Mantan There is a	bentful expense piene are that has been at overy	ra
Mantan There is a		ra
Mantan There is a	bentful expense piene are that has been at overy	rh
Mantan There is a	bentful expense piene are that has been at overy	rh
Mantan There is a	bentful expense piene are that has been at overy	rh
Mantan Thecase and Additional con	mann of public use areas - particularly at HH put in been for process of come area. That has been at over your ments on the Master Plan Revision or about issues that should be studied:	r No
Mantan Thecase and Additional con	omments on the Master Plan Revision or about issues that should be studied:	
Mantan Thecase and Additional con	mann of public use areas - particularly at HH put in been for process of come area. That has been at over your ments on the Master Plan Revision or about issues that should be studied:	
Mantan There is a conditional	many be submitted via mail, email, fax or the project website with attention to: Dana Coburn, Chal Branch, Planning and Environmental, USACE, Little Rock District, P.O. Box 867, Little Rock, AR 7 Fax: (501) 324-5605, Email: CESWL-BSMasterPlan@usace.army.mil	
Mantan Thecase as Additional con Comments Environmenta	many be submitted via mail, email, fax or the project website with attention to: Dana Coburn, Chal Branch, Planning and Environmental, USACE, Little Rock District, P.O. Box 867, Little Rock, AR 7	72203.
Comments Environmenta	many be submitted via mail, email, fax or the project website with attention to: Dana Coburn, Chal Branch, Planning and Environmental, USACE, Little Rock District, P.O. Box 867, Little Rock, AR 7 Fax: (501) 324-5605, Email: CESWL-BSMasterPlan@usace.army.mil Website: http://go.usa.gov/5hGF	72203.
Comments Environmenta	many be submitted via mail, email, fax or the project website with attention to: Dana Coburn, Chal Branch, Planning and Environmental, USACE, Little Rock District, P.O. Box 867, Little Rock, AR 7 Fax: (501) 324-5605, Email: CESWL-BSMasterPlan@usace.army.mil Website: http://go.usa.gov/5hGF	72203.



Please use this form to respond to the following three questions that will be asked in this workshop. You may also use this form to provide additional comments about how you would like to see the Bull Shoals Lake Master Plan revised or on the issues that should be studied before a decision is made on Master Plan revisions.

Feel free to take an extra form and send it back by September 30, 2014, to USACE at the addresses below.

DEADEAT.	DUAL APENS	CHALLE	TION FRI	DATECICA	ILV DIANER	50 4
NECKERII	CREATE OVE	P - CEDINT	212	RAIEUICA	LLY PLACED	wh
	THE OVE	go - CPOVI	100			
What about B					east important to	
MAINTAI					WITHOUT BY	
					D BALANCE	
	200					
	s, if any, would y			the state of the s		
100000	LIVE TO	SEE	RECYCLIA	Ur BINS	· WHEREVER	_
	CONGREGAT				WHEREVER K UPS	2
PEOPLE	CONGREGAT	E WITH	MUDIC	IAAL PIC		
PEOPLE	CONGREGAT	E WITH	MUDIC	IAAL PIC	K UPS	
PEOPLE Additional con Comments	mments on the M	laster Plan R	Revision or ab	out issues the	at should be studied tention to: Dana Cobur O. Box 867, Little Rock	ed:
PEOPLE Additional con Comments	mments on the M	laster Plan R	Revision or ab	website with at Rock District, P.	at should be studied tention to: Dana Cobur O. Box 867, Little Rock	ed:
Additional con Comments Environmenta	mments on the M may be submitted vi I Branch, Planning at Fax: (501)	laster Plan R	ax or the project tal, USACE, Little iil: CESWL-BSMa	website with at Rock District, P. sterPlan@usace	at should be studied tention to: Dana Cobur O. Box 867, Little Rock	rn, Chief, , AR 72203.
Additional con Comments Environmenta	mments on the M may be submitted vi I Branch, Planning at Fax: (501)	laster Plan R	ax or the project tal, USACE, Little iil: CESWL-BSMa	website with at Rock District, P. sterPlan@usace	tention to: Dana Cobu O. Box 867, Little Rock	rn, Chief, , AR 72203.



Please use this form to respond to the following three questions that will be asked in this workshop. You may also use this form to provide additional comments about how you would like to see the Bull Shoals Lake Master Plan revised or on the issues that should be studied before a decision is made on Master Plan revisions.

Feel free to take an extra form and send it back by September 30, 2014, to USACE at the addresses below.

	10	130-11-01	JULY LIC	om cake	. commone	1104
					insy A	
TO EVENT	PRM ITJ.	SKI CO	3 - ralan	Γ(A*	
MOST /		E GENIS	RAFINA	FOR ARE	least important	
LEMST -	BLE IMPO	KRANT				
					R VIEWS	
Additional cor	nments on the I	Master Plan F	Revision or a	bout issues t	hat should be stu	ıdied:
Comments	may be submitted v	via mail, email, f	ax or the proje	ct website with a	attention to: Dana Co	burn, Chief,
Comments	may be submitted v I Branch, Planning a	via mail, email, f and Environmen) 324-5605, Em a	ax or the proje tal, USACE, Litt ail: CESWL-BSM	ct website with a le Rock District, lasterPlan@usac	attention to: Dana Co P.O. Box 867, Little R	burn, Chief,
Comments Environmenta	may be submitted v I Branch, Planning a Fax: (501	via mail, email, f and Environmen) 324-5605, Em a Web site	fax or the proje tal, USACE, Litt ail: CESWL-BSM e: http://go.usa	ct website with a le Rock District, lasterPlan@usad .gov/5hGF	attention to: Dana Co P.O. Box 867, Little R ce.army.mil	oburn, Chief, ock, AR 72203.
Comments Environmenta	may be submitted v I Branch, Planning a Fax: (501	via mail, email, f and Environmen) 324-5605, Em a Web site	fax or the proje tal, USACE, Litt ail: CESWL-BSM e: http://go.usa	ct website with a le Rock District, lasterPlan@usad .gov/5hGF	attention to: Dana Co P.O. Box 867, Little R	oburn, Chief, ock, AR 72203.
Comments Environmenta	may be submitted v I Branch, Planning a Fax: (501	via mail, email, f and Environmen) 324-5605, Em a Web site	fax or the proje tal, USACE, Litt ail: CESWL-BSM e: http://go.usa	ct website with a le Rock District, lasterPlan@usad .gov/5hGF	attention to: Dana Co P.O. Box 867, Little R ce.army.mil	oburn, Chief, ock, AR 72203.



Please use this form to respond to the following three questions that will be asked in this workshop. You may also use this form to provide additional comments about how you would like to see the Bull Shoals Lake Master Plan revised or on the issues that should be studied before a decision is made on Master Plan revisions.

Feel free to take an extra form and send it back by September 30, 2014, to USACE at the addresses below.

T-W	IPROVE EXIS	STING FACI	LITIES			
6	ean LAUNC	HING RAMI	@ HWYK			
	MOORI	E'S BEND C	CAMPFACIL	ITY (RE-O	PEN)	
1) WATE	R QUALITY -	RCITY H	DOWNSTRET	am From E	east important to BRANSON LANDI ALL OF THE SE	NG,
	SHING, RECK		ATTN6			
YST C	OMMERCIAL	DEVELOP	MEUT WEA	RGOVERN	MENT LAND	
	, if any, would	unu lika ta na	a at the lake?			
wnar changes	i. ir anv. would	vou like to se	e at the takes			
					IL HIEF	
	APROVEMENT			TING FAL	ILITIES	
Additional cor	APROVEMENT	G NPKEEP Master Plan R	OF EXIS		at should be stud	tied:
Additional cor	ments on the I	Master Plan R	Revision or ab	out issues the	at should be stud tention to: Dana Cob O. Box 867, Little Ro	ourn, Chief,
Additional cor	ments on the I	Master Plan R H WHAT IS via mail, email, frand Environment	Revision or ab IN PLACE ax or the project tal, USACE, Little ail: CESWL-BSMa	website with at Rock District, P	at should be stud tention to: Dana Cob O. Box 867, Little Ro	ourn, Chief,
Additional cor SA Comments Environmenta	mments on the I	Master Plan R H 10HAT IS via mail, email, frand Environment 1) 324-5605, Ema	Revision or ab AN PLACE ax or the project tal, USACE, Little ail: CESWL-BSMa e: http://go.usa.g	website with at Rock District, PsterPlan@usace	at should be stud tention to: Dana Cob O. Box 867, Little Ro	ourn, Chief, ck, AR 7220
Additional cor SA Comments Environmenta	mments on the I	Master Plan R H 10HAT IS via mail, email, frand Environment 1) 324-5605, Ema	Revision or ab AN PLACE ax or the project tal, USACE, Little ail: CESWL-BSMa e: http://go.usa.g	website with at Rock District, PsterPlan@usace	tention to: Dana Cob O. Box 867, Little Ro	ourn, Chief, ck, AR 7220



Please use this form to respond to the following three questions that will be asked in this workshop. You may also use this form to provide additional comments about how you would like to see the Bull Shoals Lake Master Plan revised or on the issues that should be studied before a decision is made on Master Plan revisions.

rivacy Act of 1974, 5 U.S.C. § 552a(b)

Feel free to take an extra form and send it back by September 30, 2014, to USACE at the addresses below.


E						-
How would you	I like to see Bu	III Shoals Lake も /imiT	e in 20 years		THE SAME	E AS IT IS
	for RECR	Estion, bu	t which		tyst be	
What about Bu MOST IMFO AS POSSIBLE	MANI: KE	is most impor	rtant to you?	What is the I	east importar	it to you? Dy Developm
LEAST : TI	t's All	important	to ME.			
What changes, to Mointai without	if any, would N PRESENT INCREASING	CORP. X	REDS THAT	7-		N Efforts of Attention
that wou	u ton con		Public 11	uput tres	m those	
Environmental		and Environment) 324-5605, Ema Website	tal, USACE, Little til: <u>CESWL-BSMa</u> : http://go.usa.	Rock District, PosterPlan@usace gov/5hGF	.O. Box 867, Little e.army.mil	e Rock, AR 72203.
Age (optional)	18 – 29	30 – 40	41 – 50	51 – 64	65 and olde	



Please use this form to respond to the following three questions that will be asked in this workshop. You may also use this form to provide additional comments about how you would like to see the Bull Shoals Lake Master Plan revised or on the issues that should be studied before a decision is made on Master Plan revisions.

Feel free to take an extra form and send it back by September 30, 2014, to USACE at the addresses below.

Uaur wauld va	u lika ta saa Ru	III Shoole Lake	e in 20 years	1 Pauld	like it to
remo	ain as i	t is	e iii 20 years:		tire it is
What about Bu Table A	ike the fa	act that ake of t	1+ 15	not con	east important to you? jested like that the shore lin
What changes	, if any, would	you like to se	e at the lake?	I Know	that the lake
the		remain	4	660.	arang pur +11 on
Additional con	nments on the	Master Plan R	Revision or ab	out issues th	at should be studied:
		the second of th	the state of the state of the state of	the Administration of the Lorentz	
Comments r Environmental	Branch, Planning a	via mail, email, fa and Environment 1) 324-5605, Em a	tal, USACE, Little	Rock District, P.	tention to: Dana Coburn, Chief, O. Box 867, Little Rock, AR 7220 Larmy, mil
Comments r Environmental	Branch, Planning a	and Environment 1) 324-5605, Em a	tal, USACE, Little	Rock District, P. sterPlan@usace	O. Box 867, Little Rock, AR 7220
Environmental	Branch, Planning a Fax: (501	and Environment 1) 324-5605, Ema Website	tal, USACE, Little ail: CESWL-BSMa e: http://go.usa.g	Rock District, P. ssterPlan@usacegov/5hGF	O. Box 867, Little Rock, AR 7220
Environmental	Branch, Planning a Fax: (501	and Environment 1) 324-5605, Ema Website	tal, USACE, Little ail: CESWL-BSMa e: http://go.usa.g	Rock District, P. ssterPlan@usacegov/5hGF	O. Box 867, Little Rock, AR 7220.



How would you like to see Bull Shoals Lake in 20 years?

In 20 years, I hope the recreational usage of Bull Shoals Lake be increased dramatically with a proper balance of environmental protection. Right now the communities around the lake are very depressed economically. Encouraging lake recreational use will help the local economy through increased tourism. The Army Corp of Engineers should work closely with the local counties, communities and the State of Arkansas in determining what necessary steps in the Master Plan Revision will help the local economy. A strong economy around the lake is very important to the vitality of the lake.

What about Bull Shoals Lake is most important to you? What is least important to you? Most important is maintaining the beauty of the lake while allowing access to the lake for recreational use.

What changes, if any, would you like to see at the lake?

I want fewer restrictions to encourage a better economy in the communities around the lake. These restrictions I would like improved:

- 1. More docks
- 2. More boat ramps, particularly on the north side of the lake
- 3. Allow improvement on the corp line (take line) where docks and ramps have been approved. People need to be able to get to their docks. "Natural" is good but when the grass/weeds get so high and the trees get in the way of the docks it is no fun and very difficult to use the docks and ramps. Please allow individuals to improve the property around their docks.
- 4. Encourage development of the public and private use areas that have already been identified in the 1975 plan but have not been developed either by the Army Corp or privately.
- 5. Encourage development of private lands

Additional Comments of the Master Plan Revision or about issues that should be studied:

I attended the meeting in Theodosia on August 25, 2014. The average age of those attending that meeting was in the neighborhood of 75 years old. These people probably will not be alive in 20 years—neither will I. My sister and I own be accessed in the Privacy Act of 1974, 5 U.S.C. § 552a(b)

My comments about improved economy would possibly help develop our property but I really am more interested in a healthy economy and so a younger more vital population have jobs and enjoy the lake with their families as well as providing a wonderful environment for people of all ages to visit and enjoy the lake. That would be exciting. This goal can be accomplished along with keeping the environmental priorities intact.

Privacy Act of 1974, 5 U.S.C. § 552a(b)

P.S. also e mailed this on Sup 21, 2014



Please use this form to respond to the following three questions that will be asked in this workshop. You may also use this form to provide additional comments about how you would like to see the Bull Shoals Lake Master Plan revised or on the issues that should be studied before a decision is made on Master Plan revisions.

Feel free to take an extra form and send it back by September 30, 2014, to USACE at the addresses below.

	sew more	resorts	ę. 		e boat docks
					east important to you? _
What changes	s, if any, would	you like to se	e at the lake?	?_Sime	as above.
Additional co	mments on the	Master Plan F	Revision or ab	out issues th	at should be studied:
Comments	may be submitted I Branch, Planning	via mail, email, f and Environmen L) 324-5605, Em a	ax or the project tal, USACE, Little ail: CESWL-BSMa	t website with at Rock District, P asterPlan@usace	tention to: Dana Coburn, Chief O. Box 867, Little Rock, AR 722
Comments Environmenta	may be submitted I Branch, Planning Fax: (50)	via mail, email, f and Environmen L) 324-5605, Ema Website	ax or the project tal, USACE, Little ail: <u>CESWL-BSMa</u> :: http://go.usa.g	website with at Rock District, PasterPlan@usace gov/5hGF	tention to: Dana Coburn, Chief O. Box 867, Little Rock, AR 722
Comments Environmenta	may be submitted I Branch, Planning Fax: (50)	via mail, email, f and Environmen L) 324-5605, Ema Website	ax or the project tal, USACE, Little ail: <u>CESWL-BSMa</u> :: http://go.usa.g	website with at Rock District, PasterPlan@usace gov/5hGF	tention to: Dana Coburn, Chief O. Box 867, Little Rock, AR 722
Comments Environmenta	may be submitted I Branch, Planning Fax: (50)	via mail, email, f and Environmen 1) 324-5605, Ema Website	ax or the project tal, USACE, Little ail: <u>CESWL-BSMa</u> :: http://go.usa.g	website with at Rock District, PasterPlan@usace gov/5hGF	tention to: Dana Coburn, Chief O. Box 867, Little Rock, AR 722



Please use this form to respond to the following three questions that will be asked in this workshop. You may also use this form to provide additional comments about how you would like to see the Bull Shoals Lake Master Plan revised or on the issues that should be studied before a decision is made on Master Plan revisions.

Feel free to take an extra form and send it back by September 30, 2014, to USACE at the addresses below.

	ould you like to see Bull Shoals Lake in 20 years?			
1.	 I would like no more development around the lake. I would like to see the areas there have been closed. 			
	so that you could drive in instead of having to walk			
Vhat abo	oout Bull Shoals Lake is most important to you? \	What is the lea	ast important t	o you?
2.	 The most important thing about Bull Shoals Lake is handicapped so they could enjoy the lake the same The least important thing about Bull Shoals is char- boats when they are just out for a fun day. 	as the able bod	ied people.	
/hat cha	nanges, if anv. would you like to see at the lake?			
— 3. T	The changes I would like to see are the property that h	nas been taken o		
_ 3. T	The changes I would like to see are the property that he Corp returned to the land owners. The original survey	nas been taken o y should have bo	een sufficient	
— 3. T	The changes I would like to see are the property that h	nas been taken o y should have bo al and that shou	een sufficient - ld not change	died:
— 3. T	The changes I would like to see are the property that he Corp returned to the land owners. The original survey to show how much land was owned by each individual comments on the Master Plan Revision or and	nas been taken o y should have bo al and that shou	een sufficient - ld not change	died:
— 3. T	The changes I would like to see are the property that he Corp returned to the land owners. The original survey to show how much land was owned by each individual	nas been taken o y should have bo al and that shou	een sufficient - ld not change	died:
— 3. T — C — to	The changes I would like to see are the property that he Corp returned to the land owners. The original survey to show how much land was owned by each individual hal comments on the Master Plan Revision or and 4. At this time, I have no other issues.	nas been taken of should have bear and that should national that should national that should be the should not should be the should not should	een sufficient - ld not change snouia pe stud	
— 3. T — to dditiona	The changes I would like to see are the property that he Corp returned to the land owners. The original survey to show how much land was owned by each individual comments on the Master Plan Revision or and	website with atte	een sufficient ld not change s snould be studention to: Dana Col Box 867, Little Ro	burn, Chief,
— 3. T — to dditiona	The changes I would like to see are the property that he Corp returned to the land owners. The original survey to show how much land was owned by each individual nal comments on the Master Plan Revision or and 4. At this time, I have no other issues. The changes I would like to see are the property that he can be compared to the project of the changes I would like to see are the property that he can be compared to the project of the changes I would like to see are the property that he can be compared to the project of the changes I would like to see are the property that he can be compared to the changes I would like to see are the property that he can be compared to the changes I would like to see are the property that he can be compared to the changes I would like to see are the property to show how much land was owned by each individual to show how much land was owned by each individual to show how much land was owned by each individual to the compared to	website with atte	een sufficient ld not change s snould be studention to: Dana Col Box 867, Little Ro	burn, Chief,
Comn	The changes I would like to see are the property that he Corp returned to the land owners. The original survey to show how much land was owned by each individual hal comments on the Master Plan Revision or and 4. At this time, I have no other issues. The original survey to show how much land was owned by each individual hall comments on the Master Plan Revision or and the land of the Master Plan Revision or and the land comments of the Master Plan Revision or and the land comments of the Master Plan Revision or and the land comments of the land was owned by each individual hall comments on the Master Plan Revision or and the land comments of the land was owned by each individual hall comments on the Master Plan Revision or and the land comments of the land was owned by each individual hall comments on the Master Plan Revision or and the land comments of the land was owned by each individual hall comments on the Master Plan Revision or and the land comments of	website with atte Rock District, P.O. sterPlan@usace.a	en sufficient Ild not change I snould be studention to: Dana Col. Box 867, Little Ro	burn, Chief, ock, AR 72203
Comn	The changes I would like to see are the property that he Corp returned to the land owners. The original survey to show how much land was owned by each individual hal comments on the Master Plan Revision or and 4. At this time, I have no other issues. The original survey to show how much land was owned by each individual hal comments on the Master Plan Revision or and 4. At this time, I have no other issues. The original survey to show how much land was owned by each individual hall comments on the Master Plan Revision or and 4. At this time, I have no other issues. The original survey to show how much land was owned by each individual hall comments on the Master Plan Revision or and 4. At this time, I have no other issues. The original survey to show how much land was owned by each individual hall comments on the Master Plan Revision or and 4. At this time, I have no other issues. The original survey to show how much land was owned by each individual hall comments on the Master Plan Revision or and 4. At this time, I have no other issues. The original survey to show how much land was owned by each individual hall comments on the Master Plan Revision or and 4. At this time, I have no other issues.	website with atte Rock District, P.O. sterPlan@usace.a	en sufficient Ild not change I snould be studention to: Dana Col. Box 867, Little Ro	burn, Chief, ock, AR 72203



Please use this form to respond to the following three questions that will be asked in this workshop. You may also use this form to provide additional comments about how you would like to see the Bull Shoals Lake Master Plan revised or on the issues that should be studied before a decision is made on Master Plan revisions.

Feel free to take an extra form and send it back by September 30, 2014, to USACE at the addresses below.

How would vo	u like to see Bu	II Shoals Lake	e in 20 vears?			
1. I would "if it isr fixed. I oil and		Shoals Lake re x it. I feel the opment around	main the same Master Plan is the lake will b	as it is now. The as it is now	fe and fish. The	
What about B	ull Shoals Lake	is most impo	rtant to you?	What is the I	east important to	o you?
Campe	e Bull Shoals Lal r, a wild life enth see the handicapp	usiast I want to	see the lake s	tay the way it i	eer hunter, a .s. I would also .	
What changes	. if anv. would	you like to se	e at the lake?			
— on wha	like to see the be t goes into the fal ealthy for people	ke as hazardou	rts, docks etc. I s material harn	nave more che is the wild life	ck and bounds and fish and	
			Revision or ab	out issues th	at should be stu	died:
4. I enjoy the places are way.	e lake and don't today. We are l	want to see it c ucky to live in	commercialized a beautiful are	as so many of a and I want to	her lakes and see it stay that	
Comments (Environmental	Branch, Planning	and Environmen	ax or the project tal, USACE, Little ail: CESWL-BSMa	Rock District, P	tention to: Dana Col O. Box 867, Little Ro Larmy.mil	ourn, Chief, ock, AR 72203.
	111.0%	Website	e: http://go.usa.g	gov/5hGF		
Written co	omments must be	postmarked, e-r	nailed, faxed, or	otherwise subm	itted by September	30, 2014.
Age (optional)	18 – 29	30 – 40	41 – 50	51-64	65 and older	

SEDI/16/14 TO Whom This MAX COUCERN OR TO Who IS IN CHARGE OF this project or master planking.

Hi, how ARE YOU TO day this JERY IMPORTAUTIETTER COMES Privacy Act of 1974, 5 U.S.C. § 552a(b) DIAMOND CITY ARKANSAS WE hAVE WATER/SEWER* Elic TO CLR
PROPERTY RITIO COME OUR, SONALD DAGGHTER WHO ARE DOTH MARRIES

hAVE PLAYS TO bailed A VACALION HOME OF THIS PROPERTY atth, ILVA WEd/SEPT/3/14
TALLEY COULTY I IME/ Which WE GET THE FRONT PAGE READ, BUI ShOAIS LAKE MATTER PlAD dis COSSEd." atthe Importable WE Would OUE TO BEABLE TO VOICE OCR COMMENISONTHIS MATER PLANUR DROJECT AS land OWNER + TAX PATERS

Some OPINIONS,

#1-IL 1992 WE bough OUR FIRST Privacy Act of 1974, 5 U.S.C. § 552a(b) Privacy Act of 1974, 5 U.S.C. § 552a(b) IL BOOLE COLLTY ARKALY AVOL THE CRICKET CREEK COUEARFA OFF OF HINS# 65/14 ON TABLE
ROCK TAKE FORB 4,500 WITH 221' OL TABIFROCK LAKE, SO My POILI IS THAT BOTH OF OUR PROPERTIES ARE 12 BOOLE POUNTS ARKALISAS #2- SILCE WE bulght OUR IFT PROPERTY WE SEFK BRALLYOL mo have 2 Building Booms.

Some Opivious, #3-Bai WE BELIEVETHAI BRALYON LEED AUD WIIISEFA 3 Robbilding Boom 500/ #4- SILIFBLY/LGOUR IN PROPERTY Privacy Act of 1974, 5 U.S.C. § 552a(b) WHAIS CALLED THE OUT DOOR A CADE My IT LOCATED ON THE OTHER SIDE OF TABLE ROCK LAKE OL 1,100 A(RF) I'm 9E771169 TO A MANOR DOTATOK

#5-BRANSON LAS GROWNSOCHTO THE SOCILERY TALEX COUNTY/INE TOTHE WORTHER BULLE COLLITY I LUE OVER THE SEAR! #6- Opiliul WE BETIEVETHAT BRAISONS 3Rd Boom COLIN TAKE PLACE 14 NORTHERS BOOKE COLDTY ARKALIA atik, with the kth MATER PLAN FOR BUIL ShOALS / AKF. #7- OPINION, WE BETIEVE THAT

RESORTS / LIVE MUSIC
THEATERS & HOTELS & MOTELS
TO BE ABLE TO DUILD OUR BLIT ShOAL lAKF. attb your Should Allow F LEW BLUSLESSES & WE W Commaphies To be built ob BWI ShOAIS LAKE. #8- BOULE COULTY ARKADIA IS RIGHT GLISTER BRALIFOL MISSOGRI #9-ODILIOK, WE SELIEUF THAT BRADIOLIS BROTROM

Could AND Should TAKE PLACE IN BOOLF COCKTY ARK ALVAY ALG IL MARIOD COGLES ARKALIAS IISA NO BRAINER OK. #10-0p12100, Bai 17/ A1/ ap/0 WW OK. GITL, XUS MUST SEF PILVANT THE VISION FOR THE FUTCHEOF BCIITHOAIT PAKEAUN 115 REVISEDT WhO HUFOL THE LAKE ALD NEAR IT OK #11-0p12102 Bax 100k 129 AT OUR COMMELTS

Ball ShoAls lAKE CAL MAKE THETE TWO ARKALITAT COUNTIES BECOME A MAJOR IOCRITT DETTIBATION ALWA EXTENSION OF BRANION MISTOLAI # 12 - OPILION, PIGNOUR JOHAN (AN ATTRACT BLINKEN) TOGRISTS/ NEW Jobs X NEW TAX DOMARS, FOR ARKAUSAS. #13-0PILION NORTLERA ARKALITAT CALL HAVEA

REAL BRIGHT FUTURE BUT 11/ 14 YOUR hAUDS. #14-OPILION YOU REALLY NEED TO OPEL UP BUILShOAV/AKE TO THETHILLY THAT LUE SPEAK ALOGI PLLY, MORE. GIL, III OCR OPILIONY HATTHE TIME HAN NOW COME FORBUIL ShOAIr / AKE 10 ShIKE TOWARD NEW RETIJENT LEW BUINEMENTEL & THE mail Thing 1/10 OpELIT CP 10 HE110, 10CRISM 100R1/m 10GR1/m.


SO WE hopEThATOGRIETTER GEIS READ BLOS looked AV READQUEN QUESTION) WE WOULD REALLY LOVE IN GET A LETTER SACKFROM WW US UCR IETTER REALIONS atts WE WOLLD LOVE TOKHOL WHAT KU THICK ACKNOGREDA \$ ODI \$10 bs GTH SO I'M DE lOOKILQ/WURMA! FORXCLR 1ETTERBACK 10 W/OK IF DONT FUR OF I WOR I with had I halk & with he



Please use this form to respond to the following three questions that will be asked in this workshop. You may also use this form to provide additional comments about how you would like to see the Bull Shoals Lake Master Plan revised or on the issues that should be studied before a decision is made on Master Plan revisions.

Feel free to take an extra form and send it back by September 30, 2014, to USACE at the addresses below.

Privac	ey Act o	f 1974	., 5 U.S	S.C. §	552a(b)	
Preserve	ou like to see Bu		ce in 20 years			
MOST - SK					east important to you?	0
MORR DO	s, if any, would UK PERMITS OVESES ALLOW					
	mments on the				at should be studied:_	
Environmenta	l Branch, Planning a Fax: (501	and Environmen 1) 324-5605, Em Website	tal, USACE, Little ail: <u>CESWL-BSMa</u> e: http://go.usa.g	Rock District, PasterPlan@usace gov/5hGF	tention to: Dana Coburn, Ch O. Box 867, Little Rock, AR 7 .army.mil	72203.
Age (optional)	18-29	30 - 40	41-50	51 - 64	65 and older	



I have been coming to Bull Shoals Lake several times per year since 1975 when I did my scuba open water checkout with the University of Missouri – Columbia. My primary interests are skiing and diving.

- 1 For many years we placed a portable slalom course in Sister Creek with no issues from locals or local law enforcement. Slalom skiing is wholesome, family oriented recreation that utilizes a fairly minimal 2200' or so of a dead end cove. In August 2014 Jim Woods of Wood's Landing Resort was forced to remove a slalom course under threat of confiscation and charge for removal. There needs to be a reasonable way to accommodate this recreational use. I recommend that a portable course be allowed to be installed for up to 9 days with no permit, marked with the owner's name and local contact information. For longer than 9 days, an inexpensive permit system should be provided. There should be no liability to the course owner. This is really no different than a fisherman with jugs. If I hung a hook on each one of my slalom balls with identification and checked it once per day, would I be legal?
- 2 I am a and have investigated purchasing property at Lost Mine Airport near Pontiac. The primary reason I have not made a purchase is that none of the available properties comes with a dock permit. Without a dock permit to keep my ski boat on the lake, I have no interest in purchasing property. I believe the dock permit system is archaic and needs to be liberalized.
- 3 I suggest some type of length limit, horsepower limit or decibel limit on boats to preclude Bull Shoals Lake becoming another Lake of the Ozarks. Single engine competition ski boats and wake board boats should be allowed.

I request a response to each of my comments above.


Thank you for the opportunity to comment on the revised master plan.



Please use this form to respond to the following three questions that will be asked in this workshop. You may also use this form to provide additional comments about how you would like to see the Bull Shoals Lake Master Plan revised or on the issues that should be studied before a decision is made on Master Plan revisions.

Feel free to take an extra form and send it back by September 30, 2014, to USACE at the addresses below.

					-
How would yo	ou like to see Bu	III Shoals Lak	e in 20 years	? See	Attached
	011 . 1		100 100 100		least important to you?
See H	Harhed				
What changes	s, if any, would	you like to se	e at the lake	? <u>See</u>	Attached
additional cor	mments on the	A 100 100 100 100 100 100 100 100 100 10	Revision or ab		at should be studied:
					ttention to: Dana Coburn, Chief,
Environmenta) 324-5605, Em	ail: CESWL-BSMa	asterPlan@usaco	O. Box 867, Little Rock, AR 7220 e.army.mil
Written c	omments must be		e: http://go.usa.g nailed, faxed, or		nitted by September 30, 2014.
Age optional)	18-29	30 – 40	41-50	51-64	65 and older



Privacy Act of 1974, 5 U.S.C. § 552a(b)

How would you like to see Bull Shoals Lake in 20 years?

My wife and I have been camping at Oakland Park and enjoying water sports for over 40 years at Bull Shoals Lake. We travel from the Kansas City area and have several other lake options closer to home that do not offer a clean, safe and family friendly place to camp and enjoy water sports. We hope to enjoy fishing more often as we work into retirement over the next five years. In 20 years we would like to see Bull Shoals Lake as clean, safe and family friendly as it is today.

What about Bull Shoals Lake is most important to you? What is the least important to you?

Most important – Clean, uncrowded, safe water/lake and campgrounds. We often debate how to keep the US Army Corps of Engineer's officials, Rangers, marina operators and local lodging owners profitable without changing the uncrowded, family-oriented feeling of the Bull Shoals Lake experience.

Least important – Anything related to hustle and bustle and commercialism. There are plenty of other options if that is the desired activity, i.e., Branson, Lake of the Ozarks.

What changes, if any, would you like to see at the lake?

While we have mostly navigated the recreation.gov web site to reserve camping spots for several years, there have been gaps. For short weekends, single sites, reserveable camping spots are available – awesome! Once a year we have several family units together for 10 days. The ability to reserve a double camping spot would reduce the anxiety, ensuring space for everyone to socialize and eat together.

Additional comments on the Master Plan Revision or about issues that should be studied:

We have invested a lot of time, multi-generational family traditions and now money (boats, travel trailers) based around Bull Shoals Lake, Oakland Park and the US Army Corps of Engineers. While it is never easy to predict the future, and knowing the future is subject to change, any three, five, ten, twenty year plans the US Army Corps of Engineer's is able to share would be greatly appreciated.

Portable toilets to supplement the permanent restroom/shower facilities during the three major summer holiday weekends, Memorial Day, 4th of July and Labor Day.

Good luck with the Bull Shoals Lake Master Plan Revision and Environmental Assessment.



Please use this form to respond to the following three questions that will be asked in this workshop. You may also use this form to provide additional comments about how you would like to see the Bull Shoals Lake Master Plan revised or on the issues that should be studied before a decision is made on Master Plan revisions.

Feel free to take an extra form and send it back by September 30, 2014, to USACE at the addresses below.

(optional)

Privacy	Act of 1974	, 5 U.S.C.	§ 552a(b)

	1 2 4 / 8 4 7 7 7 7 7 7 7 7 7 7 7 7 7 7 7 7 7 7
HigH D	ENSITY MECHENTIONAL ANEA BACK ENO OF HOMSESHOE BEND TO
	IN BODNE COUNTY ANK
5 7 F 17 G 1 S	
hat about Bu	ull Shoals Lake is most important to you? What is the least important to you?
MOSTIM	PANTECT THE ENVIRONMENT AND
	AESTHETIC BEAUTY
	1
EASTIM	I DUNTANT: BUATOOCKS NO NEW FLOATING FACILITIES
U AOO	A PANK NEW HIGH DENSITY MECHEATIONAL ANEA MIDDLE OF BULL SHOALS LAKE (BOONE CO. ANKANS
	mments on the Master Plan Revision or about issues that should be studied:
dditional con	nments on the Master Plair Revision of about issues that should be studied.
DIE	ASE ME FEM TO THE ATTACHED PAGE
1	
Comments	may be submitted via mail, email, fax or the project website with attention to: Dana Coburn, Chief,
Comments	I Branch, Planning and Environmental, USACE, Little Rock District, P.O. Box 867, Little Rock, AR 72203.
Comments	I Branch, Planning and Environmental, USACE, Little Rock District, P.O. Box 867, Little Rock, AR 72203. Fax: (501) 324-5605, Email: CESWL-BSMasterPlan@usace.army.mil
Comments i Environmental	I Branch, Planning and Environmental, USACE, Little Rock District, P.O. Box 867, Little Rock, AR 72203. Fax: (501) 324-5605, Email: CESWL-BSMasterPlan@usace.army.mil Website: http://go.usa.gov/5hGF
Comments i Environmental	I Branch, Planning and Environmental, USACE, Little Rock District, P.O. Box 867, Little Rock, AR 72203. Fax: (501) 324-5605, Email: CESWL-BSMasterPlan@usace.army.mil
Comments I Environmental	I Branch, Planning and Environmental, USACE, Little Rock District, P.O. Box 867, Little Rock, AR 72203. Fax: (501) 324-5605, Email: CESWL-BSMasterPlan@usace.army.mil Website: http://go.usa.gov/5hGF

DANA COBUNN
Privacy Act of 1974, 5 U.S.C. § 552a(b)

From:

SUBJECT: THE BUIL SHOALS LAKE MASTERPLAN NEVISION

I BELIEVE THAT THE MIDDLE OF THE LAKE NEEDS TO BE DEVELOPED. CUMENTLY BOTH ENDS, BAXTEN | MANION COUNTIES IN AN ANOTANEY CO IN MO, OFFER THE ONLY HIGH DENSITY NECREATIONAL AREAS.

BY DEVELOPING THE MIDDLE PART OF THE LAKE, WE WOULD BE ATTRACTING NEW PUBLIC INTEREST WHILE THE RESIDENTS OF BOONE CO. AND HAMISON, AN OFFER THE LANGEST CONCENTRATION OF PEOPLE, (SIMILAR TO THE POPULATIONS OF MTN. HOME, AN AND BRANSON, MO), THEY DO NOT HAVE A HIGH DENISITY NECREMIONAL ANEA TO ACCES

THE AMEA AT THE BACKEND OF HONESHUE BEND PL IN BOONE COUNTY IS AN IDEAL SPOT TO ADD A HIGH DENSITY RECREATIONAL AREA. THE HUNSESHOE CREATES A NATURAL LOCATION, THAT IF DEVELOPED, TO DESIGNATE FOR USE AS A DANK.

THANKYOU FOR TAKING THE TIME TO CONSIDER MY THOUGHT.

SiNCENELY,



Please use this form to respond to the following three questions that will be asked in this workshop. You may also use this form to provide additional comments about how you would like to see the Bull Shoals Lake Master Plan revised or on the issues that should be studied before a decision is made on Master Plan revisions.

Feel free to take an extra form and send it back by September 30, 2014, to USACE at the addresses below.

			10 11.	4 172	
					see it much the
Same a	S F- 15, 7	The so lak	e road 1	us hove o	or Property on
(mid lake	I has not	changen	much	snly I how	to built on our mile
long re	ead in The	1957 1	0 45.	Hove Seen	the marines update
4 Same	resarts 4	apolate.			
What about B	ull Shoals Lake	is most impo	rtant to you?	What is the lea	st important to you?
Very Inc	estant (Ha	una sur (lock, It	was Army	s'orp approved
undera	400 10018	lousers.	age that	- has been	Changed back
-to a -	and whom	11 1:ke -	to see to	10 + i+ is	a candla need in
Can a as	200' be	eause of	the inve	stment in l	silding our derk
4 home	110 000 100	sking fou	and to much	fulltime	cilding our deck
- 1,822	Least in	actont u	lould be	to many	commercial interest
- 14 PPa-	lakes De	TE	- 4.t.		Should be studied:
FIF	orts 4	com	Bronson	, Area	lakes on
-	- J + 1 - 1 - 1		/	/	
	140				
Comments Environmenta	I Branch, Planning a	and Environmen	tal, USACE, Little	website with atte Rock District, P.O. sterPlan@usace.a	ntion to: Dana Coburn, Chief, Eiox 867, Little Rock, AR 72203.
		Website	: http://go.usa.g	gov/5hGF	
Written c	comments must be	postmarked, e-r	nailed, faxed, or	otherwise submitt	ed by September 30, 2014.
Age	18 - 29	30 - 40	41 - 50	51-64	65 and older
(optional)		0		3	



Please use this form to respond to the following three questions that will be asked in this workshop. You may also use this form to provide additional comments about how you would like to see the Bull Shoals Lake Master Plan revised or on the issues that should be studied before a decision is made on Master Plan revisions.

Feel free to take an extra form and send it back by September 30, 2014, to USACE at the addresse: below.

	B			
Privacy	Act of	1974,	5 U.S.C.	§ 552a(b)

		Chaple I also	in 20 years?		
Much the	like to see Bul	5 14 15 1	now years:		
What about Bu	ill Shoals Lake i	s most import	tant to you?	What is the le	east important to you? _
Too much	n commerci	glizetian	- '		
			134 / 145		0 1.
III-t change	if your mould's	iou like to co	a at the lake?	Mate	+ Wightell
what changes	, ir any, would y	the cose	a be a	Thous	Bull Shooks
what changes <u>S+a</u>	ttany, would y	the l	la kees	above	Bull Shoales
Sta	rtug at	the !	lakes	about	Styl Shoalls
S+a	rtung and	Yaster Plan R	evision or ab	out issues th	at should be studied:
S+a Additional con	nments on the I	Master Plan R	evision or ab	out issues the	at should be studied:
S+a Additional con	nments on the I	Master Plan R	evision or ab	out issues the	at should be studied:
Additional con	nments on the less of the less	Master Plan R	evision or ab	out issues th	at should be studied:
Additional con	mments on the I	Master Plan R	evision or ab	out issues the	at should be studied: 2 / Skes On tention to: Dana Coburn, Chie
Additional con Comments Environmenta	mments on the I Effects Bull Shoal may be submitted of Branch, Planning a Fax: (501	Master Plan R o -f s (No-fee) via mail, email, f and Environmen) 324-5605, Email	evision or ab the Bra guality ax or the project tal, USACE, Little ail: CESVIL-BSNia e: http://go.usa.g	out issues the oson area website with at Rock District, PasterPlan@usace gov/5hGF	at should be studied: 2 / Skes On tention to: Dana Coburn, Chie O. Box 867, Little Rock, AR 72
Additional con Comments Environmenta	mments on the I Effects Bull Shoal may be submitted of Branch, Planning a Fax: (501	Master Plan R o -f s (No-fee) via mail, email, f and Environmen) 324-5605, Email	evision or ab the Bra guality ax or the project tal, USACE, Little ail: CESVIL-BSNia e: http://go.usa.g	out issues the oson area website with at Rock District, PasterPlan@usace gov/5hGF	at should be studied: 2 / Skes On tention to: Dana Coburn, Chie
Additional con Comments Environmenta	mments on the I Effects Bull Shoal may be submitted of Branch, Planning a Fax: (501	Master Plan R o -f s (No-fee) via mail, email, f and Environmen) 324-5605, Email	evision or ab the Bra guality ax or the project tal, USACE, Little ail: CESVIL-BSNia e: http://go.usa.g	out issues the oson area website with at Rock District, PasterPlan@usace gov/5hGF	at should be studied: 2 / Skes On tention to: Dana Coburn, Chie O. Box 867, Little Rock, AR 72

Privacy Act of 1974, 5 U.S.C. § 552att

army.mil

Cc: CESWL-BS Master Plan

Subject: [EXTERNAL] (no subject)

Date: Wednesday, August 13, 2014 8:49:31 PM

Why just our Bull Shoals & Norfork lakes, but not other lakes feeding into our system (e.g. Table Rock & Taneycomo)? This is not equitable. This causes such a fluctuation that it presents challenges for fish that are laying eggs and keeping sufficient water for hatching. In addition, it causes more work for dock owners to continually adjust dock levels and we're the ones that are continually paying taxes, not the outside tourists. We understand that this area receives a lot of outside fishermen, but the revenue from those fishing licenses are no where near the revenue from residential property taxes. We feel our concerns are being overlooked in the interests of non-residents.

Sincerely, Bull Shoals Residents in Webb's Landing

P.S. As far as trout mortality, has any consideration been given to establishing a small dam downstream below the main dam to keep the cold water from dispersing so quickly? Or deepening the river in spots so that the river doesn't get warmed so quickly (of course there are many cons for this as well). Bottom line, the summer sun and heat is part of this locale's normal weather pattern and can and should be expected to warm waterways, especially during the hot/humid summers.

From:

To: <u>CESWL-BS Master Plan</u>

Subject: [EXTERNAL] Beaver Lake Watershed Protection Strategy

Date: Friday, August 22, 2014 7:43:32 PM

Dana, it was very nice to meet and talk to you at the scoping Meeting in Mountain Home tonight.

Here is a link to the Beaver Lake watershed document I mentioned to you. I see that it is a strategy document not a watershed plan. Hopefully it will be of interest to you.



From:
Privacy Act of 1974, 5 U.S.C.
Pla

Subject: [EXTERNAL] Bull Shoals Lake Master Plan Revision and Envoronmental Assessment - Comments

Date: Tuesday, September 30, 2014 5:01:25 PM

To whom it may concern:

I am writing to provide comments on the Bull Shoals Lake Master Plan Revision and Environmental Assessment.



As for how I would like to see Bull Shoals lake in 20 years, I would like to see it similar to what it is today. I like the fact that the lake isn't "overly crowded" which allows for boating, recreation, and fishing use while providing some seclusion. I would definitely hate to see the lake become as crowded as parts of Table Rock have become, and do not want it to become another "Lake of the Ozarks".

As noted above, one of the most important things that I like about Bull Shoals lake is that while there is good access for use, it is not packed shoreline to shoreline with people and boats, and the entire shoreline is not lined with docks. I really enjoy the somewhat secluded atmosphere of the lake as it is today and would hate to see that change, either due to large commercial developments (condos, resorts, etc.) or to see every cove crammed full of private docks.

As far as additional comments that I believe should be considered, I do not believe that there should be any additional access points created or zoning changes between point marker 33 - 35, or between 37 - 38. These areas of the lake are relatively narrow and currently have adequate public access, private docks, and public marinas.

Thank you for consideration of these comments.

Sincerely,

 From:
 Myany Act of 1974, 5 U.S.C. § 5

 To:
 Hiser, Jonathan A SWL

 Cc:
 CESWL-BS Master Plan

Subject: [EXTERNAL] Bull Shoals Master Plan Update Process

Date: Wednesday, October 01, 2014 5:48:27 PM

Good Morning Mr. Hiser.

This email is related to the Bull Shoals Master Plan Update Process that is currently ongoing.

I have submitted comments to MS Corburn in a prior email. They are included at the end of this email in case you did not get the chance to see them. I do not have her email address so I would appreciate your forwarding this email if you think it has value.

I understand that the process of updating the Master Plan is like being a judge in the 'cutest baby' contest – there is no right answer and everyone gets irritable at some point.

My current concern relates to private dock permits.

As I understand the process today...

- There are dock zones outlined/enumerated in the current version of the lakeshore management plan.
- There are an allotted number of docks within each dock zone
- The current notion/statement by the Corp is that until 75% of the current dock zones are occupied, no changes will be considered for new zones or expansion of existing zones.
- The 'old' rules stated that for a dock permit to be issued the access had to be in an existing zone and within 350 feet of the conservation pool height which was 654.00
- That separation distance has been subsequently reduced from 350 feet to 200 feet by regulatory processes.
- Since those rules were published the Minimum Flow initiative has been implemented. The plan apparently has now changed so that the 'new' conservation pool is at 659 to 661 feet depending on the season.

All that leads to some confusion.

As the Master Plan is developed it would be helpful to answer the following questions...

· Will the current requirement of 200' to access a private boat dock be the distance to the 'new' conservation pool height?

- What is that 'new' conservation pool height -- 659 or 660 or 661?
- Based on the answer to the first question, how many permits can actually be issued for the existing zones. As I understand the current process there might be a 'theoretical' number of docks available but when actual in-field measurements are made the number will be substantially lower because of the reduction to 200' separation distance from the prior 350' distance.
- That actual number of dock permits available might he higher based on the change definition of the conservation pool to a new height.
- Those data should be available to review and possibly include in the Master Plan Revision currently underway. Actual facts will certainly help the public conversation on this topic.

Although it would seem like a lot of work, my view is that it can be done with your current staff using Google Earth maps. Google Maps has a good measurement tool that can be applied to the current photos.

, · · · · · · · · · · · · · · · · · · ·

Cut 'n Paste of Email to MS Corburn of my comments previously submitted.

Primary Concern

Bull Shoals Lake is located in a primarily rural area. It is an important driver of economic activity since agricultural and mineral extraction interests are now secondary. The local communities have now become enclaves for older (senior) residents. The younger residents in the communities with children face the prospect of watching the best and brightest of those children move away for job/career reasons. One of the management goals should be the creation of industries or opportunities for economic expansion in areas not related to senior focused service industries such as food service, medical care or care giving. Only with a vibrant and growing local economy can families grow and watch their children become contributing members of the local economy.

I believe that a management goal should be supporting an economic environment that would sustain multiple-generation family units from birth to latter years.

20 Year View

My view of the lake in 20 years is more 'developed'. The resort paradigm of the past is no longer viable. Most likely what is needed are changes that focus on individual ownership and the associated activity which will improve the economic activity in this area.

Importance of Bull Shoals

The fact of the lake and its views and recreation are important. Of equal importance is the consequence of the current regional economic isolation.

Changes in lake

Recognize that local economic activity is focused on better opportunities and expanded use and appreciation of the lake values and associated environs. Keeping a 97 mile long lake in a state of isolation and regulatory restriction penalizes the local community and its residents.



Views expressed in this email are the personal views of the sender and do not necessairly reflect the view of Properties of Prop

From:

To: <u>CESWL-BS Master Plan</u>

Subject: [EXTERNAL] Changes to the maste plan

Date: Thursday, September 04, 2014 5:06:43 PM

Ms Dana Coburn,

I was in attendance at one of the meetings for possible Changes to the be made to the Master Plan. iT was very informational. However, I was under the impression that I would be able to pull up a copy of the "Master Plan" to review it in order to make my commits. There was a great deal of information put forth at the meeting and certainly a lot more than I could possible remember for long. Is the Plan available to be viewed on line?



From: Privacy Act of 1974, 5 U.S.C. §

To: <u>CESWL-BS Master Plan</u>

Subject: [EXTERNAL] Comments - Bull Shoals Lake Master Plan Revision and Environmental Assessment

Date: Tuesday, September 30, 2014 11:59:48 PM

Attachments: Bull Shoals Comments.pdf

To Whom It May Concern:

Attached are my initial comments to the proposed Bull Shoals Lake Master Plan Revision and Environmental Assessment.

I can be reached by email or phone at Privacy Act of 1974, 5 U.S.C. § 552a(





September 30, 2014

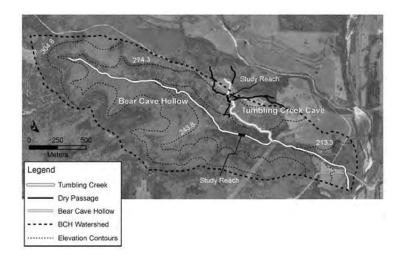
Dana Coburn, Chief Environmental Branch, Planning and Environmental Little Rock District, U.S. Army Corps of Engineers P.O. Box 867 Little Rock, AR 72203

Subject: Initial Comments (Bull Shoals Lake Master Plan Revision and Environmental Assessment)

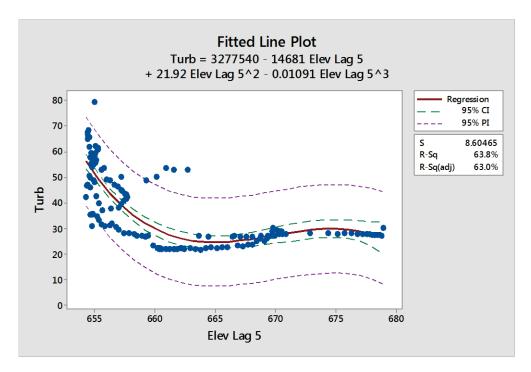
Chief Coburn:

I believe the land area bordering Big Creek in the vicinity of Bear Creek Hollow has significant environmental concerns which should be studied thoroughly prior to finalizing your Bull Shoals Lake Master Plan Revision and Environmental Assessment.


Tumbling Creek Cave, in Taney County, Missouri, is recognized as having the most diverse cave fauna of any U.S. cave west of the Mississippi River and is the only known habitat for the Tumbling Creek Snail (Antrobia culveri) which is currently on the federal endangered species list. The Tumbling Creek Cave Recharge Area includes approximately 9-square miles of surface area and the underground stream in Tumbling Creek Cave discharges from 20 separate springs which are located along a 2,400-foot segment of Big Creek and a 2,800-foot segment of Bear Cave Hollow which serves as one of the surface tributaries to Big Creek. Furthermore, the area of Bear Cave Hollow in between Tumbling Creek Cave and Big Creek has been designated as Critical Habitat for the Tumbling Creek Snail; electrical resistivity tomography (ERT) has confirmed both water-filled and dry conduits which traverse from Tumbling Creek Cave to the springs along Big Creek. This shallow karst aquifer system of the Tumbling Creek Recharge Area which empties into Big Creek comprises a small sub-watershed of Bull Shoals Lake and is therefore linked hydraulically to the spillway at Bull Shoals Dam. It is this linkage which makes USACE lake level decisions suspect to negatively impacting the water quality in Tumbling Creek Cave Stream.



Furthermore, my preliminary research has revealed a statistical link between dam pool elevations and the turbidity in Tumbling Creek Cave Stream. Further study is planned, but an initial analysis of pool elevations and the turbidity from June to December 2009 have revealed a non-linear (cubic) relationship between turbidity levels and a 5-day lag of pool elevations. Results provided in the graph below.



I look forward to sharing my future research results with your office and would very much like to take part in future discussions and analysis of this issue. I can be reached by email at Privacy Act of 1974, 5 U.S.C. § 552a(b) or by phone at (Privacy Act of 1974, 5 U.S.C. § 552a(c))



From: Privacy Act of

To: CESWL-BS Master Plan

Cc: <u>Driver, Laurie SWL</u>; <u>Townsend, Randall SWL</u>

Subject: [EXTERNAL] Comments -- Bull Shoals MP Revision; USACE

Date: Tuesday, September 30, 2014 10:00:31 PM


To whom it may concern:

First, I want to commend the Corp, and specifically Mr. R. Jay Townsend, for its/his efforts toward soliciting the input of the public which might wish to do so. I attended the public meeting at Forsyth and found it to be informative and the staff present friendly and helpful. Please find my comments for the above-referenced matter below:

- 1) General
- a) "How would you like to see Bull Shoals Lake in 20 years"
- i) We envision, ideally, that the USACE work toward a balance which both improves protection of the damaged riverine environment caused by the lake and strives to increase the benefits of the lake to adjacent landowners and visitors alike. We believe this can be accomplished though efforts by the USACE to increase utilization in the upper reaches of the lake of former "bottom land" though leasing to adjacent land owners for agricultural purposes and/or for the establishment of food plots to encourage wildlife habitation; by focusing the necessary "buffer zone" to a scientifically-justified methods and size, measured from a defined reference line (opposed to the arbitrary selection of "section lines") though decreasing the size thereof and increasing protection of the smaller zone. Also, establishing another ferry or allowing another ferry or bridge would be very helpful to those residing and owning land on the east side of the upper reaches of the lake to access current population centers and the services which are provided in those locals, thus allowing for the mitigation of damages to that population caused by the lake project.
- b) "What about Bull Shoals Lake is most ... least important to you?"
- i) It is very important to us that the lake is as least impactful to the adjacent landowners as possible and that they are allowed to use the surface lands of the project, in many instances, formerly owned by the same families.
- c) "What changes, if any, would you like to see at the lake?"
- as previously mentioned, increased utilization of our family's former landholdings forcibly acquired by the USACE would soften the impact this project has caused our family. Our family has resided in the vicinity of the mouth of Beaver Creek in Taney County since the fall of 1818, as memorialized in the published journal of the explorer Henry Schoolcraft. From that time, for over 130 years until the land for the lake was acquired, our family farmed the river bottom land and also during an extended period of that time, operated a ferry across the river known as "Blackwell Ferry". When the land was acquired for the lake, market values for the prime bottom ground were, in hindsight, poorly determined to account for the loss of income from agricultural endeavors; and also because comparable land sales used to determine the value of said land ("comps") were limited because this land was typically not sold, but passed from father to son, and thus the sales of the adjacent hill country affected the valuation of the bottom land, albeit nearly worthless at that time being steep, rough, and not readily capable of sustaining crops. The seemingly-arbitrary shoreline regulations, which in many cases lack scientific justification, is unduly burdensome to adjacent landowners. This adds insult to injury, particularly in light of the lake's main objective, "flood control" (of agricultural lands downstream of the dam), obviously at the expense of agricultural lands within the project boundary. It is further troubling, in hindsight, that this expensive and impactful project is not especially effective at protecting these downsteam lands, especially given subsequent revisions to the management of lake levels, etc.
- 2) Section 2-01
- i) COMMENT: The land holdings following section lines provides in places for excessive holdings, and in others deficiencies. Consider allowing reversions.
- ii) COMMENT: Need to update elevation reference to modern standards.
- 3) Section 2-02
- a) COMMENT: The "Empire District Electric Co. Dam" is called "Ozark Beach Dam" officially and is locally referred to as "Lake Taneycomo Dam".
- Section 2-03a
- a) COMMENT: This section is poorly referenced and needs updated.
- 5) Section 2-05b
- a) COMMENT: The projection of expected visitors used, glaringly in hindsight, did not account for improvements to surrounding surface transportation infrastructure.

- 6) Section 2-05b(4)(b)
- a) COMMENT: Even as eluded to therein, the factor of "visitors/acre/year" does not seem to be a very effective way to evaluate park effectiveness.
- b) COMMENT: It is apparent, even in light of the high projected visitation in the current master plan, that the surface land surrounding the lake is well in excess of that necessary to support responsible, sustainable lake recreation.
- 7) Section 4-05c(2)
- a) COMMENT: Section extensively describes the process for agricultural leasing of non-inundated project lands, which is not currently practiced despite the lack of amendment in the current master plan to account for this travesty.
- 8) Section 5-09
- a) COMMENT: Many of the factors mentioned affecting water quality have, or can be, easily mitigated by now common methods of sewer treatment, etc. Also, we find this section to be contradictory to the conclusions made in previous and following sections of the master plan regarding land use of the area which contributes runoff to the project area. Regardless, land use has significantly changed to the benefit of "naturalification" of the watershed.

Cordially,



Confidentiality Notice: The information contained in this e-mail and any attachments may be confidential and/or privileged. If you are not an intended recipient, you are hereby notified that any dissemination, distribution or copying of this e-mail is strictly prohibited. If you have received this e-mail in error, please notify the sender and permanently delete the e-mail and any attachments immediately. You should not retain, copy or use this e-mail or any attachment for any purpose, nor disclose all or any part of the contents to any other person. Thank You.

On Mon, Aug 18, 2014 at 2:14 PM, Townsend, Randall SWL <Randall.Townsend@usace.army.mil> wrote:

Classification: UNCLASSIFIED

Caveats: NONE

Privacy Act of 1974,

I've just completed loading the Bull Shoals Master Plan Supplements to our website. Sorry for the delay. The document has been giving me trouble all weekend. It seems to be working now.

http://www.swl.usace.army.mil/Missions/Planning/BullShoalsLakeMasterPlanRevision.aspx

Thanks

JT

----Original Message----

Privacy Act of 1974, 5 U.S.C. § 552a(b) Sent: Thursday, August 14, 2014 12:48 PM

To: Townsend, Randall SWL

Cc: Driver, Laurie SWL; CESWL-BS Master Plan

Subject: Re: [EXTERNAL] Current Master Plan -- Bull Shoals MP Revision; USACE (UNCLASSIFIED)

Mr. Townsend:

Thank you for your quick action on this! This will be helpful in preparing thoughtful comments. I'm sure you had to put some effort into getting that old thing scanned.


On the aforementioned webpage, 31 supplements to 1975 plan were referenced. I assume these are indexed and that the index and specific items could also be made available on the web?

Again, thank you very much for your attention to this.

Cordially







Confidentiality Notice: The information contained in this e-mail and any attachments may be confidential and/or privileged. If you are not an intended recipient, you are hereby notified that any dissemination, distribution or copying of this e-mail is strictly prohibited. If you have received this e-mail in error, please notify the sender and permanently delete the e-mail and any attachments immediately. You should not retain, copy or use this e-mail or any attachment for any purpose, nor disclose all or any part of the contents to any other person. Thank You.

On Thu, Aug 14, 2014 at 11:33 AM, Townsend, Randall SWL <Randall.Townsend@usace.army.mil> wrote:

Classification: UNCLASSIFIED

Caveats: NONE



Here is a link to the 1975 Master Plan:

http://www.swl.usace.army.mil/Portals/50/docs/planningandenvironmental/Bull%20Shoals%20Master%20Plan_April%201975%20-%201.pdf

Thanks

Randall "Jay" Townsend Public Affairs & Social Media Little Rock District U.S. Army Corps of Engineers randall.townsend@usace.army.mil

Office: 501-324-5551 Cell: 501-231-9103

Download our free App & connect with us on social media http://about.me/usacelittlerock

-----Original Message-----Privacy Act of 1974, 5 U.S.C. § 552a(b)

Sent: Wednesday, August 13, 2014 2:07 PM To: Townsend, Randall SWL; Driver, Laurie SWL

Cc: CESWL-BS Master Plan

Subject: [EXTERNAL] Current Master Plan -- Bull Shoals MP Revision; USACE

Mr. Townsend / Ms. Driver:

I've learned of the Corp's recent effort to initiate revision of the current master plan for the Bull Shoals Project. I've reviewed the news release, revision webpage, and otherwise searched the Corp's project website but was unable to locate the current master plan for review -- could you send me a scanned copy and/or would the Corp publish a link to this document for folks to review?

Thank you,



http://www.swl.usace.army.mil/Media/NewsReleases/tabid/7165/Article/493980/corps-to-host-workshops-for-bull-shoals-master-plan-revisions.aspx

http://www.swl.usace.army.mil/Missions/Planning/BullShoalsLakeMasterPlanRevision.aspx

On Wed, Aug 13, 2014 at 2:06 PM, Privacy Act of 1974, 5 U.S.C. § 552a(b)

Mr. Townsend / Ms. Driver:

I've learned of the Corp's recent effort to initiate revision of the current master plan for the Bull Shoals Project. I've reviewed the news release, revision webpage, and otherwise searched the Corp's project website but was unable to locate the current master plan for review -- could you send me a scanned copy and/or would the Corp publish a link to this document for folks to review?

Thank you,



.swl.usace.army.mil/Media/NewsReleases/tabid/7165/Article/493980/corps-to-host-workshops-for-bull-shoals-master-plan-revisions.aspx

http://www.swl.usace.army.mil/Missions/Planning/BullShoalsLakeMasterPlanRevision.aspx



Confidentiality Notice: The information contained in this e-mail and any attachments may be confidential and/or privileged. If you are not an intended recipient, you are hereby notified that any dissemination, distribution or copying of this e-mail is strictly prohibited. If you have received this e-mail in error, please notify the sender and permanently delete the e-mail and any attachments immediately. You should not retain, copy or use this e-mail or any attachment for any purpose, nor disclose all or any part of the contents to any other person. Thank You.

Privacy Act of 1974, 5 U.S.C. § 552a(b)

Privacy Act of 1974, 5 U.S.C. § 552a(b) Privacy Act of 1974, 5 U.S.C. § 552a(b) Confidentiality Notice: The information contained in this e-mail and any attachments may be confidential and/or privileged. If you are not an intended recipient, you are hereby notified that any dissemination, distribution or copying of this e-mail is strictly prohibited. If you have received this e-mail in error, please notify the sender and permanently delete the e-mail and any attachments immediately. You should not retain, copy or use this e-mail or any attachment for any purpose, nor disclose all or any part of the contents to any other person. Thank You.

From:

To: <u>Townsend, Randall SWL</u>; <u>Driver, Laurie SWL</u>

Cc: <u>CESWL-BS Master Plan</u>

Subject: [EXTERNAL] Current Master Plan -- Bull Shoals MP Revision; USACE

Date: Wednesday, August 13, 2014 2:06:51 PM

Mr. Townsend / Ms. Driver:

I've learned of the Corp's recent effort to initiate revision of the current master plan for the Bull Shoals Project. I've reviewed the news release, revision webpage, and otherwise searched the Corp's project website but was unable to locate the current master plan for review -- could you send me a scanned copy and/or would the Corp publish a link to this document for folks to review?

Thank you,



www.swl.usace.army.mil/Media/NewsReleases/tabid/7165/Article/493980/corps-to-host-workshops-for-bull-shoals-master-plan-revisions.aspx

http://www.swl.usace.army.mil/Missions/Planning/BullShoalsLakeMasterPlanRevision.aspx



Confidentiality Notice: The information contained in this e-mail and any attachments may be confidential and/or privileged. If you are not an intended recipient, you are hereby notified that any dissemination, distribution or copying of this e-mail is strictly prohibited. If you have received this e-mail in error, please notify the sender and permanently delete the e-mail and any attachments immediately. You should not retain, copy or use this e-mail or any attachment for any purpose, nor disclose all or any part of the contents to any other person. Thank You.

--

Privacy Act of 1974, 5 U.S.C. § 552a(b)

Privacy Act of 1974, 5 U.S.C. § 552a(b)

Privacy Act of 1974, 5 U.S.C. § 552a(b)

Confidentiality Notice: The information contained in this e-mail and any attachments may be confidential and/or privileged. If you are not an intended recipient, you are hereby notified that any dissemination, distribution or copying of this e-mail is strictly prohibited. If you have received this e-mail in error, please notify the sender and permanently delete the e-mail and any attachments immediately. You should not retain, copy or use this e-mail or any attachment for any purpose, nor disclose all or any part of the contents to any other person. Thank You.

From:

To: CESWL-BS Master Plan
Subject: [EXTERNAL] Information

Date: Thursday, August 14, 2014 12:10:38 AM

I was sent this mes from neighbor's that I have on bulk shoals lake near oakland arkansas could you send info on what changes are saught

To be changed please I cannot make any of the meetings thank you Privacy Act of 1974, 5 U.S.C. § 552a(b)

From:

To: CESWL-BS Master Plan
Subject: [EXTERNAL] Information

Date: Thursday, August 14, 2014 12:01:32 AM

Could you send me the revision please I can not make the meetings for input thank you Privacy Act of 1974, 5 U.S.C. § 552a(5)

Subject: [EXTERNAL] Little Rock District Contact Form: Bull Shaols Master plan.

Date: Friday, September 26, 2014 12:09:05 PM

This message was sent from the Little Rock District website.

Message From: Privacy Act of 1974, 5 U.S.

Privacy Act of 1974, 5 U.S.C. § 552a(b)

Response requested: Yes

Message:

To whom it may concern,

I am looking at buying property on Bull Shoals Lake and I believe it would be in the best interest of the intire area to expaned the public use of the lake with more marina's and private boat docks. And if possible more consistant control of lake levels.

Sincerely,



From: noreply@dma.mil

To: <u>CESWL-PA_SWL</u>; Privacy Act of 1974, 5 U.S.C. § 552a(b)

Bull Shoal Lake Master Plan Revision

This message was sent from the Little Rock District website.

Thursday, September 04, 2014 7:54:34 PM

Message From: Privacy Act of 1974, 5 U.S.C. §

Privacy Act of 1974, 5 U.S.C. § 552a(b)

Response requested: Yes

Message:

Date:

Please forward my input to the Master Plan to the appropriate office. Thank You, Please forward my input to the Master Plan to the appropriate office.

1st of all, I would like to complement the Corps in a good job in lake management.

Some thoughts to consider in the revision:

- 1. The minimum flow has impacted numerous indivduals that own docks on Bull Shoals lake, primarily in access to the docks. Are the new seasonal lake levels locked, or will they be adjusted as time passes to determine the optimum levels. In the info on the web page it talks about the new level being 5 fet about the old normal (654). But I have read that the summer pool is 661. The 661 level creates access to some docks over rock bluffs with dock ramps nearly impossible to reach. If the new level is 659, access is much easier to the docks. I recognize it is tough to maintain water levels, but if 659 works, please consider that as the new norm.
- 2. The increasing number of " wake" boats are creating larger waves and impacting shore line erosion and dock damage. Request you consider restricting operation of these boats to more than 100 from docks and shoreline. Maybe 200 feet. Or limit them to the main channel.
- 3. Require lake resort owners post no wake zone informatioanl signs on their docks informing their guests about no wake areas (stay 100 feet from all docks or maintain idle speeds within 100 feet of docks and shore).
- 4. Allow small cove dock owners permission to install " no wake bouys" in their coves.

Thank you,

Privacy	Act	of	19	74,	5 l	J.S	.C.	§	55	2a(b)

From: <u>noreply@dma.mil</u>

To: CESWL-PA SWL; rPrivacy Act of 1974, 5 U.S.C. § 5

Subject: [EXTERNAL] Little Rock District Contact Form: Bull Shoals Lake Master Plan

Date: Thursday, September 04, 2014 3:23:38 PM

This message was sent from the Little Rock District website.

Message From: Privacy Act of 1974, 5 U.S.C. § 552a(t

Privacy Act of 1974, 5 U.S.C. § 552a(b)

Response requested: No

Message:

Many years ago, Sen. Sheid had proposed building a bridge between the town of Bull Shoals and a future recreation site known as Ozark Isle. That bridge would have not only opened up recreational facilities for people of the area as well as visitors, but it would have connected the County of Marion which is split in half by the lake itself. The concept seemed quite interesting at the time for many reasons. One, a bridge would have opened a causeway linking the North side of the lake to the south creating more traffic to the County and stimulating commerce and economic opportunity for the whole region. Secondly, it could attract many visitors seeking fishing and recreational activities that Bull Shoals Lake provides including the potential use of Ozark Isle and the many other properties in the area. My question is, has the USACE given any thoughts to Sen. Sheid's proposals of long ago. I would appreciate any information in regards to the development of this area. Sincerely,

From: Privacy Act of 1974, 5 U.S.C. § 552a(b)

To: <u>CESWL-BS Master Plan</u>

Subject: [EXTERNAL] Master Plan question

Date: Friday, August 22, 2014 8:46:33 AM

Dear USACE,

Now that the Bull Shoals Dam Site Park is closed and the buildings removed, is the land going to be "rezoned" to non-state park Corp land?

Thank you,

Privacy Act of 1974

Master Plan

Subject: [EXTERNAL] Masterplan revisions

Date: Wednesday, August 13, 2014 2:42:34 PM

I only have 1 thought on this subject. If there is a need for this because something is not functional without any changes then fine. If you're changing it just to justify your jobs and make things more difficult as government usually does I won't support you.

From: Privacy Act of 1974, 5 U.S.C. § 552a(b) To: CESWL-BS Master Plan Cc: Privacy Act of 1974, 5 U.S.C. § 552a(b) Subject: [EXTERNAL] Twin Lakes Date: Wednesday, August 13, 2014 8:14:53 AM Hi Dana. Are the upcoming workshops for Bull Shoals Lake only or are you holding them for Norfork Lake at the same times and locations? If Norfork Lake isn't part of this one, do you have an estimate for when the Norfork Lake Master Plan Revision is likely to begin? Thanks! ATTENTION: THIS E-MAIL MAY BE AN ADVERTISEMENT OR SOLICITATION FOR PRODUCTS AND SERVICES. To unsubscribe from marketing e-mails from: Privacy Act of 1974, 5 U.S.C. § 552a(b)

From: Coburn, Dana O SWL To: **CESWL-BS Master Plan** Cc: Porter, Tony SWL

FW: [EXTERNAL] Bull Shoals Master Plan Update Process (UNCLASSIFIED) Subject:

Date: Thursday, October 02, 2014 8:07:28 AM

Classification: UNCLASSIFIED

Caveats: NONE

----Original Message-----From: Hiser, Jonathan A SWL

Sent: Thursday, October 02, 2014 7:54 AM

To:

Cc: Coburn, Dana O SWL

Subject: RE: [EXTERNAL] Bull Shoals Master Plan Update Process (UNCLASSIFIED)

Classification: UNCLASSIFIED

Caveats: NONE

Thanks for your interest in the Bull Shoals master plan process and I'm copying Ms. Coburn on this response to ensure she is in receipt of your comments.

Your concerns and questions regarding private floating facilities are addressed by the shoreline management plan (SMP) which was originally known as the lakeshore management plan. The current plan was approved in 2006 and is posted on the Bull Shoals Lake website http://www.swl.usace.army.mil/Missions/Recreation/Lakes/BullShoalsLake/ShorelineManagement.aspx and I believe this may answer many of questions.

The master plan is the over-arching guidance document that describes how the resources of the lake will be managed in the future through the classification of public land. The master plan does not address the details of how and where shoreline use permits may be issued, however it does set the stage for implementation of the shoreline management program. After the master plan is revised, the operational management plan will be revised, and shoreline management plan may be revised based upon the outcome of the master plan revision, to be consistent with the goals identified in the master plan.

Again, I appreciate your interest and please contact me should have additional questions.

Jon Hiser Operations Project Manager (Acting) Bull Shoals and Norfork Dams and Lakes 870-425-2700, ext 1432

rivacy Act of 1974, 5 U.S.C. § 552a(b)

October 01, 2014 5:48 PM

To: Hiser, Jonathan A SWL Cc: CESWL-BS Master Plan

Subject: [EXTERNAL] Bull Shoals Master Plan Update Process

Good Morning Mr. Hiser.

This email is related to the Bull Shoals Master Plan Update Process that is currently ongoing.

I have submitted comments to MS Corburn in a prior email. They are included at the end of this email in case you did not get the chance to see them. I do not have her email address so I would appreciate your forwarding this email if you think it has value.

I understand that the process of updating the Master Plan is like being a judge in the 'cutest baby' contest – there is no right answer and everyone gets irritable at some point.

My current concern relates to private dock permits.

As I understand the process today...

- There are dock zones outlined/enumerated in the current version of the lakeshore management plan.
- · There are an allotted number of docks within each dock zone
- The current notion/statement by the Corp is that until 75% of the current dock zones are occupied, no changes will be considered for new zones or expansion of existing zones.
- The 'old' rules stated that for a dock permit to be issued the access had to be in an existing zone and within 350 feet of the conservation pool height which was 654.00
- That separation distance has been subsequently reduced from 350 feet to 200 feet by regulatory processes.
- Since those rules were published the Minimum Flow initiative has been implemented. The plan apparently has now changed so that the 'new' conservation pool is at 659 to 661 feet depending on the season.

All that leads to some confusion.

As the Master Plan is developed it would be helpful to answer the following questions...

- · Will the current requirement of 200' to access a private boat dock be the distance to the 'new' conservation pool height?
- What is that 'new' conservation pool height -- 659 or 660 or 661?
- Based on the answer to the first question, how many permits can actually be issued for the existing zones. As I understand the current process there might be a 'theoretical' number of docks available but when actual in-field measurements are made the number will be substantially lower because of the reduction to 200' separation distance from the prior 350' distance.
- That actual number of dock permits available might he higher based on the change definition of the conservation pool to a new height.
- · Those data should be available to review and possibly include in the Master Plan Revision

currently underway. Actual facts will certainly help the public conversation on this topic.

Although it would seem like a lot of work, my view is that it can be done with your current staff using Google Earth maps. Google Maps has a good measurement tool that can be applied to the current photos.

If I can be of any assistance or this email is unclear, be sure to call me for clarification.

Cut 'n Paste of Email to MS Corburn of my comments previously submitted.

Primary Concern

Bull Shoals Lake is located in a primarily rural area. It is an important driver of economic activity since agricultural and mineral extraction interests are now secondary. The local communities have now become enclaves for older (senior) residents. The younger residents in the communities with children face the prospect of watching the best and brightest of those children move away for job/career reasons. One of the management goals should be the creation of industries or opportunities for economic expansion in areas not related to senior focused service industries such as food service, medical care or care giving. Only with a vibrant and growing local economy can families grow and watch their children become contributing members of the local economy.

I believe that a management goal should be supporting an economic environment that would sustain multiple-generation family units from birth to latter years.

20 Year View

My view of the lake in 20 years is more 'developed'. The resort paradigm of the past is no longer viable. Most likely what is needed are changes that focus on individual ownership and the associated activity which will improve the economic activity in this area.

Importance of Bull Shoals

The fact of the lake and its views and recreation are important. Of equal importance is the consequence of the current regional economic isolation.

Changes in lake

Recognize that local economic activity is focused on better opportunities and expanded use and appreciation of the lake values and associated environs. Keeping a 97 mile long lake in a state of isolation and regulatory restriction penalizes the local community and its residents.

Privacy Act of 1974, 5 U.S.C. § 552a(b)

view of IYF Inc.

this email are the personal views of the sender and do not necessairly reflect the

Classification: UNCLASSIFIED

Caveats: NONE

Classification: UNCLASSIFIED

 From:
 Coburn, Dana O SWL

 To:
 CESWL-BS Master Plan

 Cc:
 Porter, Tony SWL

Subject: Fw: BS Master Plan comment (UNCLASSIFIED)

Date: Tuesday, September 30, 2014 3:24:09 PM

---- Original Message -----From: Driver, Laurie SWL

Sent: Tuesday, September 30, 2014 03:09 PM Central Standard Time

To: Coburn, Dana O SWL

Subject: BS Master Plan comment (UNCLASSIFIED)

Classification: UNCLASSIFIED

Caveats: NONE

-----Original Message-----

Privacy Act of 1974, 5 U.S.C. § 552a(b)

Sent: Tuesday, September 30, 2014 3:09 PM

To: Driver, Laurie SWL

Subject: [EXTERNAL] Re: test (UNCLASSIFIED)

Ms. Driver, These CESWL addresses do not seem to operate. Please forward my input to the proper address. Thank you.

Thank you for accepting inputs for such an important project.

The things that are most important to me about the lake is the clean water, safe environment, and serenity.

My interest is primarily in the Music Creek area. I enjoy the level of activity that exists there now. I would support and would vote for the area and any proposed development be kept or changed to a low density level.

Thank you for the opportunity to participate in the process. I will continue to be in touch as the updated plan progresses.

Regards,



On Tuesday, September 30, 2014 3:06 PM, "Driver, Laurie SWL" <Laurie.T.Driver@usace.army.mil>wrote:

Classification: UNCLASSIFIED

Caveats: NONE

Classification: UNCLASSIFIED

Classification: UNCLASSIFIED

From: <u>Coburn, Dana O SWL</u>

To: <u>CESWL-BS Master Plan</u>; <u>Singleton, Robert SWL</u>; <u>Porter, Tony SWL</u>

Subject: FW: Revision of Bull Shoals Master Plan - Scoping Meeting on Environmental Assessment (UNCLASSIFIED)

Date: Friday, August 15, 2014 3:22:58 PM

Classification: UNCLASSIFIED

Caveats: NONE

Please add this to the Agency Comment folder.

Thanks, Dana

-----Original Message-----

From: Privacy Act of 1974, 5 U.S.C. § 552a(b)

August 15, 2014 3:16 PM

To: Coburn, Dana O SWL

Subject: [EXTERNAL] Revision of Bull Shoals Master Plan - Scoping Meeting on Environmental

Assessment

Ms. Coburn: EPA is interested in the Corps update of the Bull Shoals Plan, however, we cannot attend the scoping meeting. We take this opportunity to ask that the Clean Water Act Section 404(b)(1) Guidelines be fully implemented in this planning. Thank you for inviting us to participate.

Classification: UNCLASSIFIED



Please use this form to respond to the following three questions that will be asked in this workshop. You may also use this form to provide additional comments about how you would like to see the Bull Shoals Lake Master Plan revised or on the issues that should be studied before a decision is made on Master Plan revisions.

Feel free to take an extra form and send it back by September 30, 2014, to USACE at the addresses below.

		,	10.6	no.		4.4
How would yo	ou like to see Br	ull Shoals Lak			ch the Man	ne la
restrict	El occes	4	ecially i.	comme u	hore narrow	3
mada g	5 the la 7 #.33.	Ke Be	twen	Pauro	iti Dam au	d
	null Shoals Lake	150	rtant to you?	cess no	east important to you	?_
publi	importo	si tru	of the i	ncreac	2 in new	
40 ch	s, if any, would any Co.	You like to se Year a	e at the lake	h dit	not as	2
Additional con	mments on the	Master Plan F acress and a xturen	boud to	e Char	at should be studied:	200
deficie	3743	18 as 4	nede or	nole, nav	now arean of	the
Comments Environmenta	may be submitted I Branch, Planning	via mail, email, f and Environmen) 324-5605, Ema	tal, USACE, Little	website with at Rock District, P.	tention to: Dana Coburn, C O. Box 867, Little Rock, AR	hief,
		Website	: http://go.usa.g	ov/5hGF		
Written c	omments must be	postmarked, e-n	nailed, faxed, or	otherwise subm	itted by September 30, 201	.4.
Age (optional)	18-29	30 - 40	41-50	51-64	65 and older	



Please use this form to respond to the following three questions that will be asked in this workshop. You may also use this form to provide additional comments about how you would like to see the Bull Shoals Lake Master Plan revised or on the issues that should be studied before a decision is made on Master Plan revisions.

Feel free to take an extra form and send it back by September 30, 2014, to USACE at the addresses below.

Privacy Act of 1974, 5 U.S.C. § 552a(b)

	ou like to see B				SWI
	e same as	17 15 7	oden - s	ept ag, ac)19
DO NO	IT want &	to see (3)	11 Shoot	s becomi	yw like:
Lake	0 0 0	rks. Tabo	010	eaver, etc	
What about I	Bull Shoals Lake	is most impo	ortant to you?	What is the	least important to you?
Importar	nt- Fishin	ng- Kaya	king, boo	ting No	development
	along	the shore	es. Haur	na a Clea	in Lake,
any	nomes or	resorts	built r	rear the	lake have
- docy		appound	septic		1
1	nomes 4 c	esorts b	e mont	~ ~	eding permits Cimpo
- leaki	ng into 4h	e lauxe.	- Boat	1)00 K2 NE	eding permits Cimpo
What change	es, if any, would	you like to se	ee at the lake	?	
-	A / -	010	Pri	vacv Act of 19	74, 5 U.S.C. § 552a(b)
	140	Lhangi	6		
-		7 5 3 5 TO 1			
Additional co	mments on the	Master Plan	Revision or al	bout issues th	at should be studied:
-		and date	Idmon il	0000	is he able is
1000	and my o	e the u			over development
OSE OF	CIEAN ION	E TVIE U	day I no	ave w/o	- Over development
alassific	ration - 1	ow Den	sity Rec	readion	
Comments	may be submitted				ttention to: Dana Coburn, Chief,
					O. Box 867, Little Rock, AR 72203.
	Fax: (503	1) 324-5605, Em	ail: CESWL-BSM	asterPlan@usace	e.army.mil
		Website	e: http://go.usa.	gov/5hGF	
Written	comments must be	postmarked, e-r	mailed, faxed, or	otherwise subm	itted by September 30, 2014.
0.00			20 22		
Age	18-29	30-40	41-50	51-64	65 and older
(optional)	\bigcirc	\bigcirc	\bigcirc	\mathcal{A}	



Please use this form to respond to the following three questions that will be asked in this workshop. You may also use this form to provide additional comments about how you would like to see the Bull Shoals Lake Master Plan revised or on the issues that should be studied before a decision is made on Master Plan revisions.

Feel free to take an extra form and send it back by September 30, 2014, to USACE at the addresses below.

How would you like to see Bull Shoals Lake in 20 years?
- Todays o The lake us begut but and cloon & & Lawe no
reservations of my grand children playing init, of plants
retire on the Walker
What about Bull Shoals Lake is most important to you? What is the least important to you?
The combin preses at bull stools tole from around the state
to be to the of the late on the beautiful
Potenthon and crown with children a less strents Than not is
litters plek up trank if we see it to keep our late" clean
of can't that of anythingalout the love "not important"
What changes, if any, would you like to see at the lake? Questo our dock-like howe a
very long walk down the mountain which us a dalleage events my
well an more - I would be tento by but to to drive mule down to
at logate Drativing - (1) would make the both a condicate shock int
Additional comments on the Master Plan Revision or about issues that should be studied!
At sour a Roeless of there down & understand a fusion occas & others
gate a ye have to puch up our parents + grandchildeen at yoken
Bendy they hope they don't trip of a cable on step through the book
Comments may be submitted via mail, email, fax or the project website with attention to: Dana Coburn, Chief,
Environmental Branch, Planning and Environmental, USACE, Little Rock District, P.O. Box 867, Little Rock, AR 72203.
at John Bond to put website: http://go.usa.gov/9/GF Parking lot
Written comments must be postmarked, e-mailed, faxed, or otherwise submitted by September 30, 2014.
Age 18 – 29 30 – 40 41 – 50 51 – 64 65 and older
(optional)
> I think the area around Big musics could be changed to
low density recreation or wild 1.10 mangrement area
low density recreation or wild life management area— no need for more purks on now- Hard to maintain what we ho



Please use this form to respond to the following three questions that will be asked in this workshop. You may also use this form to provide additional comments about how you would like to see the Bull Shoals Lake Master Plan revised or on the issues that should be studied before a decision is made on Master Plan revisions.

Feel free to take an extra form and send it back by September 30, 2014, to USACE at the addresses below.

low would yo	u like to see B	ull Shoals Lal	ke in 20 yea	rs?	Dant	WANT
to see	Any '	MODE 7	BOAT	Docks	012 /	MARINALAS
31	1					0.00
	up Do	WN II	2645 X	indo me	NO GOIL	CORP
AUD						
Vhat about Bu	ıll Shoals Lake	is most impo	ortant to yo	u? What is the	e least import	ant to you?
WATER	2 CLAR	ITY AN	DA		Chuli.	TY
What changes	, if any, would	vou like to s	ee at the lai	e? BOAT	+ Doch	55
LP DA	IA CEST	JD Re	DAIRE	0		
dditional con	nments on the	Master Plan	Revision or	about issues	that should be	e studied:
aditional con	mients on the	riaster rian	iterision of			
Comments	nay be submitted	l via mail, email,	fax or the pro	ect website with	attention to: Da	na Coburn, Chief,
Environmental						ttle Rock, AR 72203
	Fax: (50	The state of the s		MasterPlan@us	ace.army.mii	
			te: http://go.u			
				The second second second second	amittad by Canta	
Written co	omments must be	e postmarked, e-	mailed, faxed,	or otherwise su	omitted by Septe	mber 30, 2014.
	omments must be	e postmarked, e-	mailed, faxed, 41 – 50	or otherwise sul	65 and ol	
Written co						





Please use this form to respond to the following three questions that will be asked in this workshop. You may also use this form to provide additional comments about how you would like to see the Bull Shoals Lake Master Plan revised or on the issues that should be studied before a decision is made on Master Plan revisions.

Feel free to take an extra form and send it back by September 30, 2014, to USACE at the addresses below.

Clean i	vater and	protecte	d natural	habitat to		e primetive lake with and migrating birds
						least important to you?
MOST:	Clem w	en crow	ded, natur rivate dos	chs permi	tred, plant	t and animal sightin
LEAST:	Develop	mart-l	hat would	attract b	peats and o	crowds like Lake of the
What cha	anges, if ar	y, would	you like to se	e at the lake	? Clema !	vater.
well	d like to	see an	eas not d	welapsed y		at should be studied:
		n, Planning a	and Environmen	tal, USACE, Little		tention to: Dana Coburn, Chief, O. Box 867, Little Rock, AR 72203.
			Website	e: http://go.usa.	gov/5hGF	
Wri	itten commer	its must be	postmarked, e-n	nailed, faxed, or	otherwise subm	itted by September 30, 2014.
Age (optional)		18-29	30 – 40	41-50	51-64	65 and older



Please use this form to respond to the following three questions that will be asked in this workshop. You may also use this form to provide additional comments about how you would like to see the Bull Shoals Lake Master Plan revised or on the issues that should be studied before a decision is made on Master Plan revisions.

Feel free to take an extra form and send it back by September 30, 2014, to USACE at the addresses below.

	ares pro				
					least important to you?
Most in	portant!	That pr	not dos	he are p	cermitted in
sperfeet	areas .	That the	· lake 1	emain.	unerworld and
selaline	ly unogor	reco.			
Jean in	son Tout: 1	d Dad autom d	ist den	Corquest	· Hunting.
Karde &	merbani	E.		- Jones	· Hunting ·
		VALUE IN A TA CO	AUCI OUT TO OF	,	
	s, if any, would				
What change			e at the lake		
Unelian	nged				
Additional con	mments on the	Master Plan F	Revision or al	oout issues th	at should be studied:
Additional con	mments on the	Master Plan F	Revision or al	oout issues th	at should be studied:
Additional con	mments on the	Master Plan F	Revision or al	oout issues th	at should be studied:
Additional con	mments on the	Master Plan F	Revision or al	oout issues th	at should be studied:
Additional con	mments on the	Master Plan F	Revision or al	oout issues th	at should be studied:
Additional con areas reclass	mments on the	Master Plan I	Revision or al mu (slip munital	oout issues the	should be studied:
Additional con areas reclass and t	mments on the	Master Plan I	Revision or all	oout issues the	stat should be studied:
Additional con areas areas to a comments	mments on the	Master Plan I	Revision or all serve (sleep serve s	t website with at	tention to: Dana Coburn, Chief,
Additional con areas reclass and t	mments on the	Master Plan I	Revision or all serve (slow (t website with at	tention to: Dana Coburn, Chief,
Additional con areas areas and to Comments Environmenta	mments on the	Master Plan I	Revision or all street (Sharm) ax or the project tal, USACE, Little ail: CESWL-BSMarc: http://go.usa.g	t website with at Rock District, PasterPlan@usace	tention to: Dana Coburn, Chief, O. Box 867, Little Rock, AR 7220.
Additional con areas areas areas areas Comments Environmenta	mments on the	Master Plan I	Revision or all street (Sharm) ax or the project tal, USACE, Little ail: CESWL-BSMarc: http://go.usa.g	t website with at Rock District, PasterPlan@usace	tention to: Dana Coburn, Chief,
Additional con areas reclass and to Comments Environmenta	mments on the	Master Plan I	Revision or all street (Sharm) ax or the project tal, USACE, Little ail: CESWL-BSMarc: http://go.usa.g	t website with at Rock District, PasterPlan@usace	tention to: Dana Coburn, Chief, O. Box 867, Little Rock, AR 7220.



Please use this form to respond to the following three questions that will be asked in this workshop. You may also use this form to provide additional comments about how you would like to see the Bull Shoals Lake Master Plan revised or on the issues that should be studied before a decision is made on Master Plan revisions.

Feel free to take an extra form and send it back by September 30, 2014, to USACE at the addresses below.

Privacy Act of 1974, 5	5 U.S.C. §	552a(b	

40						
How would y	ou like to see B	ull Shoals Lak	ce in 20 years	5 bug	ty much H	nc
Bame	. 33 the	· lake.	5 mais	The	- dican wa	der.
Itw	and De	DICC +	DSCC	the ar	cas surra	upac
the	laka (towns	1000cs	ord to	bring pro	OK
10 H	r lake	TON	aucho	CSTrass	arca's su	WOTTE
the	lake.		Not 11	ce Lave	OF the OZE	ARKS)
What about B	Bull Shoals Lake	is most impo	rtant to you?	What is the I	east important to yo	u?
thew	ater oval			art. H	E scenie	
2900	ts. This		creaty	mal are	a fishing	
mins	people	= the		So to	barra on the	7-
, ibater	· (famil	u frent	THUE		1	
THE IN	tire like	='and a	arca 15	3 Imm	tant.)	
				1		
What change	s, if any, would	you like to se	o at the lake	3 00000	1-00-10)
what change	s, il ally, would	you like to se	1 0			21-
112	20000100	dike	1050	1	USC FOT DE	SOF
21100	Subind	-014	alcos-		1109-	
allow	highwed.	ACTIVITI	ES (13	ces-tou	markents)	
Additional co	mments on the	Master Plan F	Revision or at	out issues th	at should be studied:	
Ther	c scon	13 to 1	Kton	NXN SI	nakranta	110
of ar	as. The	JC 13 1	slatty ,	of Ligar	of the more	
nice 1	ordain a	nd activ	Situ '3	JHILE	competion is	5
and	in the	bushe	ss above	± .		
TI	most b	= planna	ed for a	Il not 11	ist afron!	
Comments		via mail, email, f	ax or the project	website with at	tention to: Dana Coburn,	Chief
					O. Box 867, Little Rock, Al	
				sterPlan@usace		110000
		Website	: http://go.usa.g	gov/5hGF		
Written o	comments must be	postmarked, e-n	nailed, faxed, or	otherwise submi	tted by September 30, 20	114.
Age	18 – 29	30 – 40	41 – 50	51 – 64	65 and older	
(optional)				(8)		
				XX		



Please use this form to respond to the following three questions that will be asked in this workshop. You may also use this form to provide additional comments about how you would like to see the Bull Shoals Lake Master Plan revised or on the issues that should be studied before a decision is made on Master Plan revisions.

Feel free to take an extra form and send it back by September 30, 2014, to USACE at the addresses below.

How would y	ou like to see B	ull Shoals Lak	ke in 20 years	? Nice	clear lake
	too over	A	A .		but needs
- camp	groound	s like	Spains (rock or	opened, more
resid	ential +	commer	cial bui	Iding n	eeds to happen
In ord	er for T	hings to	thrive.		
The b.	Bull Shoals Lake	water h		/ Keepins	1 1 1 1 1-11
- locks 1	life for p	eopk al			
What change	s, if any, would	you like to se	e at the lake	? Lake	restaraunts acces
1.//	mments on the	to the C	Zark O hat	there the	sale and you is something bac adosia area is one restaurant.
	al Branch, Planning	and Environmen	ital, USACE, Little		ttention to: Dana Coburn, Chief, O. Box 867, Little Rock, AR 72203.
		Website	e: http://go.usa.	gov/5hGF	
Written	comments must be	postmarked, e-n	nailed, faxed, or	otherwise subm	itted by September 30, 2014.
Age	18 – 29	30 – 40	41-50	51 – 64	65 and older
(optional)					O and older



Please use this form to respond to the following three questions that will be asked in this workshop. You may also use this form to provide additional comments about how you would like to see the Bull Shoals Lake Master Plan revised or on the issues that should be studied before a decision is made on Master Plan revisions.

Feel free to take an extra form and send it back by September 30, 2014, to USACE at the addresses below.

Privacv	Act of 1974,	5 U.S.C. 8	§ 552a(b)
	,		<i>]</i>

How would you like to see Bull Shoals Lake in 20 years? I WOULD LIKE The AREA'S AROUND The LAKE TO GROW NOT DIE KEEPING THE REGULATIONS SO STRICK HAVE VERY NEGATIVE AFECTS ON THE PEOPLE AND FUTURE OF THE LAKE THE LAKE IS GOING BACKWAN NOT FORWARDS LIKE IT Should.
What about Bull Shoals Lake is most important to you? What is the least important to you?
LEAST IMPORTANT YOUR RULES ABOUT PRIVING TO YOUR DOCK AND Keeping GRASS CUT. OR NOT Being ABLE TO CLEAR OUT BRUSK + GRASS + TREES.
What changes, if any, would you like to see at the lake? MORE DEVELOPMENT AROUND The AREA'S SO THE TOWNS STAY ALIVE, LET PEOPLE ENJOY Their Docks They Should BE ABLE TO LAVE FUNLIKE PUTTING A SLIDE, OR DIVING BOAKD ON THEM SO KIPS CAN BE KIDS.
Additional comments on the Master Plan Revision or about issues that should be studied: YOU Should NOT MAKE (SO HARD TO MAKE ANY CHANGES TO YOUR PRIVATE DOCK IT TAKES WAY TO MUCH TIME TO GET ANYThing Done
Comments may be submitted via mail, email, fax or the project website with attention to: Dana Coburn, Chief, Environmental Branch, Planning and Environmental, USACE, Little Rock District, P.O. Box 867, Little Rock, AR 72203. Fax: (501) 324-5605, Email: CESWL-BSMasterPlan@usace.army.mil
Website: http://go.usa.gov/5hGF
Written comments must be postmarked, e-mailed, faxed, or otherwise submitted by September 30, 2014.

41 - 50

51 - 64

65 and older

Age

(optional)

18 - 29

30 - 40



Please use this form to respond to the following three questions that will be asked in this workshop. You may also use this form to provide additional comments about how you would like to see the Bull Shoals Lake Master Plan revised or on the issues that should be studied before a decision is made on Master Plan revisions.

Feel free to take an extra form and send it back by September 30, 2014, to USACE at the addresses below.

Privacy Act of 1974, 5 U.S.C. § 552a(b)

How would you like to see Bull Shoals Lake in 20 years?
I would like it to be as beautiful and Clear water us it to today but with a few former resturant - Not a lot- yest so you would be lable to otop & have hence of lower the beauty of the Pake
What about Bull Shoals Lake is most important to you? What is the least important to you?
Kuping owr lake Char- is very important. I think Bull shorte is dill very chan - I fear the lakes That dump into our lakes that dump to be august to be aspetting of Deptie, and they have better inspection. I Deptie, and they have many and is to have they have
What changes, if any, would you like to see at the lake? In be a little la nient on what we can do on our grivate foch. Such as making improvements without having so go three a lot of paper work. Maybe they should have a broken whit you can be should
Additional comments on the Master Plan Revision or about issues that should be studied:
Even though I wouldn't want it to become a lake of the OTALES BR even Table rock, I would like to De a few improvement to help what Businesses are here. I have been coming Rear To 137 years of it Demo like this lake in going Backwards inthe
Comments may be submitted via mail, email, fax or the project website with attention to: Dana Coburn, Chief, of Beware Environmental Branch, Planning and Environmental, USACE, Little Rock District, P.O. Box 867, Little Rock, AR 72203. Fax: (501) 324-5605, Email: CESWL-BSMasterPlan@usace.army.mil Because of the
Website: http://go.usa.gov/5hGF Restrictions
Written comments must be postmarked, e-mailed, faxed, or otherwise submitted by September 30, 2014.

65 and older

Age

(optional)

18 - 29

30 - 40



Please use this form to respond to the following three questions that will be asked in this workshop. You may also use this form to provide additional comments about how you would like to see the Bull Shoals Lake Master Plan revised or on the issues that should be studied before a decision is made on Master Plan revisions.

Feel free to take an extra form and send it back by September 30, 2014, to USACE at the addresses below.

Privacv	Act of 1974,	5 U.S.C. 8	§ 552a(b)

-						
		/		T.	1111 + 0 -	
	ou like to see B				ld like to see	
more acc	resibility to	the lake	in terms o	/	unches and	11
mai (1) 25.	I MINK	ne area	Classific	JELIONS Show	ul remain as	they
are any n	not become	more Pe	STricting.	+ Think	IT Should be	
it with	ter people to	tion-cer	tunky not	more re	er and have	access to
What about I	Bull Shoals Lake	is most impo	ortant to you	What is the	least important to yo	ou?
The Take	and Show	line show	d be oper	red up si	people can w	2K
Safely alor	ng the shore	line. The	dead tra	es et nea	to be cleared	150.
the Idon't	Spresent +	ine darre	to appuni	ng Proper	ties. Adding	edditional
restriction	is and con	detions 15	· Octtime	H12/6-	the people Jui	60
are neigh	bors of the	e lake.			/ /	
Such as	marinas	and boat	launche	5.		
		Master Plan I	The state of the s	pout issues th	at should be studied	
have a 5	ate Pathu	ay to the	e lake. !	I-think +	hey should he	3610 .
to clear o	tebris and	dead bra	nehis ete-	to reduce	Are threats.	I think
additional 1	estriction on	lake area	as would I	be very ur	fair as it would	dehance
the way th	re lake could	a be en	oyed. I.H	hink Houris	no would be neg	1
Comments	may be submitted	via mail, email, f	fax or the projec	t website with at	tention to: Dana Coburn,	Chief, Jafforta
Environmenta	al Branch, Planning a	and Environmen	ital, USACE, Little	Rock District, P	O. Box 867, Little Rock, A	R 72203.
	Fax: (501	.) 324-5605, Em	ail: CESWL-BSM	asterPlan@usace	army.mil	
		Website	e: http://go.usa.p	gov/5hGF		
Written c	comments must be	postmarked, e-r	nailed, faxed, or	otherwise subm	itted by September 30, 20)14.
Age	18 – 29	30 – 40	41-50	51 – 64	65 and older	
(optional)				(V)		



Please use this form to respond to the following three questions that will be asked in this workshop. You may also use this form to provide additional comments about how you would like to see the Bull Shoals Lake Master Plan revised or on the issues that should be studied before a decision is made on Master Plan revisions.

Feel free to take an extra form and send it back by September 30, 2014, to USACE at the addresses below.

			20.00	class	15-0 BI		: /
How would yo	u like to see Bul	I Shoals Lak	e in 20 years	5? CLEAN	, aseau	E) Acce	55 18/E
	III CUPRENT						
IN my	OpiNiON	MANY	AREAS	THAT A	RE IN	Close P	MOXIMITS
70 The	E CARE MA	+ S NEED	MORE A	- deguATE	SANIT	ATION	DROGRAMS
30 36	WAGE, ETC.	DOES	NOT E	NTER T	HE CAKE	- 13ED	
Iwould	LIKE TO SE	E Bull	SHOALS	CLEANER	IN 20)	125. / THI	an ITISTO
What about Bu	ull Shoals Lake i	s most impo	rtant to you	? What is the	e least impo	tant to yo	u?
CLEAN	LAKE IS	ALSO DE	ny En	PORTANT	70 my	FAMIL	4
What changes	, if any, would y E AGE, TO BOCK, Los	ou like to se	e at the lake	MORE F	LAV PER	MITS	HAVE
A BOAT	DOCK LOS	E ABILIT	\$ 70 Ac	CE 55 DU	E TO HE	LTH F	55 WE5
COMMON	SENSE, And	Soscific	DATHS 1	COR 45A90	TO LAK	E would	BE GREAT
Additional com BE under AUAILA AWAY Share w PLAN B: Comments n	BIE FOR A THE AST T	TO THE BOARDEN BOARDEN BLIC TING THE amail, email, find Environment 324-5605, Email	Revision or a PUBLIC AT DOCK AUPERTY CONCERNS AE NEW ax or the projectal, USACE, Little	DERMIT- DERMIT- DENNER FLAN Tot website with le Rock District, asterPlan@usa	that should Lew U5 S 116 IS T LANS FO NTO AC attention to: D P.O. Box 867,	be studied AGE ARE O LAKE O LAKE O TION Dana Coburn,	EAS FAR E ACCESS NEW MAS
			the first of the second	2-1/4			
Written co	omments must be po	ostmarked, e-n	nailed, faxed, o	otherwise sub	mitted by Sept	ember 30, 20)14.
Age	18 – 29	30 - 40	41-50	51-64	65 and 6	older 1	
(optional)						/	
		For	LALL OF	Your Elfors,	MANK /	f 1974, 5 U.S.C	. § 552a(b)



Please use this form to respond to the following three questions that will be asked in this workshop. You may also use this form to provide additional comments about how you would like to see the Bull Shoals Lake Master Plan revised or on the issues that should be studied before a decision is made on Master Plan revisions.

Feel free to take an extra form and send it back by September 30, 2014, to USACE at the addresses below.

Your Name/	Organization:				
Address:					
E-mail:			Phone:		
Surrou boats!	you like to see B nds the la Leave th ver hook y	ke nati	iral as it	+ slips	ep the land that
the pe	ace fulne ildlise. The low of the la	ess and the nati number be unli	quiet ne	s of the develop to unlike 2 hole la	least important to you?lake, ed land around to ed land around to ke TR: The ke, Having acces
enta of the	less to a show asing.	line.	Stop #	the na	ore water that beauty ips from
	al Branch, Planning	and Environmer	ntal, USACE, Littl		ttention to: Dana Coburn, Chief, .O. Box 867, Little Rock, AR 72203. e.army.mil
yer w.			e: http://go.usa.		
Written	comments must be	postmarked, e-	mailed, faxed, or	r otherwise subm	litted by September 30, 2014.
Age	18 – 29	30 - 40	41 – 50	51 – 64	65 and older

(optional)



Please use this form to respond to the following three questions that will be asked in this workshop. You may also use this form to provide additional comments about how you would like to see the Bull Shoals Lake Master Plan revised or on the issues that should be studied before a decision is made on Master Plan revisions.

Feel free to take an extra form and send it back by September 30, 2014, to USACE at the addresses below.

	1		
Privacy Act of 1974,	, 5 U.	S.C. §	§ 552a(b)

How would you like to see Bull Shoals Lake in 20 years? I would like more boat launch gecess to the lake. I think the present classifications of shore line use should remain unchanged except to allow perfect access to shore line.
What about Bull Shoals Lake is most important to you? What is the least important to you? That we have easier access to the skoreline 18 Most important least important is that present area Glassifications become more restrictive
What changes, if any, would you like to see at the lake? More public areas
Additional comments on the Master Plan Revision or about issues that should be studied: L would not want the dassifications/zoning changed to be more restrictive, especially an the big excel arm pear Big Elect Be set where T live.
Comments may be submitted via mail, email, fax or the project website with attention to: Dana Coburn, Chief, Environmental Branch, Planning and Environmental, USACE, Little Rock District, P.O. Box 867, Little Rock, AR 72203. Fax: (501) 324-5605, Email: CESWL-BSMasterPlan@usace.army.mil
Website: http://go.usa.gov/5hGF
Written comments must be postmarked, e-mailed, faxed, or otherwise submitted by September 30, 2014.

41 - 50

51 - 64

65 and older

Age

(optional)

18 - 29

30 - 40



Please use this form to respond to the following three questions that will be asked in this workshop. You may also use this form to provide additional comments about how you would like to see the Bull Shoals Lake Master Plan revised or on the issues that should be studied before a decision is made on Master Plan revisions.

Feel free to take an extra form and send it back by September 30, 2014, to USACE at the addresses below.

as much flucuation from High to how levels - I throw there will be more public usage, but the Visitor awas are quite well managed and boat t	quite
I know there will be more public usage, but the	U
visitor awas are quite well managed and boat t	e
Still moderate	ruffic
What about Bull Shoals Lake is most important to you? What is the least important to you Most important - the pristing environment, an	/
clear un polluted water - In the 40 years	Tio
the elevity has deteriorated a bit but it is	st.11
amazingly clean and inviting	
least imparted would be any hidensity development	
What changes, if any, would you like to see at the lake?	c)
Expansion of suitable boat dock facilities for private	owner
	out acc
road, a community dock would be a ment asset	- with
adding stoke	. 1
Additional comments on the Master Plan Revision or about issues that should be studied	11
There are 5 small docks in our permitted cou	
	velop
	prevs
without adding an additional access road to	the
envivorment 1	
Comments may be submitted via mail, email, fax or the project website with attention to: Dana Coburn Environmental Branch, Planning and Environmental, USACE, Little Rock District, P.O. Box 867, Little Rock, Fax: (501) 324-5605, Email: CESWL-BSMasterPlan@usace.army.mll	
Website: http://go.usa.gov/5hGF	
Written comments must be postmarked, e-mailed, faxed, or otherwise submitted by September 30, 2	2014.
Age 18 – 29 30 – 40 41 – 50 51 – 64 65 and older	
(optional)	



Please use this form to respond to the following three questions that will be asked in this workshop. You may also use this form to provide additional comments about how you would like to see the Bull Shoals Lake Master Plan revised or on the issues that should be studied before a decision is made on Master Plan revisions.

Feel free to take an extra form and send it back by September 30, 2014, to USACE at the addresses below.

	d like t	o see i	in it's 1	natura	l state	
	- 10 W - 10 W - 10 W					
	ull Shoals Lake is					COLD HISED WENTS AND CHARLES
	ng in its				portant	
- mpr	or many	7110011				
Mark alasana	s, if any, would y	au lika ta sa	a at the lake?	11-	Si-Han	-0
vnat change	s, ir any, would y	ou like to se	e at the lake?	No	urther	Change
	mments on the M	A THE RESIDENCE OF THE PARTY OF				
	mments on the M	A THE RESIDENCE OF THE PARTY OF				
		A THE RESIDENCE OF THE PARTY OF				
		A THE RESIDENCE OF THE PARTY OF				
hear	e in No	gtural	State			
Comments	may be submitted vi	a mail, email, f	State State	website with a	ttention to: Dana	Coburn, Chief,
Comments	may be submitted violations and	a mail, email, f	State State	website with a Rock District, P	ttention to: Dana .O. Box 867, Little	Coburn, Chief,
Comments	may be submitted violations and	a mail, email, f nd Environmen 324-5605, Ema	State fax or the project tal, USACE, Little	website with a Rock District, P sterPlan@usace	ttention to: Dana .O. Box 867, Little	Coburn, Chief,
Comments	may be submitted violations and	a mail, email, f nd Environmen 324-5605, Ema Website	fax or the project tal, USACE, Little ail: CESWL-BSMa:	website with a Rock District, P sterPlan@usaco	ttention to: Dana .O. Box 867, Little e.army.mil	Coburn, Chief, e Rock, AR 72203
Comments	may be submitted violations and Fax: (501)	a mail, email, f nd Environmen 324-5605, Ema Website	fax or the project tal, USACE, Little ail: CESWL-BSMa:	website with a Rock District, P sterPlan@usaco	ttention to: Dana .O. Box 867, Little e.army.mil	Coburn, Chief, e Rock, AR 72203 ber 30, 2014.



Please use this form to respond to the following three questions that will be asked in this workshop. You may also use this form to provide additional comments about how you would like to see the Bull Shoals Lake Master Plan revised or on the issues that should be studied before a decision is made on Master Plan revisions.

Feel free to take an extra form and send it back by September 30, 2014, to USACE at the addresses below.

How would yo	u like to see Bu	ıll Shoals Lak	e in 20 years	? Just	the way	it is!
	ull Shoals Lake			What is the	east important	to you?
What changes	s, if any, would	instead	of the	plantet se	deck zon	tines.
200 feet	from our	Property Master Plan R	to the v	1/	at should be st	7/
tes a doct people ass allowed to for skiers	have a dark	even to	complait	y are in	an zoo feet	to they we kes. I
	may be submitted to Branch, Planning a		ax or the projectal, USACE, Little	website with at Rock District, P	O. Box 867, Little	
		Website	: http://go.usa.	gov/5hGF		
Written co	omments must be	postmarked, e-m	nailed, faxed, or	otherwise subm	itted by Septembe	er 30, 2014.
Age (optional)	18 – 29	30 – 40	41 – 50	51 - 64	65 and older	



Please use this form to respond to the following three questions that will be asked in this workshop. You may also use this form to provide additional comments about how you would like to see the Bull Shoals Lake Master Plan revised or on the issues that should be studied before a decision is made on Master Plan revisions.

Feel free to take an extra form and send it back by September 30, 2014, to USACE at the addresses below.

Privacy Act of 1974, 5 U.S.C. § 552a(b)

low would you like to see Bull Shoals Lake in 20 years? My prefence is for it to
remain the same as it is New
What about Bull Shoals Lake is most important to you? What is the least important to you?
Most in noch to Bostine Siching & the college T would have laves
cruiser type bests would not be allowed in the upper pot part of the
csulser type bests would not be allowed in the upper pot part of the
Least important: flood control
What changes, if any, would you like to see at the lake?
More consideration for stable lake level above the MM 34 during the
Fish spann
dditional comments on the Master Plan Revision or about issues that should be studied:
Thank for allowing the public input. Generally speaking except for the comments above I think the present plan should remain.
Comments may be submitted via mail, email, fax or the project website with attention to: Dana Coburn, Chief, Environmental Branch, Planning and Environmental, USACE, Little Rock District, P.O. Box 867, Little Rock, AR 7220 Fax: (501) 324-5605, Email: CESWL-BSMasterPlan@usace.army.mil
Website: http://go.usa.gov/5hGF
Written comments must be postmarked, e-mailed, faxed, or otherwise submitted by September 30, 2014.

41 - 50

51 - 64

65 and older

Age

(optional)

18 - 29

30 - 40



Please use this form to respond to the following three questions that will be asked in this workshop. You may also use this form to provide additional comments about how you would like to see the Bull Shoals Lake Master Plan revised or on the issues that should be studied before a decision is made on Master Plan revisions.

Feel free to take an extra form and send it back by September 30, 2014, to USACE at the addresses below.

Priva	cy Ac	t of 19	974, 3	o U.S	.C. § 552a(
THAT 1	ou like to see B S TRANS CREASE	PAREN	IT LIKE	11 15	AN WATER NOW, NO FIC.
THE FILL OF THE SOME ON THE SOME OF THE SO	EWEN HO ELAKE CT THE ELAKE OF THESE WITH THE S, if any, would AT FIM DOWN, A	OUSES IN THE AND MITTON PEOPLE BOAT AND BOAT BOAT BOAT BOAT BOAT BOAT BOAT BOAT	PLLOWE BETTE F OF F THEN DOCK, ee at the lake PEEK OF S DOCK TO	PRIVA PRIVA PRIVA CLUTIES ETHEY REDO WOULD IN ENIT 13	and the second s
Environmenta	Branch, Planning Fax: (50:	and Environmen 1) 324-5605, Em Website	tal, USACE, Little ail: <u>CESWL-BSMa</u> e: http://go.usa.	e Rock District, P esterPlan@usace gov/5hGF	ttention to: Dana Coburn, Chief, O. Box 867, Little Rock, AR 72203. e.army.mil
Age (optional)	18 – 29	30 – 40	41 – 50	51 – 64	65 and older



Please use this form to respond to the following three questions that will be asked in this workshop. You may also use this form to provide additional comments about how you would like to see the Bull Shoals Lake Master Plan revised or on the issues that should be studied before a decision is made on Master Plan revisions.

Feel free to take an extra form and send it back by September 30, 2014, to USACE at the addresses below.

Privacy Act of 1974,	5 U.S.C. § 552a(b)
----------------------	--------------------

How would yo	u like to see Bu	ll Shoals Lak	e in 20 years	Much	the same as	1+
restricted de Powersite D	ress especially	in the ways er #33.	more ha	OVER COMMEN	of the lake bet	heeh
11 1	ull Shoals Lake			What is the I	east important to yo	ou?
Least impe	netant to not	is the h	umber of pu	blic alless,	haints	
Additional cor No addit to lowersit as these of	nments on the land access or a land with sport small, navour or 100 to 1	Master Plan R 2019 changes Pecific focus V aveas of public marin via mail, email, f.	devision or at between Marke 19ke al	out issues the arkers # 33 keys # 33 + 35 ready have a	to Marker #39 a	god above een#37#3 gss appropri
) 324-5605, Em a	ail: CESWL-BSMa	isterPlan@usace		
Written c	omments must be		and the second s		itted by September 30, 2	2014.
Age (optional)	18 – 29	30 – 40	41-50	51 - 64	65 and older	
Age	omments must be	Website postmarked, e-n	: http://go.usa. nailed, faxed, or	gov/5hGF otherwise subm	itted by September 30, 2	<u>1</u> 014.



Please use this form to respond to the following three questions that will be asked in this workshop. You may also use this form to provide additional comments about how you would like to see the Bull Shoals Lake Master Plan revised or on the issues that should be studied before a decision is made on Master Plan revisions.

Feel free to take an extra form and send it back by September 30, 2014, to USACE at the addresses below.

,					
houses the	Tele hoz not	undeveloped t changed t eveloped ac	hot much s	? I. would record the recreated	akid. I think that
They been the lay and in that it he to visitors. development are should what changes and for hearity reconstructions	Leming to Bull I am proper Le a " wilder This is what I think the be developed to s, if any, would shapen to reco	thous Lale tyon the lal est " feel. is must in the cre mun their protect you like to se eat ion, a-	e Jihu I we ce. Bull S) It provider portunt to many old resorts tell instead a ee at the lake? I mare I many old like to	for makena for makena e. Least is and peaks is of making of Model en see Mosic and difficult	which are indecline. There
	l Branch, Planning a	and Environmen		Rock District, P.	ttention to: Dana Coburn, Chief, .O. Box 867, Little Rock, AR 72203.
		Website	e: http://go.usa.g	ov/5hGF	
Written c	omments must be p	postmarked, e-r	nailed, faxed, or	otherwise subm	nitted by September 30, 2014.
Age	18 – 29	30 – 40	41 – 50	51 – 64	65 and older



Please use this form to respond to the following three questions that will be asked in this workshop. You may also use this form to provide additional comments about how you would like to see the Bull Shoals Lake Master Plan revised or on the issues that should be studied before a decision is made on Master Plan revisions.

Feel free to take an extra form and send it back by September 30, 2014, to USACE at the addresses below.

· ·
How would you like to see Bull Shoals Lake in 20 years? Still very natural,
much like it is currently. The unique and appealing
ospect of Bull should is the truly restful relaxing
atmosphere. Building more high-density are average vould
soverely and negotially impact this character of Kull
Models (are.
What about Bull Shoals Lake is most important to you? What is the least important to you?
most important-maintaining the quietes, restful, natural
character of sull should lake.
Teast important-building resorts/increasing lake traffic
by adding many handers there areas
py acking may solve as a second
What changes, if any, would you like to see at the lake? See below 1
What changes, if any, would you like to see at the take:
V V
Additional comments on the Master Plan Revision or about issues that should be studied:
Deduce the number of over designated currently as
"high-density" especially when accept to those average is
difficult by and.
Specifically-Change "Music Creek Park-Future" to an
drea zoned low-density or environmentally sonsitive.
Comments may be submitted via mail, email, fax of the project website with attention to: Dana Coburn, Chief,
Environmental Branch, Planning and Environmental, USACE, Little Rock District, P.O. Box 867, Little Rock, AR 72203.
Fax: (501) 324-5605, Email: CESWL-BSMasterPlan@usace.army.mil
Website: http://go.usa.gov/5hGF
Written comments must be postmarked, e-mailed, faxed, or otherwise submitted by September 30, 2014.
this (by A
Age 18-29 (30-40) 41-50 51-64 65 and older
(optional)
"high density" and loet
arcessed begrand and
water.



Please use this form to respond to the following three questions that will be asked in this workshop. You may also use this form to provide additional comments about how you would like to see the Bull Shoals Lake Master Plan revised or on the issues that should be studied before a decision is made on Master Plan revisions.

Feel free to take an extra form and send it back by September 30, 2014, to USACE at the addresses below.

					1 ,	
110 /	ou like to see Bu	1 11	4 0	3 Impi	oxments in	2 /
1 trada	2	11 0 1	end of	Month 1	SENDE R. CEDON	Ereck
The ora	do Kun H		Kan I m	went lix	unda like to	2 < 11
a better	Bost Ra	Lp+a	Contesy	Drek.	"Please"	
					east important to you	1.1
1	s, if any, would	주 요즘에 보기를 보기 때문에 다른데	& Boxat	Lake La Ramp, 1	vel to Say A	bout
Additional cor	mments on the	Master Plan F	Revision or al	out issues th	at should be studied:_	
	Branch, Planning	and Environmen	tal, USACE, Little		ention to: Dana Coburn, Cl O. Box 867, Little Rock, AR army.mil	A CONTRACTOR OF THE PARTY OF TH
		Website	:: http://go.usa.g	gov/5hGF		
Written c	omments must be	postmarked, e-n	nailed, faxed, or	otherwise subm	tted by September 30, 201	4.
Age	18 – 29	30 – 40	41 – 50	51 – 64	65 and older	
(optional)				00		



Please use this form to respond to the following three questions that will be asked in this workshop. You may also use this form to provide additional comments about how you would like to see the Bull Shoals Lake Master Plan revised or on the issues that should be studied before a decision is made on Master Plan revisions.

Feel free to take an extra form and send it back by September 30, 2014, to USACE at the addresses below.

The Control of the Co		III Snoais Lak	e in 20 years?	,	
+mpruve1	nents in th	A service of the serv			of Moore Bend Rd
Cedarci	reek, Mo, Th	IS AREA 15	very busy,	especially	on weekends &
holidays.	The boad acc	2655 is Not	the best	LOCALS KDE	othe area mound
Dicked up;	WE would my	at like a k	etter Rais	p, and a	Courtesy dock
	U				0
					east important to you? _
fishinga	rd Reckeat	wonake V	ery impor	tant, as	15 Waterquality
and Correct	vation.		J		
What change	s, if any, would	vou like to se	e at the lake?	Other tic	an what is mention
alone th	e lake lovel	& Kept At	LOFF!		
			171 23		
, , , , , ,		to prepare	10 33.		
		o report	Q33.		
Additional co				out issues th	at should be studied:
Additional co				out issues th	at should be studied:
Additional co				out issues th	at should be studied:
Additional co				out issues th	at should be studied:
Additional co				out issues th	at should be studied:
	mments on the	Master Plan F	Revision or ab		
Comments	mments on the	Master Plan F	Revision or ab	website with at	tention to: Dana Coburn, Chie
Comments	mments on the may be submitted I Branch, Planning	Master Plan F	Revision or ab ax or the project tal, USACE, Little	website with at Rock District, P	tention to: Dana Coburn, Chie O. Box 867, Little Rock, AR 72.
Comments	mments on the may be submitted I Branch, Planning	Master Plan F via mail, email, f and Environmen 1) 324-5605, Ema	ax or the project tal, USACE, Little	website with at Rock District, P sterPlan@usace	tention to: Dana Coburn, Chie O. Box 867, Little Rock, AR 72.
Comments Environmenta	mments on the may be submitted I Branch, Planning Fax: (50)	via mail, email, f and Environmen 1) 324-5605, Ema	ax or the project tal, USACE, Little ail: CESWL-BSMa	website with at Rock District, P sterPlan@usace ov/5hGF	tention to: Dana Coburn, Chie O. Box 867, Little Rock, AR 72.
Comments Environmenta	mments on the may be submitted I Branch, Planning Fax: (50)	via mail, email, f and Environmen 1) 324-5605, Ema	ax or the project tal, USACE, Little ail: CESWL-BSMa	website with at Rock District, P sterPlan@usace ov/5hGF	tention to: Dana Coburn, Chie O. Box 867, Little Rock, AR 72.
Comments Environmenta Written o	mments on the may be submitted I Branch, Planning Fax: (50)	via mail, email, f and Environmen 1) 324-5605, Ema	ax or the project tal, USACE, Little ail: CESWL-BSMa	website with at Rock District, P sterPlan@usace ov/5hGF	tention to: Dana Coburn, Chie O. Box 867, Little Rock, AR 72. e.army.mil itted by September 30, 2014.
Comments Environmenta	mments on the may be submitted I Branch, Planning Fax: (503)	via mail, email, f and Environmen 1) 324-5605, Ema Website postmarked, e-n	ax or the project tal, USACE, Little ail: CESWL-BSMa a: http://go.usa.g	website with at Rock District, P sterPlan@usace ov/5hGF otherwise subm	tention to: Dana Coburn, Chie O. Box 867, Little Rock, AR 72.

 From:
 Townsend, Randall SWL

 To:
 Jim Fisher; Driver, Laurie SWL

 Cc:
 CESWL-BS Master Plan

Subject: RE: [EXTERNAL] Current Master Plan -- Bull Shoals MP Revision; USACE (UNCLASSIFIED)

Date: Thursday, August 14, 2014 11:33:55 AM

Classification: UNCLASSIFIED

Caveats: NONE

Jim,

Here is a link to the 1975 Master Plan:

 $\frac{\text{http://www.swl.usace.army.mil/Portals/50/docs/planningandenvironmental/Bull\%20Shoals\%20Master\%20Plan \ April\%201975\%20-\%201.pdf}{\text{http://www.swl.usace.army.mil/Portals/50/docs/planningandenvironmental/Bull\%20Shoals\%20Master\%20Plan \ April\%201975\%20-\%201.pdf}{\text{http://www.swl.usace.army.mil/Portals/50/docs/planningandenvironmental/Bull%20Shoals%20Master%20Plan \ April\%201975\%20-\%201.pdf}{\text{http://www.swl.usace.army.mil/Portals/50/docs/planningandenvironmental/Bull%20Shoals%20Master%20Plan \ April%201975\%20-\%201.pdf}{\text{http://www.swl.usace.army.mil/Portals/50/docs/planningandenvironmental/Bull%20Shoals%20Master%20Plan \ April%201975\%20-\%201.pdf}{\text{http://www.swl.usace.army.mil/Portals/50/docs/planningandenvironmental/Bull%20Shoals%20Master%20Plan \ April%201975\%20-\%201.pdf}{\text{http://www.swl.usace.army.mil/Portals/50/docs/planningandenvironmental/Bull%20Shoals%20Master%20Plan \ April%201975\%20-\%201.pdf}{\text{http://www.swl.usace.army.mil/Portals/50/docs/planningandenvironmental/Bull%20Shoals%20Master%20Plan \ April%201975\%20-\%201-\text{http://www.swl.usace.army.mil/Portals/50/docs/planningandenvironmental/Bull%20Shoals%20Master%20Plan \ April%201975\%20-\text{http://www.swl.usace.army.mil/Portals/50/docs/planningandenvironmental/Bull%20Shoals%20Master%20Plan \ April%201975\%20-\text{http://www.swl.usace.army.mil/Portals/50/docs/planningandenvironmental/Bull%20Shoals%20Master%20Plan \ April%201975\%20-\text{http://www.swl.usace.army.mil/Portals/50/docs/planningandenvironmental/Bull%20Shoals%20Master%20Plan \ April%201975\%20-\text{http://www.swl.usace.army.mil/Portals/50/docs/planningandenvironmental/Bull%20Shoals%20Master%20Plan \ April%201975\%20-\text{http://www.swl.usace.army.mil/Portals/50/docs/planningandenvironmental/Bull%20Shoals%20Master%20Planningandenvironmental/Bull%20Shoals%20Master%20Planningandenvironmental/Bull%20Shoals%20Master%20Planningandenvironmental/Bull%20Shoals%20Master%20Master%20Master%20Master%20Master%20Master%20Master%20Master%20Master%20Master%20Master%20Master%20Master%20Master%20Master%20Master%20Master%20Ma$

Thanks

Randall "Jay" Townsend Public Affairs & Social Media Little Rock District U.S. Army Corps of Engineers randall.townsend@usace.army.mil

Office: 501-324-5551 Cell: 501-231-9103

Download our free App & connect with us on social media

http://about.me/usacelittlerock

-----Original Message-----

From: Privacy Act of 1974, 5 U.S.C. § 552a(b) Sent: Wednesday, August 13, 2014 2:07 PM To: Townsend, Randall SWL; Driver, Laurie SWL

Cc: CESWL-BS Master Plan

Subject: [EXTERNAL] Current Master Plan -- Bull Shoals MP Revision; USACE

Mr. Townsend / Ms. Driver:

I've learned of the Corp's recent effort to initiate revision of the current master plan for the Bull Shoals Project. I've reviewed the news release, revision webpage, and otherwise searched the Corp's project website but was unable to locate the current master plan for review -- could you send me a scanned copy and/or would the Corp publish a link to this document for folks to review?

Thank you,



. swl. usace. army. mil/Media/NewsReleases/tabid/7165/Article/493980/corps-to-host-workshops-for-bull-shoals-master-plan-revisions. aspx

http://www.swl.usace.army.mil/Missions/Planning/BullShoalsLakeMasterPlanRevision.aspx

Privacy Act of 1974, 5 U.S.C. § 552a(b)

Confidentiality Notice: The information contained in this e-mail and any attachments may be confidential and/or privileged. If you are not an intended recipient, you are hereby notified that any dissemination, distribution or copying of this e-mail is strictly

prohibited. If you have received this e-mail in error, please notify the sender and permanently delete the e-mail and any attachments immediately. You should not retain, copy or use this e-mail or any attachment for any purpose, nor disclose all or any part of the contents to any other person. Thank You.

--



Confidentiality Notice: The information contained in this e-mail and any attachments may be confidential and/or privileged. If you are not an intended recipient, you are hereby notified that any dissemination, distribution or copying of this e-mail is strictly prohibited. If you have received this e-mail in error, please notify the sender and permanently delete the e-mail and any attachments immediately. You should not retain, copy or use this e-mail or any attachment for any purpose, nor disclose all or any part of the contents to any other person. Thank You.

Classification: UNCLASSIFIED

Caveats: NONE

From: Privacy Act of

To: Townsend, Randall SWL

Cc: <u>Driver, Laurie SWL</u>; <u>CESWL-BS Master Plan</u>

Subject: Re: [EXTERNAL] Current Master Plan -- Bull Shoals MP Revision; USACE (UNCLASSIFIED)

Date: Thursday, August 14, 2014 12:48:23 PM

Mr. Townsend:

Thank you for your quick action on this! This will be helpful in preparing thoughtful comments. I'm sure you had to put some effort into getting that old thing scanned.

On the aforementioned webpage, 31 supplements to 1975 plan were referenced. I assume these are indexed and that the index and specific items could also be made available on the web?

Again, thank you very much for your attention to this.

Cordially,





The information contained in this e-mail and any attachments may be confidential and/or privileged. If you are not an intended recipient, you are hereby notified that any dissemination, distribution or copying of this e-mail is strictly prohibited. If you have received this e-mail in error, please notify the sender and permanently delete the e-mail and any attachments immediately. You should not retain, copy or use this e-mail or any attachment for any purpose, nor disclose all or any part of the contents to any other person. Thank You.

On Thu, Aug 14, 2014 at 11:33 AM, Townsend, Randall SWL <Randall.Townsend@usace.army.mil> wrote:

Classification: UNCLASSIFIED

Caveats: NONE



link to the 1975 Master Plan:

http://www.swl.usace.army.mil/Portals/50/docs/planningandenvironmental/Bull%20Shoals%20Master%20Plan_April%201975%20-%201.pdf

Thanks

Randall "Jay" Townsend Public Affairs & Social Media Little Rock District U.S. Army Corps of Engineers randall.townsend@usace.army.mil

Office: 501-324-5551 Cell: 501-231-9103

Download our free App & connect with us on social media http://about.me/usacelittlerock

----Original Message-----

From: Privacy Act of 1974, 5 U.S.C. § 552a(b) Sent: Wednesday, August 13, 2014 2:07 PM To: Townsend, Randall SWL; Driver, Laurie SWL

Cc: CESWL-BS Master Plan

Subject: [EXTERNAL] Current Master Plan -- Bull Shoals MP Revision; USACE

Mr. Townsend / Ms. Driver:

I've learned of the Corp's recent effort to initiate revision of the current master plan for the Bull Shoals Project. I've reviewed the news release, revision webpage, and otherwise searched the Corp's project website but was unable to locate the current master plan for review -- could you send me a scanned copy and/or would the Corp publish a link to this document for folks to review?

Thank you,



www.swl.usace.army.mil/Media/NewsReleases/tabid/7165/Article/493980/corps-to-host-workshops-for-bull-shoals-master-plan-revisions.aspx

http://www.swl.usace.army.mil/Missions/Planning/BullShoalsLakeMasterPlanRevision.aspx



Confidentiality Notice: The information contained in this e-mail and any attachments may be confidential and/or privileged. If you are not an intended recipient, you are hereby notified that any dissemination, distribution or copying of this e-mail is strictly prohibited. If you have received this e-mail in error, please notify the sender and permanently delete the e-mail and any attachments immediately. You should not retain, copy or use this e-mail or any attachment for any purpose, nor disclose all or any part of the contents to any other person. Thank You.



Confidentiality Notice: The information contained in this e-mail and any attachments may be confidential and/or privileged. If you are not an intended recipient, you are hereby notified that any dissemination, distribution or copying of this e-mail is strictly prohibited. If you have received this e-mail in error, please notify the sender and permanently delete the e-mail and any attachments immediately. You should not retain, copy or use this e-mail or any attachment for any purpose, nor disclose all or any part of the contents to any other person. Thank You.

Classification: UNCLASSIFIED

Caveats: NONE

 From:
 Townsend, Randall SWL

 To:
 Jim Fisher; Driver, Laurie SWL

 Cc:
 CESWL-BS Master Plan

Subject: RE: [EXTERNAL] Current Master Plan -- Bull Shoals MP Revision; USACE (UNCLASSIFIED)

Date: Wednesday, August 13, 2014 2:56:41 PM

Classification: UNCLASSIFIED

Caveats: NONE



I will have the current Master Plan on the website shortly. Thanks for bringing this to our attention.

Randall "Jay" Townsend
Public Affairs & Social Media
Little Rock District
U.S. Army Corps of Engineers
randall.townsend@usace.army.mil

Office: 501-324-5551 Cell: 501-231-9103

Download our free App & connect with us on social media

http://about.me/usacelittlerock

-----Original Message-----

From: Privacy Act of 1974, 5 U.S.C. § 552a(b) Sent: Wednesday, August 13, 2014 2:07 PM To: Townsend, Randall SWL; Driver, Laurie SWL

Cc: CESWL-BS Master Plan

Subject: [EXTERNAL] Current Master Plan -- Bull Shoals MP Revision; USACE

Mr. Townsend / Ms. Driver:

I've learned of the Corp's recent effort to initiate revision of the current master plan for the Bull Shoals Project. I've reviewed the news release, revision webpage, and otherwise searched the Corp's project website but was unable to locate the current master plan for review -- could you send me a scanned copy and/or would the Corp publish a link to this document for folks to review?

Thank you,



http://www.swl.usace.army.mil/Media/NewsReleases/tabid/7165/Article/493980/corps-to-host-workshops-for-bull-shoals-master-plan-revisions.aspx

http://www.swl.usace.army.mil/Missions/Planning/BullShoalsLakeMasterPlanRevision.aspx

Privacy Act of 1974, 5 U.S.C. § 552a(b)

Confidentiality Notice: The information contained in this e-mail and any attachments may be confidential and/or privileged. If you are not an intended recipient, you are hereby notified that any dissemination, distribution or copying of this e-mail is strictly prohibited. If you have received this e-mail in error, please notify the sender and permanently delete the e-mail and any attachments immediately. You should not retain, copy or use this e-mail or any attachment for any purpose, nor disclose all or any part of the contents to any other person. Thank You.



Confidentiality Notice: The information contained in this e-mail and any attachments may be confidential and/or privileged. If you are not an intended recipient, you are hereby notified that any dissemination, distribution or copying of this e-mail is strictly prohibited. If you have received this e-mail in error, please notify the sender and permanently delete the e-mail and any attachments immediately. You should not retain, copy or use this e-mail or any attachment for any purpose, nor disclose all or any part of the contents to any other person. Thank You.

Classification: UNCLASSIFIED

Caveats: NONE

From: CESWL-BS Master Plan

To: CESWL-BS Master Plan

Subject: RE: [EXTERNAL] Information (UNCLASSIFIED)

Date: Thursday, August 14, 2014 10:59:32 AM

Classification: UNCLASSIFIED

Caveats: NONE



I would ask that you please visit our website, http://go.usa.gov/5JcC, for more information about the Bull Shoals Lake Master Plan revision process. You will find a fact sheet as well as the comment form for this phase of the process. The comment form has specific questions we are looking for answers to help us focus on the public's concerns.

We are accepting comments from now through September 30, 2014. We look forward to hearing from you!

Thank you,

Dana Coburn on behalf of the Bull Shoals Master Plan Revision Team

-----Original Message-----

From: Privacy Act of 1974, 5 U.S.C. § 552a(b) Sent: Thursday, August 14, 2014 12:11 AM

To: CESWL-BS Master Plan Subject: [EXTERNAL] Information

I was sent this mes from neighbor's that I have on bulk shoals lake near oakland arkansas could you send info on what changes are saught

Privacy Act of 1974, 5 U.S.C. § 552a(b)

Classification: UNCLASSIFIED

Caveats: NONE



Please use this form to respond to the following three questions that will be asked in this workshop. You may also use this form to provide additional comments about how you would like to see the Bull Shoals Lake Master Plan revised or on the issues that should be studied before a decision is made on Master Plan revisions.

Feel free to take an extra form and send it back by September 30, 2014, to USACE at the addresses below.

Privac	cy Act o	f 1974	, 5 U.	S.C.§	552a(b)
How would yo	ou like to see Bu	ıli Shoals Lak	e in 20 years	? Buited	Pristing	s it is how
What about B					least importan	t to you?
What changes	s, if any, would	you like to se	e at the lake	? None		
, No d	mments on the hanges in the i	Apper Moss	Duri arm			studied:3 as the
Environmenta		and Environmen () 324-5605, Ema Website	tal, USACE, Little ail: CESWL-BSM e: http://go.usa.	e Rock District, P asterPlan@usac gov/5hGF	.O. Box 867, Little e.army.mil	e Rock, AR 72203.
Age (optional)	18 – 29	30 – 40	4150	51 – 64	65 and older	



Please use this form to respond to the following three questions that will be asked in this workhop. You may also use this form to provide additional comments about how you would like to see the Bull Shoals Lake Master Pio. The issues that should be studied before a decision is made on Master Plan revisions.

Feel free to take an extra form and send it back by September 30, 2014, to USACE at the addresses below.

Privacy Act of 1974,	5 U.S.C. § 552a(b)
----------------------	--------------------

E					,	
How would vo	ou like to see Bu	Il Shoals Lake	e in 20 year	=> The	come slow grow	7h
which ha	is ben ma	intained 3	sther mx	Dad was to	le Arpa Manager to	ir
(aney Moun)	tain Missayn	anservation	Refuge 4	here I gre	w up. We were wh	eh .
President In	yman gedicated	it and spe	my every	Assible mon		With
ny se aga	15 for my fair	ally on the	nue to Phio	a major ju	e it change valich be	Tope I
90 00 0011 9	- 10 Hy lum	7	1			
What about B	"Memorilg SPA	s most impor		What is the	east important to you?	
T. IFFE V	memories spin	11 WILL TO	y willy.			
						_
Milest alegans	. 16	and the terms	a a b b b a dades	2 Few Y	n Nohe	
what changes	s, if any, would y	ou like to see	e at the lake	15.00	0 / 10	
Additional cor	mments on the	laster Plan R	evision or a	bout issues th	at should be studied:	,
1/VO Cha	inges in the	upper /	11550UTI OF	K- 16	May KP15#33 + #39 91	d
about to fo	INPRAME PAM: 1	The areas	hothern M	arkors HI	1) Harvow, & givenay na	26
ensugh will	un same of H	1.7	4011	antiful draw	of the lake would	in Din
MINCY Cohes	ruation Areas	-11	11 11/1	1995 Runch	and should be left as	5.
Comments	may be submitted v	ia mail, email, fa	ax or the proje	ct website with a	ttention to: Dana Coburn, Chie	ef,
Environmenta	I Branch, Planning a	nd Environment) 324-5605, Em a	tal, USACE, Litt	le Rock District,	P.O. Boy 667, Little Rock, AR 72	203.
	Fax. (501)		e: http://go.usa		ari nv.mil	
Written	comments must be r				itte d by september 30, 2014.	
whitehic	omments must be p	Jostinarkeu, e-ii	ianeu, iaxeu, c	"Merwise subm	itte a by september 50, 2014.	
Age	18 - 29	30 - 40	41-50	51-64	65 and older	
(optional)			5			

Appendix G Agency Scoping Comments

Agency Scoping Workshop Notes, Priorities Exercise Results Agency Comments

 From:
 Coburn, Dana O SWL

 To:
 CESWL-BS Master Plan

Subject: FW: Bull Shoals Lake Master Plan - Agency Scoping Meeting 8/21/2014 (UNCLASSIFIED)

Date: Thursday, August 14, 2014 12:33:35 PM

Classification: UNCLASSIFIED

Caveats: NONE

-----Original Message-----

From: Privacy Act of 1974, 5 U.S.C. § 552a(b)

Sent: Thursday, August 14, 2014 12:10 PM

To: Coburn, Dana O SWL

Cc: Privacy Act of 1974, 5 U.S.C. § 552a(b)

Subject: [EXTERNAL] Bull Shoals Lake Master Plan - Agency Scoping Meeting 8/21/2014

Dana -

Privacy Act of 1974, 5 U.S.C. § 552a(b)


will

be attending the Bull Shoals Lake Master Plan agency scoping meeting scheduled for Thursday, August 21, 2014, in Mountain Home, Arkansas. We appreciate the invitation and being included in the Bull Shoals Lake Master Plan revision process.

Also, please update your records to include me as your Southwestern point of contact for these kinds of activities, initiatives, and correspondence in the future.

Southwestern point of contact for these kinds of activities, initiatives, and correspondence in the future.

Privacy Act of 1974, 5 U.S.C. § 552a(b)



Caveats: NONE

From: <u>Coburn, Dana O SWL</u>

To: <u>CESWL-BS Master Plan</u>; <u>Singleton, Robert SWL</u>; <u>Porter, Tony SWL</u>

Subject: FW: Revision of Bull Shoals Master Plan - Scoping Meeting on Environmental Assessment (UNCLASSIFIED)

Date: Friday, August 15, 2014 3:22:58 PM

Classification: UNCLASSIFIED

Caveats: NONE

Please add this to the Agency Comment folder.

Thanks, Dana

-----Original Message-----

From: Privacy Act of 1974, 5 U.S.C. § 552a(b)

Sent: Friday, August 15, 2014 3:16 PM

To: Coburn, Dana O SWL

Subject: [EXTERNAL] Revision of Bull Shoals Master Plan - Scoping Meeting on Environmental

Assessment

Ms. Coburn: EPA is interested in the Corps update of the Bull Shoals Plan, however, we cannot attend the scoping meeting. We take this opportunity to ask that the Clean Water Act Section 404(b)(1) Guidelines be fully implemented in this planning. Thank you for inviting us to participate.

Classification: UNCLASSIFIED

Caveats: NONE

Department of Finance and Administration

OFFICE OF INTERGOVERNMENTAL SERVICES

1515 West Seventh Street, Suite 417 Post Office Box 8031 Little Rock, Arkansas 72203-8031 Phone: (501) 682-1074 Fax: (501) 682-5206 http://www.state.ar.us/dfa

September 17, 2014

Ms. Dana Coburn, Chief, Environmental Branch Planning and Environmental USACE, Little Rock District P.O. Box 867 Little Rock, Arkansas 72203

RE: For Your Information - Planning and Environmental Division Environmental Branch

Dear Ms. Coburn:

The State Clearinghouse has received the above document pursuant to the Arkansas Project Notification and Review System.

To carry out the review and comment process, this document was forwarded to members of the Arkansas Technical Review Committee. Resulting comments received from the Technical Review Committee which represents the position of the State of Arkansas are attached.

The State Clearinghouse wishes to thank you for your cooperation with the Arkansas Project Notification and Review System.

Sincerely,

Tracy L. Copeland Manager

State Clearinghouse

TLC/cc Enclosure

CC: Randy Young, ANRC



Arkansas Natural Resources Commission



J. Randy Young, PE Executive Director 101 East Capitol, Suite 350 Little Rock, Arkansas 72201 http://www.anrc.arkansas.gov/ Phone: (501) 682-1611 Fax: (501) 682-3991 E-mail: anrc@arkansas.gov

SEP 1 6 2014

INTERGOVERNMENTAL

SERVICES STATE CLEARINGHOUSE

Mike Beebc Governor

MEMORANDUM

TO:

Mr. Tracy Copeland, Manager

state Clearinghouse

FROM:

Mr. J. Randy Young, P.E., and Chairman

Technical Review Committee

SUBJECT:

FOR YOUR INFORMATION

Planning and Environmental Division

Environmental Branch

DATE:

NO DATE

Members of the Technical Review Committee have reviewed the above referenced project; the Little Rock District Corps of Engineer is revising the Bull Shoals Lake Master Plan, which was last updated in 1975.

The Master Plan guides the management of government-owned and leased lands around the lake. Decisions about land use classifications in the Master Plan may affect future management of natural resources and recreational opportunities. Input from the agencies will help define the needed revisions to the draft plan, which is scheduled for public review in the summer of 2015.


The purpose of the update is to bring the Master Plan into compliance with current Corps policies and regulations, identify usage trends and customer needs, and balance shoreline uses with natural resource management. Updates to the plan are expected to review current management practices of the lake and to take advantage of current technologies.

The planning process will include an analysis of potential effects on the natural and social environment, including fish and wildlife, recreational opportunities, economics, land use, cultural and historic resources, aesthetics, and public health and safety.

The Committee supports this project.

Agency comments are included for your review. The opportunity to comment is appreciated.

JRY/ddavis



5016823991

OFFICE OF INTERGOVERNMENTAL SERVICES

1515 West Seventh Street, Suite 305 Post Office Box 8031 Little Rock, Arkansas 72203-8031 Phone: (501) 682-1074 Fax: (501) 682-5206 http://www.state.ar.us/dfa

MEMORANDUM

TO:

All Technical Review Committee Members

FROM:

Capeland, Manager - State Clearinghouse

DATE:

August 8, 2014

SUBJECT:

For Your Information - Planning and Environmental Division Environmental Branch

Please review the above stated document under provisions of Section 404 of the Clean Water Act, Section 102(2) of the National Environmental Policy Act of 1969 and the Arkansas Project Notification and Review System.

Your comments should be returned by For Your Information to Mr. Randy Young, Chairman, Technical Review Committee, 101 E. Capitol, Suite 350, Little Rock, AR 72203.

NOTE:

It is Imperative that your response be in to the ANRC office by the date requested. Should your Agency anticipate having a response which will be delayed beyond the stated deadline for comments, please contact Ms. Debby Davis of the ANRC at (501) 682-3830 or the State Clearinghouse Office.

Comments Attached	Support with Following Conditions
No Comments	Non-Degradation Certification Issues (Applies to ADEQ Only)
10 Carro	
	P Agency ANRC Date 8-20-1

OFFICE OF INTERGOVERNMENTAL SERVICES

1515 West Seventh Street, Suite 305 Post Office Box 8031 Little Rock, Arkansas 72203-8031 Phone: (501) 682-1074 Fax: (501) 682-5206 http://www.state.ar.us/dfa

MEMORANDUM

RECEIVED

TO:

All Technical Review Committee Members

AUG 1 2 200

FROM:

Tracy L. Copeland, Manager - State Clearinghouse

ENVIRONMENTAL DIVISION

DATE:

August 8, 2014

SUBJECT:

For Your Information - Planning and Environmental Division Environmental Branch

Please review the above stated document under provisions of Section 404 of the Clean Water Act, Section 102(2) of the National Environmental Policy Act of 1969 and the Arkansas Project Notification and Review System.

Your comments should be returned by <u>For Your Information</u> to Mr. Randy Young, Chairman, Technical Review Committee, 101 E. Capitol, Suite 350, Little Rock, AR 72203.

NOTE:

It is Imperative that your response be in to the ANRC office by the date requested. Should your Agency anticipate having a response which will be delayed beyond the stated deadline for comments, please contact Ms. Debby Davis of the ANRC at (501) 682-3830 or the State Clearinghouse Office.

Support	Do Not Support (Comments Attached)	
Comments Attached	Support with Following Conditions	
No Comments	Non-Degradation Certification Issues (Applies to ADEQ Only) RECEIVED)
	AUG 1 9 2014	
	INTERGOVERNMENTA SERVICES STATE CLEARINGHOUS	- 1

Name(print) BILL BALLEY Agency AHTS Date 8/14/16

Telephone Number 501-569-2520



Department of Energy

Southwestern Power Administration One West Third Street Tulsa, Oklahoma 74103-3502

SEP 1 9 2014

Ms. Dana Coburn Chief, Environmental Branch Planning and Environmental Division U.S. Army Corps of Engineers, Little Rock District P.O. Box 867 Little Rock, AR 72203

Dear Ms. Coburn.

Thank you for the opportunity to provide input on the update of the Bull Shoals Lake Master Plan (Master Plan). As the Federal agency responsible for scheduling and marketing the hydroelectric power and energy from the Bull Shoals project, Southwestern Power Administration (Southwestern) has comments regarding the update to the Master Plan.

First and foremost, any updates made to the Master Plan should not negatively impact current hydroelectric power operations at the Bull Shoals project. Hydroelectric power is one of the two original Congressionally authorized purposes of the project, and Southwestern applies a portion of the revenues collected each year to paying off the U.S. taxpayers' investment, plus interest, in the Bull Shoals project facilities, as well as a large portion of the annual operation and maintenance costs. Therefore, other project uses should not receive additional benefits to the detriment of hydroelectric power.

Additionally, as discussed in section 2-04. Project Operation (page 2-5) and as shown in Plate 1 (following page 2-5) of the current Master Plan, lake users should be made aware in the Master Plan update that lake levels will fluctuate depending on a variety of factors, including rainfall (or lack thereof), flood control operations, and power demand. Prior to the construction of additional facilities in or around Bull Shoals Lake, developers should continue to be informed of these routine and sometimes significant fluctuations, especially with the potential increase in both magnitude and duration of such fluctuations due to the implementation of minimum flows.

Southwestern also supports efforts to improve the water quality at Bull Shoals Lake. In addition to improving recreation and fish habitat, increased water quality has a positive impact on the severity of seasonal depleted dissolved oxygen (DO) conditions in the lake. Improved DO in the lake and subsequent hydropower releases downstream will allow Southwestern to maintain operational flexibility at the Bull Shoals project during the low DO season, which historically occurs during the months of July through November.

Finally, when designating lands for project operations, please keep in mind that the upcoming major rehabilitation of the Bull Shoals hydroelectric units may require an increase in the footprint of the Bull Shoals switchyard. A sufficient buffer around the current switchyard should be included as project operations land to allow for potential expansion.

Southwestern appreciates the opportunity to provide input for the Master Plan update. If you have any questions or comments, please contact Ashley Corker at (918) 595-6682 or ashley.corker@swpa.gov.

Sincerely,

Fritha Ohlson

Director

Division of Resources and Rates



Mike Knoedl Director Mike Armstrong Deputy Director

Arkansas Game and Fish Commission

Ricky Chastain Deputy Director Jeff Crow Deputy Director

September 26, 2014

Dana Coburn
USACE-Little Rock District
Planning & Environmental Division
P.O. Box 867
Little Rock, AR 72203-0867

Re: Bull Shoals Lake Master Plan

Ms. Coburn,

Biologists with the Arkansas Game & Fish Commission (AGFC) have reviewed the public notice and attended the August 21, 2014 scoping meeting for the above referenced project.

Bull Shoals Lake is a nationally known warm water fishery and travel destination for bass and walleye anglers from across the country. AGFC has concerns that restricting access to certain areas of the lake by boat type (canoe, kayak) would limit fishing opportunities for sport fish anglers.

Currently, USACE agreement with the AGFC prevents the construction of fish habitat structure (brush piles) in water less than 25' in depth. AGFC requests that zones be established in designated coves and creek arms that would allow for the placement of shallow fish habitat structure near shore. These areas could be clearly marked with signs indicating shallow water fish habitat areas.

The opportunity to comment is appreciated.

Sincerely,

Jennifer Elise Sheehan

Chief, Federal Regulatory Program

United States Department of the Interior



FISH AND WILDLIFE SERVICE Missouri Ecological Services Field Office

101 Park DeVille Drive, Suite A
Columbia, Missouri 65203-0057
Phone: (573) 234-2132 Fax: (573) 234-2181

September 29, 2014



Dana Coburn, Chief Environmental Branch Planning and Environmental Branch Little Rock District U.S. Army Corps of Engineers P.O. Box 867 Little Rock, Arkansas 72203-0867

Re: Bull Shoals Lake Master Plan Revision

Dear Mr. Coburn

This letter is in regards to your notice dated August 6, 2014, of your agency's plans to revise the Bull Shoals Lake Master Plan. These comments are provided under the authority of the Fish and Wildlife Coordination Act (16 U.S.C. 661 et seq.), National Environmental Policy Act of 1969 (42 U.S.C. 4321-4347), and Endangered Species Act, as amended (16 U.S.C. 1531-1544).

The Tumbling Creek cavesnail (*Antrobia* culveri) was emergency listed December 27, 2001(U.S. Fish and Wildlife Service 2001) and subsequently listed on August 14, 2002 (U.S. Fish and Wildlife Service 2011). An approved recovery plan was completed for this species on September 15, 2003 and a 5-year review was completed on March 21, 2014 (U.S. Fish and Wildlife Service 2014). The listing and designation of critical habitat for the Tumbling Creek cavesnail have occurred since the last revision of the Bull Shoals Lake Master Plan in 1975. One reason identified for the decline of Tumbling Creek cavesnail was sedimentation (U.S. Fish and Wildlife Service 2001; 2002; 2003, pp. 14-17). While a number of factors have been postulated to assess the origin of sedimentation, one item identified is backwater flooding upstream from Bull Shoals Reservoir into Big Creek and then Tumbling Creek (U.S. Fish and Wildlife Service 2003, pp. 22). Backwater flooding from Bull Shoals Reservoir during high water events can slow normal stream discharges from Tumbling Creek and this is likely to cause increased silt deposition. Thus, both the species and its critical habitat can be affected.

Most recently, a new threat to the species has been identified. Ringed crayfish (*Orconectes neglectus neglectus*) is not native to Tumbling Creek or the Big Creek Basin but its numbers have increased within Tumbling Creek and it is considered by crayfish and snail experts to be a significant threat to the Tumbling Creek cavesnail as crustaceans are known predators on aquatic

snails (U.S. Fish and Wildlife Service 2014, pp. 7, 11-12). Most experts believe that this now invasive species of crayfish has migrated upstream from Bull Shoals Reservoir into Big Creek and eventually into Tumbling Creek. Due to this new threat to *Antrobia culveri*, the Ozark Underground Laboratory initiated a program to capture and remove the Ringed crayfish from Tumbling Creek. Since then, approximately 1400 crayfish have been removed (Tom Aley, Ozark Underground Laboratory, pers. comm. Sep. 2014). To date cavesnail numbers have not yet rebounded, but such a hopeful response may take an unanticipated amount of time to be realized.

Given this new information and the potential threats from Bull Shoals Reservoir, an update on the Bull Shoals Lake Master Plan and related NEPA documentation should include an assessment on the potential adverse effects to Tumbling Creek cavesnail and its designated critical habitat. Such an evaluation should be undertaken through Section 7(a)(2) consultation between the COE and our office.

If you have any questions regarding these comments, please contact me or Dr. Paul McKenzie at 573-234-2132, at extensions 166 and 107, respectively.

Sincerely,

Amy Salveter Field Supervisor

cc: USACE, Mountain Home, AR (Attn: Bruce Caldwell)

USFWS, Conway, AR (Attn: Chris Davidson)
MDC, Jefferson City, MO (Attn: Janet Sternberg)
MDC, Springfield, MO (Attn: Rhonda Rimer)

Ozark Underground Laboratory, Protem, MO (Attn: Tom Aley)

Missouri Western State University, St. Joseph, MO (Attn: David Ashley)

Literature Cited

- U.S. Fish and Wildlife Service. 2001. Endangered and Threatened Wildlife and Plants; Listing the Tumbling Creek Cavesnail as Endangered. Fed. Reg. 66(248): 66803-66811.
- U.S. Fish and Wildlife Service. 2002. Endangered and Threatened Wildlife and Plants; Determination of Endangered Status for the Tumbling Creek Cavesnail as Endangered. Fed. Reg. 67(157): 52879-52889.
- U.S. Fish and Wildlife Service. 2003. Tumbling Creek Cavesnail Recovery Plan. Minneapolis, MN. 93pp + appendices.
- U.S. Fish and Wildlife Service. 2011. Endangered and Threatened Wildlife and Plants; Designation of Critical Habitat for the Tumbling Creek Cavesnail as Endangered. Fed. Reg. 76(124): 37663-37677.
- U.S. Fish and Wildlife Service. 2014. Tumbling Creek Cavesnail (*Antrobia culveri*) 5-Year Review: Summary and Evaluation. Columbia, MO. 24pp.

 From:
 Coburn, Dana O SWL

 To:
 CESWL-BS Master Plan

 Cc:
 Porter, Tony SWL

Subject: FW: [EXTERNAL] Bull Shoals Master Plan Scoping Comments (UNCLASSIFIED)

Date: Tuesday, September 30, 2014 12:21:04 PM

Attachments: ScopingComments.pdf

Importance: High

Classification: UNCLASSIFIED

Caveats: NONE

FYI

----Original Message-----

From: Privacy Act of 1974, 5 U.S.C. § 552a(b) Sent: Tuesday, September 30, 2014 12:19 PM

To: Coburn, Dana O SWL

Cc: Amy Salveter

Subject: [EXTERNAL] Bull Shoals Master Plan Scoping Comments

To Recipient:

In an effort to improve conservation and efficiency, the Arkansas field office of the US Fish and Wildlife Service in Conway, Arkansas is implementing the following. The office policy for many of our comments, recommendations and courtesy copies pertaining to concurrence letters, Section 10/404s, etc. may now be transmitted by e-mail files in *.PDF format. To view the PDF format Adobe Acrobat Reader must be installed on your computer. If you do not have Adobe Acrobat Reader, you may download and install the free software on your computer by following the online instructions at the following location.

http://www.adobe.com/products/acrobat/readermain.html

If you require a hard copy to be mailed or need further assistance, please contact Lindsey Lewis at (501) 513-4489, otherwise this will be the only copy you will receive.

Thank you,



Classification: UNCLASSIFIED

Caveats: NONE

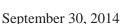


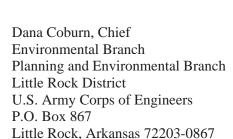
United States Department of the Interior

FISH AND WILDLIFE SERVICE

110 S. Amity Road, Suite 300 Conway, Arkansas 72032

Tel.: 501/513-4470 Fax: 501/513-4480





Dear Ms. Coburn

This letter is in regards to your notice dated August 6, 2014, of your agency's plans to revise the Bull Shoals Lake Master Plan. These comments are provided under the authority of the Fish and Wildlife Coordination Act (16 U.S.C. 661 et seq.), National Environmental Policy Act of 1969 (42 U.S.C. 4321-4347), and Endangered Species Act, as amended (16 U.S.C. 1531-1544) for the State of Arkansas. Additional comments may be provided by Service offices in other states.

The following federally listed threatened and endangered species are known to occur in this region: Gray Bat (Myotis grisescens), Indiana Bat (Myotis sodalis), Ozark Cavefish (Amblyopsis rosae), Ozark Bigeared Bat (Corynorhinus townsendii ingens), Snuffbox (Epioblasma triquetra), Rabbitsfoot (Quadrula cylindrica cylindrica) and proposed endangered Northern Long- eared Bat (Myotis septentrionalis). In addition, the federally protected Bald Eagle (Haliaeetus leucocephalus) is also known to occur in this region.

The following best management practices (BMPs) do not override other BMPs that may have been specified to use from other sources, but are in addition to those instructions.

Erosion and Sediment Control

BMPs should be implemented for all construction projects within karst landscapes. BMPs should include filter fences, straw bales, interceptor dikes and swales, sediment traps, ditch checks, detention basins, mulching, seeding, and/or revegetation as appropriate. Mats or netting should be applied on steep slopes and stream banks. Erosion and sediment control measures should be sized to handle at least the 25 year flood and 24-hour storm event. Erosion and sediment control BMP's should be implemented to prevent sediment and contaminants from entering groundwater.

It is important that construction plans reduce erosion and sedimentation into streams and karst features by:

- Identifying areas with potential for erosion problems prior to construction initiation.
- Avoiding wetlands and low lying areas.
- Restoring steep embankments with seed, mulch, fertilizer, and implementing erosion control measures such as silt fences, straw bales, matting, and sediment traps. Soil stabilization



immediately after earth work is complete is critical.

- Restoring steep approaches to stream crossings by seeding, mulching, fertilizing, and
 implementing erosion control measures such as silt filter fences, ditch checks, straw bales,
 matting, and sediment traps. It is critical that restoration be implemented immediately after
 construction.
- On approaches to stream crossings, drainage control structures should be located at the top and base of the slope/bank. Runoff should be routed to stable slopes on either side of the right of way, or routed via temporary conveyance structures to the base of the approach slope where it can infiltrate into the stream bank and eventually seep back to the channel.

Construction in Sensitive Areas

As the true extent of the underground environment is difficult to clearly delineate, undiscovered karst features; such as cave openings, sinkholes, and underground passages may occur on or near a project site, even in previously developed areas. Therefore, the Service recommends the following precautionary measures be taken to avoid impacts to groundwater and sensitive or endangered species which may inhabit karst features not previously surveyed.

- 1. Survey existing and any new right of ways for karst features such as caves, sinkholes, losing streams, and springs.
- 2. Establish a natural area of 300 feet or greater around any cave, sinkhole, losing stream, or spring found during the survey (or during any aspect of project implementation). The Service should be contacted for further evaluation to determine if caves are used by sensitive or federally listed species.
- 3. If a cave is used by sensitive or federally listed species, the Service may request that the cave be mapped to determine if additional openings or passages may be affected by the project. The Service may recommend modifications of the proposed project to allow natural areas to be established. Incorporation of natural areas may be necessary to avoid impacts.
- 4. If caves or other openings are encountered during construction, the Service requests that work efforts cease within 300 feet of the opening. The opening should be adequately marked and protected from work activities, and the Service should be contacted immediately. No fill materials should be placed into the opening until Service or Service approved personnel have the opportunity to inventory the site.
- 5. The Service should assess caves located prior to or during construction for sensitive/endangered species and provide recommendations before activities proceed.
- 6. No blasting should be permitted in the vicinity of any known karst feature without previous consultation.

Additional measures may be required for construction near sensitive areas including stream channels and karst features. Care should be taken when working around streams and karst features to prevent unnecessary damage to or removal of vegetation. If a cave or fracture is breeched or surface water is rerouted into a karst feature, all activities should cease and the Service should be contacted to assess the situation and provide further consultation before proceeding.

Staging areas should be at least 300 feet away from streams, wetlands, and karst features. All streams, wetlands, and karst features adjacent to disturbed areas should be protected by the use of silt fence, straw bales, and other BMPs necessary to prevent sediment from entering water bodies. A combination of several measures may be necessary to decrease damage at stream crossings. In streams with enough flow, temporary in-stream settling ponds should be used to catch sediment generated by construction. Sediment should be removed as soon as construction is completed. For smaller streams or where appropriate, water could be bypassed through construction areas by the use of flume pipes, pumps, or coffer dams. Stream can be bypassed using directional drilling techniques, as discussed later.

Streams and karst areas should be restored and stabilized immediately following construction activities. Native plants, mats, netting, and other BMPs should be used to stabilize banks. Instream deflectors and anchored logs should be used in high velocity streams to protect vulnerable banks and allow for reestablishment of vegetation. Riprap revetment should also be used, if necessary, to help stabilize slopes in areas of high velocity stream flows. The use of riprap should, however, be minimized. Rock typical of the local geology should be used if available. Monitoring of BMP performance in critical areas, particularly at sensitive stream crossings and stream approach slopes should be conducted and documented on a routine basis prior to and after storms during construction and operation. Based on monitoring, additional BMPs or other improvements may be necessary to insure minimization of impact.

All efforts should be made to minimize stream alterations which could impact water quality and fish and wildlife resources. Construction along streams should not take place during fish spawning seasons if possible.

Stormwater

Stormwater concerns occur during construction and after the site is developed and stabilized. Threats to groundwater shift from sediment and fuel/oil/grease, to lawn chemicals, oil and grease from personal vehicles, brake dust, chip seals, roof tar, and other household contaminants. Plans should be made to address post construction stormwater contaminants.

The Arkansas Department of Environmental Quality and the Environmental Protection Agency oversee and permit stormwater runoff. In 2003, the Northwest Arkansas Regional Planning Commission developed the Northwest Arkansas Stormwater Quality Best Management Practices Preliminary Guide Manual for community use. The manual was developed with six control measures including public education and outreach, public participation and involvement, illicit discharge, detection and elimination, construction site runoff control, post-construction runoff control, pollution prevention, and good housekeeping. When open land is developed the hydrology of the site completely changes. Possible contaminants associated with development include sediment, nutrients, microbes, organic matter, toxic contaminants, trash, and debris. Each of these together or separately can pollute groundwater. Once contaminants leave the site and enter drainage within a groundwater recharge zone, whatever the water was carrying is now contributing to groundwater contamination and threatens rare and endangered karst animals.

During the summer, NLEBs typically roost singly or in colonies in cavities, underneath bark, crevices, or hollows of both live and dead trees and/or snags (typically ≥3 inches dbh). Males and non-reproductive females may also roost in cooler places, like caves and mines. This bat seems opportunistic in selecting roosts, using tree species based on presence of cavities or crevices or presence of peeling bark. It has also been occasionally found roosting in structures like barns and sheds (particularly when suitable tree roosts are unavailable). They forage for insects in upland and lowland

woodlots and tree lined corridors. During the winter, NLEBs predominately hibernate in caves and abandoned mine portals.

Although species proposed for listing are not afforded protection under the ESA, when a species is listed, the prohibitions against jeopardizing its continued existence and unauthorized "take" are effective 30 days after publication of the final listing rule. Therefore, if suitable NLEB habitat is present within the proposed project area, we recommend further coordination with our office to avoid potential project delays should the species be listed. Additional information regarding NLEB and conference procedures can be found at: http://www.fws.gov/midwest/endangered/mmnmals/nlba/index.html.

The Service recommends that potential roost trees not be removed between April 1 and October 15 because Indiana bats roost in trees throughout the Karst region and northeast Arkansas during these dates. See the website (www.fws.gov/arkansas-es) for the Indiana bat summer survey guidelines. Potential roost trees include live trees and snags \geq 5"DBH (diameter at breast height) that have exfoliating bark, cracks, crevices and/or hollows.

The comments herein are for the sole purpose of providing technical assistance to the action agency or for individual pre-project planning assistance. These comments and opinions should not be misconstrued as an "effect determination" or considered as concurrence with any proceeding determination(s) by the action agency in accordance with Section 7 of the ESA. These comments do not authorize the "take" of a threatened or endangered species as defined under the ESA. In the absence of authorization (e.g., an ESA Section 10 Permit, a Biological Opinion with "incidental take" provisions, a finding concurrence letter, etc.) from the Service, both lethal and nonlethal "take" of protected species are in violation of the ESA.

In addition to the ESA information provided herein, the Service recommends consideration and incorporation of management plans and contingencies for addressing the following potential issues and developments that may arise in the future:

- Wind Energy Turbine Projects
- Casinos and other large commercial shoreline developments
- Alternative Water Use Allocations (i.e., natural gas fracking, pump storage hydro-electric, etc.)
- Interstate and local pipeline and aerial transmission lines
- Irrigation/downstream water demand/allocation (Delta agriculture, ESA Species, etc.)
- Deadhead Logging and other commercial mining/resource/habitat alteration and removal
- Non-point source wastewater and nutrients
- Point source discharges
- Interstate and inter-basin water allocation and transfers

We appreciate your interest in the conservation of our natural resources and the protection and recovery of endangered species. If you have any questions, please contact the Arkansas Ecological Services Staff at (501) 513-4470.

Sincerely,

Lindsey Lewis

Federal Projects Coordinator

From: Privacy Act of 1974, 5

To: CESWL-BS Master Plan
Cc: Privacy Act of 1974, 5 U.S.C. §

Subject: [EXTERNAL] Bull Shoals Master Plan Revision-comments

 Date:
 Tuesday, September 30, 2014 5:33:28 PM

 Attachments:
 14-Sep-30 Bull Shoals Master Plan comments.pdf

Please find attached comments for the Bull Shoals Master Plan Revision.

Privacy Act of 1974, 5 U.S.C. § 552a(b

Privacy Act of 1974, 5 U.S.C. § 552a(b)



DEPARTMENT OF PARKS & TOURISM

1 Capitol Mall Little Rock, AR 72201 501-682-7777

Great River Road Division 501-682-1120 Arkansas.com

History Commission 501-682-6900 (TDD) Ark-ives.com

Human Resources Section 501-682-7742 (TDD)

Keep Arkansas Beoutiful Division 501-682-3507 (TDD) KeepArkansasBeautiful.com

State Parks Division 501-682-1191 (TDD) ArkansasStateParks.com

Tourism Division 501-682-7777 (TDD) Arkansas.com

> Mike Beebe GOVERNOR

Richard W. Davies EXECUTIVE DIRECTOR

DIVISION DIRECTORS

Cynthia Dunlap ADMINISTRATION

> Greg Butts STATE PARKS

Joe David Rice TOURISM

Marla Crider GREAT RIVER ROAD

Dr. Lisa Speer History Commission

> Robert Phelps KEEP ARKANSAS BEAUTIFUL



September 30, 2014

Dana Coburn, Chief Environmental Branch, Planning and Environmental U.S. Army Corps of Engineers, Little Rock District P.O. Box 869 Little Rock, AR 72203

RE: Bull Shoals Lake Master Plan

Dear Ms. Coburn:

The Arkansas Department of Parks and Tourism appreciates the opportunity to comment on the revision to the Bull Shoals Lake Master Plan.

Outdoor recreation and tourism are our agency's priorities for the State of Arkansas. Bull Shoals Lake and Bull Shoals-White River State Park provide excellent outdoor recreation resources for the citizens and visitors to our state. Please consider these priorities with regard to any proposed changes to the future management of these resources. Specifically, we urge the U.S. Army Corps of Engineers to update and improve their outdoor recreation facilities as funding and management resources allow.

Please contact me at (501) 682-1301 if any additional information is needed.

Sincerely,

John Beneke, Director

Outdoor Recreation Grants Program
Arkansas Department of Parks and

Tourism

AN EQUAL
OPPORTUNITY/
AFFIRMATIVE ACTION/
AMERICANS WITH
DISABILITIES ACT
EMPLOYER

From: <u>Cindy Osborne</u>

To: <u>CESWL-BS Master Plan</u>

Subject: [EXTERNAL] ANHC Comments, Bull Shoals Lake Master Plan (ANHC No.: F-COEL-14-028)

Date: Thursday, October 02, 2014 8:53:26 AM

Attachments: <u>ANHCLetter BullShoals.pdf</u>

Elements BullShoals.pdf

LEGEND.pdf

Dear Ms. Coburn:

In response to your letter soliciting comments on the Bull Shoals Lake Master Plan, please find the following files attached:

ANHCLetter_BullShoals.pdf - ANHC's response Letter

Elements_BullShoals.pdf – A list of elements of conservation concern recorded from COE land around Bull Shoals Lake

Legend.pdf – A legend to help you interpret the codes used on the Element List.

Please feel free to contact me if you have questions, need additional information, or have trouble with the files.

Sincerely,

Cindy Osborne

Data Manager/Environmental Review Coordinator

Arkansas Natural Heritage Commission

323 Center Street, Suite 1500

Little Rock, AR 72201

Phone: 501-324-9762

Fax: 501-324-9618

e-mail: cindy@arkansasheritage.org

DISCLAIMER:

Emails sent to or received from this agency are subject to the Freedom of Information Act, Ark. Code Ann. Sec. 25-15-201 et. seq.



Mike Beebe *Governor*

Martha Miller

Arkansas Arts Council

*

Arkansas Historic Preservation Program

*

Delta Cultural Center

*

Mosaic Templars Cultural Center

Old State House Museum

*

Historic Arkansas Museum



Arkansas Natural Heritage Commission

323 Center Street, Suite 1500 Little Rock, AR 72201 (501) 324-9619 fax: (501) 324-9618 tdd: (501) 324-9811

e-mail:

<u>arkansas@naturalheritage..com</u> website:

www.naturalheritage.com

An Equal Opportunity Employer



Date: October 2, 2014

Subject: Bull Shoals Lake Master Plan

ANHC No.: F-COEL-14-028

Ms. Dana Coburn
Planning and Environmental
Little Rock District Corps of Engineers
P.O. Box 867
Little Rock, AR 72203

Dear Ms. Coburn:

This responds to your letter of August 6, 2014 regarding the revision of the Bull Shoals Lake Master Plan. The plan was last updated in 1975 and the Corps is seeking to bring the plan into compliance with current policies and regulations, and to update management to meet current needs. We regret we were unable to attend the agency scoping meeting held in August. However, we are aware of unique and sensitive resources on government-owned and leased lands around the lake and would like to offer our input and assistance in the development of the master plan.

Our records indicate the occurrence of 20 species of state conservation concern on Corps managed land around Bull Shoals Lake (please refer to attached list). These species occupy a variety of habitats, many of which are unique to this part of Arkansas:

• White River Bluffs

Prior to lake construction, bluffs along the White River and its major tributaries harbored many unusual plant species, a number of which are typically found much further to the west. Most of these areas were at least partially inundated by the lakes along the White River, including Bull Shoals, but a few remnants persist along the shoreline. It would be valuable to identify those areas that still retain a component of this unusual vegetation and to work to protect and restore them. We could assist in inventory of these sites.

Glades

This part of the state supports the highest concentration of dolomite glade habitat. Glades occur where the bedrock is at or near the surface and are characterized by areas of bare rock, expanses with grasses and forbs, and, where the soil is deeper, cedar trees. These areas frequently grade into prairies and woodlands. Glades often support a suite of rare species. Many of these areas have been severely degraded by encroachment of woody vegetation (principally cedar) following widespread fire suppression. Restoration is desirable, but efforts should concentrate on the highest quality sites. We would be happy to work with the Corps to identify which glades offered the best opportunity for restoration.

Fens

We are aware of one fen, or calcareous seepage wetland, on Corps Land at Bull Shoals Lake, Moccasin Creek Fen. It is possible others could be present. In the past, the Arkansas Natural Heritage Commission and the Corps had a management agreement to protect and preserve Moccasin Creek Fen. The area is very unusual. It is characterized by organic peat, permanently saturated soil, and constantly flowing water. In some places the peat is as deep as five feet. Six rare plants have been recorded from the site. Erosion and hydrological changes have been issues in the past. The area has not been assessed in recent years and a site visit is warranted to determine its current condition and management needs.

The ANHC is also an adjoining landowner. Slippery Hollow Natural Area lies to the south of Bull Shoals Lake in Marion County. There may be partnership opportunities in this area. We would be happy to work with the corps to identify ecologically significant areas around Bull Shoals Lake and help determine appropriate management strategies for these areas. A meeting and field trip between our agencies would be useful. Please feel free to contact me if you are interested in further coordination.

The opportunity to comment is appreciated.

Sincerely,

Lindy Osborne
Cindy Osborne

Data Manager/Environmental Review Coordinator

Enclosures: Legend

Bull Shoals Element List

Arkansas Natural Heritage Commission Department of Arkansas Heritage Elements of Conservation Concern Bull Shoals Lake

Scientific Name	Common Name	Federal Status	State Status	Global Rank	State Rank
Plants-Vascular					
Asclepias incarnata ssp. incarnata	swamp milkweed	-	INV	G5T5	S2
Brickellia grandiflora	tassel-flower	-	INV	G5	S2
Carex pellita	woolly sedge	-	INV	G5	S1S2
Carex stricta	tussock sedge	-	INV	G5	S3
Carex suberecta	prairie straw sedge	-	INV	G4	S2
Carex timida	timid sedge	-	INV	G2G4	S2S3
Delphinium treleasei	Trelease's larkspur	-	INV	G3	S3
Echinacea paradoxa var. paradoxa	yellow coneflower	-	ST	G2T2	S2
Elymus churchii	Church's wild rye	-	INV	G2G3	S2?
Elymus glaucus ssp. mackenzii	Mackenzie's blue wild rye	-	INV	G5TNR	S1
Juglans cinerea	butternut	-	INV	G4	S3
Mentha arvensis	wild mint	-	INV	G5	S1
Pediomelum esculentum	large Indian-breadroot	-	INV	G5	S2
Penstemon cobaea	showy beardtongue	-	INV	G4	S3
Perideridia americana	American squaw-root	-	INV	G4	S2
Rhynchospora capillacea	capillary beaksedge	-	INV	G4	S2
Salix eriocephala	Missouri willow	-	INV	G5	S1
Stylophorum diphyllum	celandine-poppy	-	INV	G5	S3
Thalictrum dioicum	early meadow-rue	-	INV	G5	S1
Tradescantia ozarkana	Ozark spiderwort	-	INV	G3	S3
Special Elements-Natural Communities					
Ozark-Ouachita Fen		-	INV	GNR	SNR

LEGEND

STATUS CODES

FEDERAL STATUS CODES

- C = Candidate species. The U.S. Fish and Wildlife Service has enough scientific information to warrant proposing this species for listing as endangered or threatened under the Endangered Species Act.
- LE = Listed Endangered; the U.S. Fish and Wildlife Service has listed this species as endangered under the Endangered Species Act.
- LT = Listed Threatened; the U.S. Fish and Wildlife Service has listed this species as threatened under the Endangered Species Act.
- -PD = Proposed for Delisting; the U.S. Fish and Wildlife Service has proposed that this species be removed from the list of Endangered or Threatened Species.
- PE = Proposed Endangered; the U.S. Fish and Wildlife Service has proposed this species for listing as endangered.
- PT = Proposed Threatened; the U.S. Fish and Wildlife Service has proposed this species for listing as threatened.
- T/SA = Threatened (or Endangered) because of similarity of appearance. E/SA

STATE STATUS CODES

- INV = Inventory Element; The Arkansas Natural Heritage Commission is currently conducting active inventory work on these elements. Available data suggests these elements are of conservation concern. These elements may include outstanding examples of Natural Communities, colonial bird nesting sites, outstanding scenic and geologic features as well as plants and animals, which, according to current information, may be rare, peripheral, or of an undetermined status in the state. The ANHC is gathering detailed location information on these elements.
- WAT = Watch List Species; The Arkansas Natural Heritage Commission is not conducting active inventory work on these species, however, available information suggests they may be of conservation concern. The ANHC is gathering general information on status and trends of these elements. An "*" indicates the status of the species will be changed to "INV" if the species is verified as occurring in the state (this typically means the agency has received a verified breeding record for the species).
- MON = Monitored Species; The Arkansas Natural Heritage Commission is currently monitoring information on these species. These species do not have conservation concerns at present. They may be new species to the state, or species on which additional information is needed. The ANHC is gathering detailed location information on these elements
- SE = State Endangered; this term is applied differently for plants and animals.

Animals – These species are afforded protection under Arkansas Game and Fish Commission (AGFC) Regulation. The AGFC states that it is unlawful to import, transport, sell, purchase, hunt, harass or possess any threatened or endangered species of wildlife or parts. The AGFC lists as endangered any wildlife species or subspecies endangered or threatened with extinction, listed or proposed as a candidate for listing by the U.S. Fish and Wildlife Service or any native species or subspecies listed as endangered by the Commission.

Plants – These species have been recognized by the Arkansas Natural Heritage Commission as being in danger of being extirpated from the state. This is an administrative designation with no regulatory authority.

ST = State Threatened; These species have been recognized by the Arkansas Natural Heritage Commission as being likely to become endangered in Arkansas in the foreseeable future, based on current inventory information. This is an administrative designation with no regulatory authority.

DEFINITION OF RANKS

Global Ranks

G1 = Critically imperiled globally. At a very high risk of extinction due to extreme rarity (often 5 or fewer populations), very steep declines, or other factors.

G2	=	Imperiled globally. At high risk of extinction due to very restricted range, very few populations (often 20 or fewer), steep declines, or other factors.			
G3	=	Vulnerable globally. At moderate risk of extinction due to a restricted range, relatively few populations (often 80 or fewer), recent and widespread declines, or other factors.			
G4	=	Apparently secure globally. Uncommon but not rare; some cause for long-term concern due to declines or other factors.			
G5	=	Secure globally. Common, widespread and abundant.			
GH	=	Of historical occurrence, possibly extinct globally. Missing; known from only historical occurrences, but still some hope of rediscovery.			
GU	=	Unrankable. Currently unrankable due to lack of information or due to substantially conflicting information about status or trends.			
GX	=	Presumed extinct globally. Not located despite intensive searches and virtually no likelihood of rediscovery.			
GNR	=	Unranked. The global rank not yet assessed.			
GNA	=	Not Applicable. A conservation status rank is not applicable.			
T-RANKS=		T subranks are given to global ranks when a subspecies, variety, or race is considered at the state level. The subrank is made up of a "T" plus a number or letter (1, 2, 3, 4, 5, H, U, X) with the same ranking rules as a full species.			
State I	Ranks				
S1	=	Critically imperiled in the state due to extreme rarity (often 5 or fewer populations), very steep declines, or other factors making it vulnerable to extirpation.			
S2	=	Imperiled in the state due to very restricted range, very few populations (often 20 or fewer), steep declines, or other factors making it vulnerable to extirpation.			
S3	=	Vulnerable in the state due to a restricted range, relatively few populations (often 80 or fewer), recent and widespread declines, or other factors making it vulnerable to extirpation.			
S4	=	Apparently secure in the state. Uncommon but not rare; some cause for long-term concern due to declines or other factors.			
S5	=	Secure in the state. Common, widespread and abundant.			
SH	=	Of historical occurrence, with some possibility of rediscovery. Its presence may not have been verified in the past 20-40 years. A species may be assigned this rank without the 20-40 year delay if the only known occurrences were destroyed or if it had been extensively and unsuccessfully sought.			
SU	=	Unrankable. Currently unrankable due to lack of information or due to substantially conflicting information about status or trends.			
SX	=	Presumed extirpated from the state. Not located despite intensive searches and virtually no likelihood of rediscovery.			
SNR	=	Unranked. The state rank not yet assessed.			
SNA	=	Not Applicable. A conservation status rank is not applicable.			
General Ranking Notes					
Q	=	A "Q" in the global rank indicates the element's taxonomic classification as a species is a matter of conjecture among scientists.			
RANGES= Rang		Ranges are used to indicate a range of uncertainty about the status of the element.			
?	=	A question mark is used to denote an inexact numeric rank.			
В	=	Refers to the breeding population of a species in the state.			

Refers to the non-breeding population of a species in the state.

Ν

Appendix H Media Coverage

Aug. 7 - Corps to Host Workshops for Bull Shoals Master Plan Revisions, The Fishing Wire.com Corps to Host Workshops for Bull Shoals Master Plan Revisions

LINK: http://www.thefishingwire.com/story/325467

| August 7, 2014

MOUNTAIN HOME, Ark. -- The Army Corps of Engineers is hosting Bull Shoals Lake Master Plan scoping workshops Aug. 22-27 to share information about the revision process and to collect public comments concerning potential development and land use management around the lake. Anyone interested in the future development of Bull Shoals Lake is invited to drop in anytime during the workshops.

The master plan guides all use and development of the lake's public lands and waters for environmental and recreation related purposes.

Scoping Workshop Schedule:

- * Aug. 22 Mountain Home, Ark., from 5 p.m. to 8 p.m. at the Arkansas State Sheid Center, 1600 S. College Street
- * Aug. 23 Harrison, Ark., from 10 a.m. to 2 p.m. at North Arkansas Community College, Center Campus, 303 North Main
- * Aug. 25 Theodosia, Mo., from 5 p.m. to 8 p.m. at Lutie School, 5802 U.S. Highway 160
- * Aug. 26 Forsyth, Mo., From 5 p.m. to 8 p.m. at Forsyth Public School Cafeteria, 178 Panther Road
- * Aug. 27 Flippin, Ark., from 5 p.m. to 8 p.m. at Flippin Middle School Cafeteria, 308 North First Street

Workshop attendees can view a short video on the master plan revision process that explains the multiple land classifications around the lake and the difference between a master plan and a shoreline management plan. The video will be playing continuously throughout each workshop. Afterwards, participants can interact with Corps representatives and provide input concerning the master plan revision.

The Corps encourages public input at the workshops or written comments during the public comment period. The comment period is Aug. 11 through Sept. 30. Comments can be mailed to: Army Corps of Engineers, Little Rock District, ATTN: Dana Coburn, P.O. Box 867, Little Rock, Ark., 72203. Or email your comments to CESWL-BSMasterPlan@usace.army.mil.

More information is available on the Internet at http://go.usa.gov/5Jgx.

Contact: Jay Townsend, 501-324-5551 Randall.townsend@usace.army.mil Aug 15 - Army Corps to Host Workshops on Bull Shoals Master Plan Revisions – Dredging Today

Army Corps to Host Workshops on Bull Shoals Master Plan Revisions

http://www.dredgingtoday.com/2014/08/08/army-corps-to-host-workshops-on-bull-shoals-master-plan-revisions/

The Army Corps of Engineers is hosting Bull Shoals Lake Master Plan scoping workshops August 22-27 to share information about the revision process.

Scoping Workshop Schedule:

- Aug. 22 Mountain Home, Ark., from 5 p.m. to 8 p.m. at the Arkansas State Sheid Center, 1600 S. College Street;
- Aug. 23 Harrison, Ark., from 10 a.m. to 2 p.m. at North Arkansas Community College, Center Campus, 303 North Main;
- Aug. 25 Theodosia, Mo., from 5 p.m. to 8 p.m. at Lutie School, 5802 U.S. Highway 160;
- Aug. 26 Forsyth, Mo., From 5 p.m. to 8 p.m. at Forsyth Public School Cafeteria, 178 Panther Road;
- Aug. 27 Flippin, Ark., from 5 p.m. to 8 p.m. at Flippin Middle School Cafeteria, 308 North First Street.

Workshop attendees can view a short video on the master plan revision process that explains the multiple land classifications around the lake and the difference between a master plan and a shoreline management plan. The video will be playing continuously throughout each workshop. Afterwards, participants can interact with Corps representatives and provide input concerning the master plan revision.

The Corps encourages public input at the workshops or written comments during the public comment period. The comment period will be from August 11 until September 30, 2014. Press Release, August 8, 2014

Ozark County Times Gainesville,MO Circ. 3350 From Page: 1 8/20/2014 18687



Corps to talk about Bull Shoals Lake

The Army Corps of Engineers is holding public workshops throughout the area, including one next week in Theodosia, in preparation for updating its Bull Shoals Lake Master Plan. The plan guides the classification and management of land around the lake edge and may affect future recreational opportunities and natural resource management, according to a Corps press release.

The Theodosia workshop will be held from 5 to 8 p.m. Monday, Aug. 25, at Lutie School on Highway 160 in Theodosia.

Residents are invited to attend one of the workshops to learn the details of the master planning process and provide input to the master plan for future land use and management along the lake. An informational video will be shown continuously throughout each drop-in workshop, and staff members will be available to answer questions.

Other workshops will be held from 5 to 8 p.m. Aug. 22 at the Sheid Center, 1600 S. College St., Mountain Home, Arkansas; Tuesday, Aug. 26, at Forsyth Public School cafeteria in Forsyth; and Aug. 27 at Flippin Middle School cafeteria in Flippin, Arkansas. A 10 a.m. to 2 p.m. workshop will be held Saturday, Aug. 23, at North Arkansas Community College in Harrison, Arkansas

Submit comments to Dana Coburn, chief, environmental branch, USACE, Little Rock District, P.O. Box 867, Little Rock, AR 72203. Email: CESWL-BSMasterPlan@usace.army.mil. For more information, visit http://go.usa.gov/5Jqx.

Douglas County Herald Ava,MO Circ. 4200 From Page: B4 8/21/2014 18531



Corps of Engineers Seeks Input for 1/2 Bull Shoals Lake Master Plan Revision

Several people in the Ava area have recently received cards from the Army Corps of Engineers regarding a series of meetings – or public sceping workshops – to obtain public comments to be used in revising the Bull Shoals Lake Master Plan.

The master plan guides the management of the government lands around the lake.

The master plan affects future management of natural resources and recreational opportunities to ensure the sustainability of Bull Shoals Lake.

The master plan revision will set the stage for a later update of the operational management plan and shoreline management plan, which is how the vision of the master plan is implemented. This is your opportunity to let the Corps know how you would like the lake to be managed for the future.

The planning process will include an analysis of potential effects on the natural and social environment, including fish and wildlife, recreation opportunities, economics, land use, cultural and historical resources, aesthetics, and public health and safety.

The public is being invited to attend any one of five workshops which include:

- Friday, Aag. 22, 5-8 p.m.
 Arkansas State University,
 Sheid Center, 1600 S. College
 St., Mtn Home, Ark.
- Saturday, Aug. 23, 10 a.m.-2 p.m. North Arkansas Community College Center Campus, 303 N. Main, Harrison, Ark.
- Monday, Aug. 25, 5-8 p.m., Lutie School Cafeteria 5802 US Hwy. 150, Theodosia, Mo.
- Tuesday, Aug. 26, 5-8 p.m.
 Forsyth Public School Cafeteria, 178 Parther Rd., Forsyth, Mo.

 Wednesday, Aug. 27, 5-8 p.m.
 Flippin Middle School Cafeteria, 308 North 1st St., Flippin, Ark.

These are "drop in" workshops that can be attended at any time during the stated hours.

Those attending the workshops or sending comments are asked these questions:

How would you like to see Bull Shoals Lake in 20 years?

What about Bull Shoals Lake is most important to you? What is least important to you?

What changes, if any, would you like to see at the lake?

Respondents will also be asked for additional comments on the Master Plan Revision or about issues that should be studied.

Comments may also be made online, by mail, or by sending a Fax to: Dana Coburn, Chief, Environmental Branch, USACE, Little Rock District, PO Box 867, Little Rock, AR 72203.

Fax: 510-324-5605

Email: CESWL-BSMasterPlan @usace.army.mil

The Bull Shoals Lake project on the White River is located within southern Missouri (Taney and Ozark counties) and northern Arkansas (Boone, Marion, and Baxter counties) and was authorized by the Flood Control Act of June 28, 1938. The lake is about 104,640 acres of land and water with 957 miles of boundary line.

The original Bull Shoals Lake Master Plan was approved in 1951. The master plan was revised in 1961 and 1965 and was approved in 1966. The master plan was last revised in 1974 and incorporated nine supplements from the 1966 update. There are currently 31 supplements to the 1975 master

plan, which will be incorporated into the revised document upon completion of this master plan revision.

Bull Shoals Lake was authorized for five missions: Flood control, generation of hydroelectric power, recreational opportunities, fish and wildlife, and storage to provide water supply (municipal and industrial water supply). Bull Shoals also provides water for "minimum flows" as directed by law (Section 132 of the Fiscal Year 2006 Energy and Water Resources Development Act, P.L. 109-103).

What is a Master Plan?

A master plan is the guidance document that describes how the resources of the lake will be managed in the future and provides the vision for how the lake should look in the future. The master plan does not address the details of how and where shoreline use permits may be issued, however, it does set the stage for implementation of the shoreline management program.

After the master plan is revised, the operational management plan and shoreline management plan would be revised to be consistent with the goals identified in the master plan.

Development of the revised master plan may include consideration of:

- * Regional and ecosystem needs
- * Project resource capabilities and suitability for various purposes
 - * Public interests and desires

The Bull Shoals Lake Master Plan Revision main objectives are:

- * Conserve the resources of the lake within the current policies and guidelines of the Corps of Engineers
- * Accommodate current and projected use patterns with maximum efficiency

County: Douglas

Douglas County Herald Ava,MO Circ. 4200 From Page: B4 8/21/2014 18531



- * Identify and protect cultural and natural resources
- * Attract maximum participation by the general public and local government.

Why Revise the Bull Shoals Lake Master Plan?

The current Bull Shoals Lake Master Plan was developed more than 30 years ago and is outdated. The master plan revision will classify public lands around the lake based on environmental and socioeconomic considerations, public input, and an evaluation of past, present, and future trends.

Lands may be classified into one of these categories:

- * Project Operations: lands required for the dam, spillway, offices, and other areas used solely for the operation of the reservoir.
- * High Density Recreation: lands acquired and designated for use as parks or other areas for intensive recreational activities by the visiting public. New private floating facilities would not be allowed in these areas.
- * Environmentally Sensitive Areas: lands designated for areas where scientific, ecological, cultural, or aesthetic features have been identified. These areas are managed to protect environmental resources.
- * Multiple Resource Management Lands: This classification allows for the designation of a predominant use with the understanding that other compatible uses may also occur on these lands, these additional uses may include:

-Low Density Recreation: lands classified for use for activities such as hiking trails, primitive camping, limited lake access points, and other similar activities by the visiting public. Private floating facilities may be permitted in these areas in accordance with the shoreline management plan.

-Wildlife Management: lands allocated as habitat for fish and wildlife, and are generally open for hunting and fishing.

-Future/Inactive Recreation Areas: Lands intended for recreation, but which were never developed or have been closed.

- -Vegetative Management: Lands designated for stewardship of forest, prairie, and other native vegetative cover.
- * Water Surface: For those projects that administer a surface water zoning program, this will be included in the master plan revision process.

-Restricted: Water areas restricted for project operations, safety, and security purposes.

-Designated No-Wake: To protect environmentally sensitive shoreline areas, recreational water access areas from disturbance, and for public safety.

-Fish and Wildlife Sanctuary: Annual or seasonal restrictions on areas to protect fish and wildlife species during periods of migrations, resting, feeding, nesting, and/or spawning.

-Open Recreation: Those waters available for year round or seasonal water-based recreational use. These land classifications are established in the master plan and will guide the future updates to the operational management plan and shoreline management plan, which implements the master plan.

White River Minimum Flows

Minimum flow is the release of water into the tailwater on the downstream side of the dams when water is not being released for hydropower generation or flood control. Corps officials said it will benefit trout and non-game species in the tailwater by increasing the wetted perimeter.

The value of trout fishing in Arkansas, mostly below Corps dams, exceeds \$130 million, with about half the anglers coming from outside the state. Outfitters and business owners have pitched the benefits of minimum flows since the hydropower plants at these two dams first came on line in the 1940s and 50s and began releasing cold water from deep within the lakes.

Because power generation is intermittent, the demand for electricity rises and wanes during the course of any given day. This leaves periods of time when no cold water is being released. The streams shrink to disconnected pools of water that begin to warm in the summer sun. This can threaten trout survival. Also, the shrunken 'wetted perimeter' decreases available habitat.

Minimum flows will ensure a slow but steady stream of cold water. A constant minimum flow also raises the river level and inundates shoreline areas that are dry in low-water periods. This will make more food available for trout. It also increases the amount of overall trout habitat, and makes more cover and structure available for trout.

To provide the water necessary for minimum flow, the Corps raised the level of Bull Shoals Lake 5 feet. It also modified some equipment in the hydropower plant. Minimum flow on the North Fork of the White River required raising the level of Lake Norfork 1.75 feet and installing a siphon through the dam. The siphon pulls water from various depths of the lake and releases it into the tailwater.

The tradeoff caused by the storage reallocations is a small reduction in the ability to capture storm water and reduce downstream flooding. Bull Shoals will lose slightly more than 1 percent of its flood storage capacity, and Norfork Lake will lose less than a percent of its capacity.

On Jan. 19, 2012, Little Rock District and the Arkansas Game and Fish Commission signed a Project Partnership Agreement that outlined responsibilities for each agency to implement at Bull Shoals. The two agencies signed a similar agreement in 2010 for Norfork.

Ultimately, minimum flows should decrease trout mortality in hot weather and improve the overall health of the trout fishery by reducing the physical stress that accompanies warm water and low levels of dissolved oxygen.

Public Input Needed for Bull Shoals Master Plan

View Video: http://www.ozarksfirst.com/story/d/story/today-public-input-needed-for-bull-shoals-master-p/11556/t68KsevVfUWp1yDRo4PLpQ

The Army Corps of Engineers is looking for input from the community, on what the area surrounding Bull Shoals Lakes could look like in the future.

The Corps says it has been nearly 40 years since the last master plan of Bull Shoals Lake was updated.

Over the next few days, the federal organization will host five open houses to get input on how the land near the shoreline will be used going forward.

Roughly five options are available to people who attend the meetings, ranging from "little to no development," to a "large amount of development."

The Army Corps of Engineers says it will also take into consideration the effects of potential development on the environment, local economies, and public safety.

"This gives us a broader vision of how the lands will be classified for the next several years," says Active Chief of the Environmental Branch, Tony Porter. "What we're asking the public is, 'how do you want to see Bull Shoals Lake look like over the next 20 years. What is important you?'"

Porter says the Army Corps of Engineers hopes to have a finalized master plan by the end of November 2015.

The first open house will be August 21 from 5-8 p.m., at Arkansas State Shield Center in Mountain Home.

Sep 2 - Theodosia meeting about Bull Shoals Lake master plan revision draws largest crowd – Ozark County Times – Gainesville, MO

Theodosia meeting about Bull Shoals Lake master plan revision draws largest crowd

http://www.ozarkcountytimes.com/news/article_35b9cfac-2ed0-11e4-b411-001a4bcf6878.html

People in Ozark County clearly care about Bull Shoals Lake.

That was evident by the large turnout in a hot school cafeteria Monday evening at a Corps of Engineers workshop about proposed revisions to the Bull Shoals Lake master plan.

According to Jay Townsend, a public affairs expert for the Corps, 267 people attended the workshop at Theodosia, nearly double the turnout at similar meetings last week in Mountain Home and Harrison, Arkansas.

"We've had an incredible turnout," Townsend said. "I credit these folks for caring that much about their lake."

The workshop was designed to give the people the right to comment and have their say about what changes, if any, they would like to see on Bull Shoals Lake.

Townsend said the last time major revisions were made to the lake's master plan was in 1975. "A lot of things have changed in 40 years, and we're just taking a look at it and seeing what needs to change," Townsend said. "For example, when people came to camp at the lake in 1975 they were pretty much all camping in tents. Now people are bringing giant RVs."

A common concern among the people attending Monday's workshop is how any changes will affect adjoining landowners.

"I have farmland that borders Corps property," said Maggie Gwautney, who raises cattle and horses on her 211-acre farm near Pontiac. "I just wanted to make sure it wouldn't affect our farming operation."

Gwautney said she was told by Corps officials at the workshop that her land, and others adjacent to Corps property, would not be affected.

Lyle Rowland, 155th District State Representative, whose district encompasses most of the lake, said he was impressed by the turnout and thanked the Corps for gathering input from the public. "It's great that the Corps is giving the people the opportunity to comment and ask questions, but a lot of my constituents are concerned about what's behind the changes to the master plan," Rowland said.

So what is the master plan?

According to the Corps, the master plan is the guidance document that describes how the resources of the lake will be managed in the future and it also provides the vision for how the lake should look in the future. The master plan revision will set the stage for a later update of the shoreline management plan.

The main objectives of the master plan revision are to conserve the resources of the lake, accommodate current and projected use patterns with maximum efficiency, identify and protect cultural and natural resources and to attract maximum participation by the public and local government, the Corps said.

"I was really happy to see a lot of folks from the community at the workshop," said Pontiac Cove Marina manager Jabet Wade, whose family has owned the Pontiac facility since 1964. "There wasn't a lot of additional information available besides what we've already seen and heard," Wade said. "I don't believe there will be any drastic changes made to the master plan." Townsend said that really all depends on the people. "That's why we're holding these workshops and asking everyone to comment," he said. "If we get a ton of comments saying they want certain changes, then that's going to be on the table."

"I'm hopeful they will not be closing any more lake accesses such as Hollingsworth Cove in Arkansas and Spring Creek launch ramp in Ozark County – both of which have been rumored to be on the chopping block," Wade said.

Besides the workshops at Theodosia, Mountain Home and Harrison, additional workshops were planned Tuesday and Wednesday at Forsyth and Flippin, Arkansas.

Those who can't attend a workshop can find the master plan information and have their comments included by visiting the Corps' website at http://www.swl.usace.army.mil/Missions/Planning/bullShoalsLakeMasterPlanRevision.aspx.T he site includes a master plan revision video plus other facts and information, including a 368-page PDF document of the 1975 master plan. Public comments will be accepted until Sept. 30. Then the data will be compiled and drafted into the master plan revision. The revised plan should be available for public inspection at another series of meetings by early summer 2015. The final plan should be released in the fall of 2015.



Taney County Times Branson,MO Circ. 4778 From Page: 1 9/3/2014 17560



Bull Shoals Lake Master Plan discussed

By JANN CLARK Staff Writer

More than 130 people attended the Army Corps of Engineers public workshop held in Forsyth Tuesday as the Corps moves to update the Bull Shoals Lake Master Plan.

People turned out Tuesday to review what the Corps has planned for Bull Shoals Lake via its revision of its master plan, which hasn't undergone a revision since 1975. About 134 people attended the public workshop held in the Forsyth school cafeteria.

The Corps Little Rock Division is undertaking the master plan revision, which will also affect the updates that will occur on the Bull Shoals Shoreline Management Plan. Currently a moratorium has been placed on all permitting on Bull Shoals Lake until the shoreline management plan is completed, which is projected to occur in January of 2016.

The master plan, when completed, will outlay how the resources of the lake will be managed in the future and provide a 'vision' of how the lake should look in the future and is considered the core document from which the shoreline management plans will be developed.

The Corps says the purpose of the master

plan is to conserve the lake's resources, accommodate its uses within those guidelines and identify and manage the lakes natural resources with assistance via input from the public and local government.

Taney County Sheriff Jimmie Russell and State Representative of the 143rd District Lyle Rowland both attended the Corps workshop and voiced their concerns for the future of the lake and concerns about how the Corps plans to manage the lake in the future.

Russell said he'd like to see more access and See CORPS, Page 7



People gather around to have a look at one of many maps of Bull Shoals Lake during the Army Corps of Engineers public workshop held Tuesday in Forsyth. The Corps is in the midst of a revision of the Bull Shoals Lake Master Plan. The public comment period ends Sept. 30. The workshop was held in the cafeteria at Forsyth School.

Taney County Times Branson,MO Circ. 4778 From Page: 7 9/3/2014

17560



•Corps ~~

campgrounds for citizens to use with their families, campgrounds that were once open and now closed. Russell said he'd also like to see more public boat docks.

"We need more access in general," the sheriff said. "We need more affordable recreation for families so they have a place they can go that they can afford."

Rowland said he hopes the Corps listens to what the people want instead of doing what they want. He said the people want a better park system and better access to what's available. He comments on the master plan are something the Corps pays attention to.

Jay Townsend, in public affairs for the Corps, said in the revision 'no one will lose what they have.' He said if the people want more development on Bull Shoals Lake then the Corps will look at it.

He said the Corps will listen to what the people have to say. He said that's why the Corps is conducting the public workshops and asking for public comments on what the people would like to see happen on the lake.

There will be a series the new master plan once it's developed: project operations; high density recreation; environmentally sensitive areas; multiple resource management lands; and low density recreation.

Wildlife management (not currently used); future/inactive recreation areas; vegetative management; water surface (new classification); restricted; designated now-wake; fish and wildlife sanctuary; and open recreation (not currently used.)

The Bull Shoals Lake Dam is located on the White River seven miles

Shoals Lake is one of four multi-purpose projects constructed in the upper White River Basin for flood control and power generation, which offers recreation opportunities, according to the Corps.

Bull Shoals Lake is located within Southern Missouri (Taney and Ozark counties) and Northern Arkansas (Boone, Marion, and Baxter counties) and was authorized by the Flood Control Act of June 28, 1022

1000

The lake is about 104,640 acres of land and water with 957 miles of boundary line.

The Bull Shoals Dam was built in 1947 and completed in 1951. Commercial power generation began in 1952 and was completed in 1953 at a cost of \$86 million.

Planning for the master plan began in April. The five public workshops have been completed; 155 people attended in Mountain Home; 76 in Harrison; 267 in Theodosia; 134 in Forsyth; and 144 in Flippin; for a total of 776 attending overall.

The public's ability to comment on the development of the master plan ends Sept. 30. The draft of the master plan and draft of an environmental plan will be release to the public in the spring of 2015 with the final documents being released in the fall of 2015.

Comments can be mailed to: Army Corps of Engineers, Little Rock District, ATTN: Dana Coburn, P.O. Box 867, Little Rock, Ark., 72203. Or email comments to C E S W L - BSMasterPlan@usace.ar my.mil.



More than 130 people attended the Army Corps of Engineers public workshop held Tuesday in the cafeteria at Forsyth School. The Corps is seeking public input as it makes its way through its revision of the Bull Shoals Lake Master Plan. The public comment period ends Sept. 30.

Bull Shoals Master Plan revision is underway

http://www.theoutdoorwire.com/story/1410393284mr1jwn1mbxh

The Army Corps of Engineers Little Rock District continues to seek public input through Sept. 30 about the Bull Shoals Lake Master Plan revision. Comments can be submitted via email, fax or regular mail. Mailed comments must be post marked no later than Sept. 30. All public comments will be included in the master plan scoping report.

Email comments to <u>ceswl-bsmasterplan@usace.army.mil</u> or fax them to 501-324-5605. They can also b

e mailed to Dana Coburn, Chief, Environmental Branch, Planning and Environmental, USACE, Little Rock District, P.O. Box 867, Little Rock, AR 72203.

The comment period follows a series of five public scoping workshops the Corps hosted Aug. 22 through 27 in communities around Bull Shoals Lake to collect comments and present details on the lake's master plan revision process. More than 776 lake users and adjacent landowners attended.

"The scoping report captures all the public comments received during the scoping process," Project Manager Tony Porter said. "The report also provides an analysis of the comments, and we'll use this information to draft the new master plan."

A master plan is the guidance document that describes how the resources of the lake will be managed in the future and provides the vision for how the lake should look in the future.

The current Bull Shoals Lake Master Plan was developed more than 30 years ago and is outdated. The master plan revision will classify public lands around the lake based on environmental and socioeconomic considerations, public input, and an evaluation of past, present, and future trends.

"At the heart of the draft master plan are the land and water classifications for Bull Shoals Lake. These classifications could affect future recreational opportunities and natural resources management," Acting Deputy Chief of Operations Dana Coburn said. "A question the team members have been asking as they go through this process is, 'should areas stay in the current classification or should they be changed to another classification?""

Classifications of public land and water around the lake could include:

Project operations - Includes land around Bull Shoals Dam.

High density recreation - Examples are Lakeview Park, other campgrounds, marinas and large scale commercial operations.

Environmentally sensitive areas - Examples are areas around the lake aimed to preserve the scenic, historical, archeological, scientific, or ecological value.

Low density recreation - These areas are designed for general hunting and fishing access and are the only areas where private boat docks and mowing permits might be allowed through the shoreline management plan.

Wildlife management - These areas are managed specifically for wildlife and fisheries habitat. An example is Jones Point Wildlife Management Area.

Vegetative management - These areas are where vegetative management activities can occur such as timber management.

Future/inactive recreation areas - Many campgrounds have been closed around the lake; some were never developed.

New Water Surface Classifications

Restricted - Areas that could restrict boats near water intake structures or other structures around the lake.

Designated No-Wake - Areas that could be designated near Corps swim beaches or public use areas.

Fish and Wildlife Sanctuary - Areas that could be considered 'sanctuary' to fish and wildlife species.

Open Recreation - The rest of the lake.

The planning process will include an analysis of potential effects on the natural and social environment, including fish and wildlife, recreation opportunities, economics, land use, cultural and historical resources, aesthetics, and public health and safety.

Once all public comments have been collected, the scoping report is made available to the public, and preliminary draft master plans has been completed, the Corps will begin hosting

focus group meetings with stakeholders, partners, concessionaires and local interest groups.

"We'll hold focus group meetings to see if the draft master plan captures the comments and opinions of the public, partners and stakeholders in conjunction with the missions, guidelines and regulations of the Corps," Porter said.

The draft master plan should be complete by the summer of 2015.

"Once the draft documents are complete, we'll hold another series of public workshops around the lake to let the public provide input," Coburn said. "We had tremendous interest from the public when we started this process and we hope that will continue throughout the process."

The first Bull Shoals Master Plan was published in 1951 after the lake was impounded and was revised in 1975. The master plan is considered a working document that can be supplemented to fit the project's changing needs and public access demands.

The master plan does not address the details of how and where shoreline use permits may be issued, however, it does set the stage for implementation of the shoreline management program.

After the master plan is revised, the operational management plan and shoreline management plan will be revised to be consistent with the goals identified in the master plan.

For more information about the Bull Shoals Master Plan Revision project visit: http://go.usa.gov/ynYk. Little Rock District news and recreation information can be found at www.about.me/usacelittlerock.

Bull Shoals Master Plan Revision Underway

http://www.thefishingwire.com/story/328205

The Army Corps of Engineers Little Rock District continues to seek public input through Sept. 30 about the Bull Shoals Lake Master Plan revision. Comments can be submitted via email, fax or regular mail. Mailed comments must be post marked no later than Sept. 30. All public comments will be included in the master plan scoping report.

Email comments to <u>ceswl-bsmasterplan@usace.army.mil</u> or fax them to 501-324-5605. They can also b

e mailed to Dana Coburn, Chief, Environmental Branch, Planning and Environmental, USACE, Little Rock District, P.O. Box 867, Little Rock, AR 72203.

The comment period follows a series of five public scoping workshops the Corps hosted Aug. 22 through 27 in communities around Bull Shoals Lake to collect comments and present details on the lake's master plan revision process. More than 776 lake users and adjacent landowners attended.

"The scoping report captures all the public comments received during the scoping process," Project Manager Tony Porter said. "The report also provides an analysis of the comments, and we'll use this information to draft the new master plan."

A master plan is the guidance document that describes how the resources of the lake will be managed in the future and provides the vision for how the lake should look in the future.

The current Bull Shoals Lake Master Plan was developed more than 30 years ago and is outdated. The master plan revision will classify public lands around the lake based on environmental and socioeconomic considerations, public input, and an evaluation of past, present, and future trends.

"At the heart of the draft master plan are the land and water classifications for Bull Shoals Lake. These classifications could affect future recreational opportunities and natural resources management," Acting Deputy Chief of Operations Dana Coburn said. "A question the team members have been asking as they go through this process is, 'should areas stay in the current classification or should they be changed to another classification?""

Classifications of public land and water around the lake could include:

Project operations - Includes land around Bull Shoals Dam.

High density recreation - Examples are Lakeview Park, other campgrounds, marinas and large scale commercial operations.

Environmentally sensitive areas - Examples are areas around the lake aimed to preserve the scenic, historical, archeological, scientific, or ecological value.

Low density recreation - These areas are designed for general hunting and fishing access and are the only areas where private boat docks and mowing permits might be allowed through the shoreline management plan.

Wildlife management - These areas are managed specifically for wildlife and fisheries habitat. An example is Jones Point Wildlife Management Area.

Vegetative management - These areas are where vegetative management activities can occur such as timber management.

Future/inactive recreation areas - Many campgrounds have been closed around the lake; some were never developed.

New Water Surface Classifications

Restricted - Areas that could restrict boats near water intake structures or other structures around the lake.

Designated No-Wake - Areas that could be designated near Corps swim beaches or public use areas.

Fish and Wildlife Sanctuary - Areas that could be considered 'sanctuary' to fish and wildlife species.

Open Recreation - The rest of the lake.

The planning process will include an analysis of potential effects on the natural and social environment, including fish and wildlife, recreation opportunities, economics, land use, cultural and historical resources, aesthetics, and public health and safety.

Once all public comments have been collected, the scoping report is made available to the public, and preliminary draft master plans has been completed, the Corps will begin hosting

focus group meetings with stakeholders, partners, concessionaires and local interest groups.

"We'll hold focus group meetings to see if the draft master plan captures the comments and opinions of the public, partners and stakeholders in conjunction with the missions, guidelines and regulations of the Corps," Porter said.

The draft master plan should be complete by the summer of 2015.

"Once the draft documents are complete, we'll hold another series of public workshops around the lake to let the public provide input," Coburn said. "We had tremendous interest from the public when we started this process and we hope that will continue throughout the process."

The first Bull Shoals Master Plan was published in 1951 after the lake was impounded and was revised in 1975. The master plan is considered a working document that can be supplemented to fit the project's changing needs and public access demands.

The master plan does not address the details of how and where shoreline use permits may be issued, however, it does set the stage for implementation of the shoreline management program.

After the master plan is revised, the operational management plan and shoreline management plan will be revised to be consistent with the goals identified in the master plan.

For more information about the Bull Shoals Master Plan Revision project visit: http://go.usa.gov/ynYk. Little Rock District news and recreation information can be found at www.about.me/usacelittlerock.

- See more at: http://www.thefishingwire.com/story/328205#sthash.kixUc3kI.dpuf

Branson Tri Lakes News



Publication Date: 09/17/2014 Page Number: B3

Title: Corps accepting input on Bull Shoals Master Plan

Author: FROM U.S. ARMY CORPS OF ENGINEERS

Size: 32.55 square inch Branson, MO Circulation: 8000



Corps accepting input on Bull Shoals Master Plan

FROM U.S. ARMY CORPS

OF ENGINEERS

Bull Shoals Lake Master Plan attended.

Comments can be submitted via email, fax or regular mail. Mailed comments must be post marked no later than Sept. 30. All public comments will be included in the master plan scoping report.

Email comments to ceswlbsmasterplan@usace.army.mi 1 or fax them to 501-324-5605. They can also be mailed to Dana Coburn, Environmental USACE, Little Rock District, P.O. Box 867, Little Rock, AR 72203.

lows a series of five public land around Bull Shoals Dam. scoping workshops the Corps · High density recreation -

The U.S. Army Corps of ments and present details on Engineers Little Rock District the lake's master plan revision continues to seek public input process. More than 776 lake through Sept. 30 about the users and adjacent landowners

> A master plan is the guidance document that describes how the resources of the lake will be managed in the future and provides the vision for how the lake should look in the future.

The current Bull Shoals Lake Master Plan was developed more than 30 years ago and is outdated. The master plan revision will classify public lands around the lake based on environmental and Chief, socioeconomic considerations, Branch, public input, and an evaluation of Planning and Environmental, past, present, and future trends.

Classifications of public land and water around the lake could include:

- The comment period fol- Project operations Includes
- hosted Aug. 22 through 27 in Examples are Lakeview Park, communities around Bull other campgrounds, marinas and Shoals Lake to collect com- large scale commercial opera-

tions.

- Environmentally areas - Examples are areas around the lake aimed to preserve the scenic, historical, archeological, scientific, or ecological value.
- · Low density recreation These areas are designed for general hunting and fishing access and are the only areas where private boat docks and mowing permits might be allowed through the shoreline management plan.
- · Wildlife management These areas are managed specifically for wildlife and fisheries habitat. An example is Jones Point Wildlife Management Area.
- Vegetative management These areas are where vegetative management activities can occur such as timber management.
- Future/inactive recreation areas - Many campgrounds have been closed around the lake; some were never developed.
- · New Surface Classifications
- · Restricted Areas that could

restrict boats near water intake structures or other structures around the lake.

- · Designated No-Wake Areas that could be designated near Corps swim beaches or public use
- · Fish and Wildlife Sanctuary -Areas that could be considered 'sanctuary' to fish and wildlife species.
- · Open Recreation The rest of the lake.

Once all public comments have been collected, the scoping report is made available to the public, and preliminary draft master plans has been completed, the Corps will begin hosting focus group meetings with stakeholders, partners, concessionaires and local interest groups.

The draft master plan should be complete by the summer of 2015.

For more information about the Bull Shoals Master Plan Revision project visit: http://go.usa.gov/ynYk.

County: Taney Page: 1

Corps continues to seek input on master plan

The Army Corps of Engineers Little Rock District continues to seek public input through Sept. 30 about the Bull Shoals Lake master plan revision. Comments can be submitted via email, fax or regular mail. Mailed comments must be postmarked no later than Sept. 30. All public comments will be included in the master plan scoping report.

Email comments to ceswl-bsmasterplan@usace.army.mil or fax them to 501-324-5605. They can also be mailed to Dana Coburn, chief, Environmental Branch, Planning and Environmental, USACE, Little Rock District, P.O. Box 867, Little Rock, AR 72203.

The comment period follows a series of five public scoping workshops the Corps hosted in August in communities around Bull Shoals Lake, including at Theodosia. The meetings were held to collect comments and present details on the lake's master plan revision process. More than 776 lake users and adjacent landowners attended.

"The scoping report captures all the public comments received during the scoping process," project manager Tony Porter said. "The report also provides an analysis of the comments, and we'll use this information to draft the new master plan."

A master plan is the guidance document that describes how the resources of the lake will be managed in the future and provides the vision for how the lake should look in the future.

The current Bull Shoals Lake Master Plan was developed more than 30 years ago and is outdated, according to a Corps news release. The master plan revision will classify public lands around the lake based on environmental and socioeconomic considerations, public input and an evaluation of past, present and future trends.

"At the heart of the draft master plan are the land and water classifications for Bull Shoals Lake. These classifications could affect future recreational opportunities and natural resources management," said acting deputy chief of operations Dana Coburn said. "A question the team members have been asking as they go through this process is, 'Should areas stay in the current classification or should they be changed to another classification?"

Classifications of public land and water around the lake could include:

Project operations - Includes land around Bull Shoals Dam.

High density recreation - Examples are Lakeview Park, other campgrounds, marinas and large scale commercial operations. Environmentally sensitive areas -Examples are areas around the lake aimed to preserve the scenic, historical, archeological, scientific or ecological value.

Low density recreation - These areas are designed for general hunting and fishing access and are the only areas where private boat docks and mowing permits might be allowed through the shoreline management plan.

Wildlife management - These areas are managed specifically for wildlife and fisheries habitat. An example is Jones Point Wildlife Management Area.

Vegetative management - These areas are where vegetative management activities can occur such as timber management.

Future/inactive recreation areas - Many campgrounds have been closed around the lake; some were never developed.

New Water Surface Classifications

Restricted - Areas that could restrict boats near water intake structures or other structures around the lake.

Designated No-Wake - Areas that could be designated near Corps swim beaches or public use areas.

Fish and Wildlife Sanctuary - Areas that could be considered "sanctuary" to fish and wildlife species.

Open Recreation - The rest of the lake.

The planning process will include an analysis of potential effects on the natural and social environment, including fish and wildlife, recreation opportunities, economics, land use, cultural and historical resources, aesthetics and public health and safety.

Once all public comments have been collected, the scoping report has been made available to the public, and preliminary draft master plans have been completed, the Corps will begin hosting focus group meetings with stakeholders, partners, concessionaires and local interest groups.

"We'll hold focus group meetings to see if the draft master plan captures the comments and opinions of the public, partners and stakeholders in conjunction with the missions, guidelines and regulations of the Corps," Porter said. The draft master plan should be complete by the summer of 2015.

"Once the draft documents are complete, we'll hold another series of public workshops around the lake to let the public provide input," Coburn said. "We had tremendous interest from the public when we started this process, and we hope that will continue throughout the process."

The first Bull Shoals Master Plan was published in 1951 after the lake was impounded and was revised in 1975. The

Ozark County Times Gainesville,MO Circ. 3350 From Page: 3A 9/24/2014 18687



project's changing needs and public access ter plan. demands.

details of how and where shoreline use per- http://go.usa.gov/ynYk. Little Rock District mits may be issued; however, it does set the news and recreation information can be stage for implementation of the shoreline found at www.about.me/usacelittlerock. management program.

After the master plan is revised, the operational management plan and shoreline

master plan is considered a working docu- management plan will be revised to be conment that can be supplemented to fit the sistent with the goals identified in the mas-

For more information about the Bull The master plan does not address the Shoals Master Plan Revision project visit:

Ozark County Times Gainesville, MO Circ. 3350 From Page: 3A 9/24/2014 18687

Deadline today for input on Bull Shoals Lake plan

http://www.arkansasonline.com/news/2014/sep/30/deadline-today-for-input-on-bull-shoals/

Today is the final day for residents to submit public comments for a revised master plan for Bull Shoals Lake.

The 1975 master plan that the U.S. Army Corps of Engineers has been using is "outdated," and a new one needs to be drafted, according to the Corps' Little Rock District website, swl.usace.army.mil.

Bull Shoals Lake is on the White River about 10 miles west of Mountain Home, and 26 percent of the lake is in Missouri.

Bull Shoals Lake had 6.2 million visitors in 1975. The number is expected to reach 27.6 million by 2020, said Lori Driver, a spokesman for the Corps' Little Rock Division.

With growth over the past four decades, some government land around the lake may need to be rezoned, or "reclassified," said Dana Coburn, acting deputy chief of operations for the Corps' Little Rock District.

Many of the high-density recreation areas around the lake have never been developed, Coburn said. Residents who live nearby may want that land to be used for other purposes, she said.

"The land classifications are the heart of the master plan," said Coburn. "They apply only to the federal property. But that's the meat."

Changing the classification of the land can allow for shoreline changes later, when a new shoreline management plan is drafted.

A master plan is "the guidance document that describes how the resources of the lake will be managed in the future and provides the vision for how the lake should look in the future," according to a news release from the Corps. It's an 18-month process that will cost about \$700,000, Coburn said.

Five "scoping workshops" were held in communities around Bull Shoals Lake in late August. Representatives from the Corps provided information and accepted comments. More than 776 lake users and adjacent landowners attended the workshops, according to the news release.

A lot has changed since the 1970s, Driver said. Back then, most campers slept in tents. Now, many people camp in air-conditioned recreational vehicles.

"The style of camping also affects how we look at our master plans," she said.

Five classifications

Five different land classifications are currently used around Bull Shoals Lake: low-density recreation, high-density recreation, environmentally sensitive area, wildlife management area and project operations.

A new classification that could be considered for the lake area is called vegetative management. It refers to areas where, for example, timber management could take place or where land could be used as a buffer zone to help protect a lake that serves as a drinking water source.

Water classifications haven't been used before on Bull Shoals Lake, but they could be implemented in the new master plan, Driver said.

The Corps' water surface classifications include:

- Restricted -- Areas that could restrict boats near water-intake structures or other structures around the lake.
- Designated No-Wake -- Areas that could be designated near Corps swim beaches or public use areas.
- Fish and Wildlife Sanctuary -- Areas that could be considered "sanctuary" for fish and wildlife species.
- Open Recreation -- The rest of the lake.

After all public comments have been collected, a report will be made available to the public by the end of November, Driver said. A preliminary master plan will be drafted by March, and focus-group meetings will be held with stakeholders, partners, concessionaires and local interest groups.

Then a master plan and environmental assessment will be drafted, and another round of public meetings will be held in the summer of 2015. A final master plan and environmental assessment are expected to be approved by the fall of 2015.

More information about the Bull Shoals master plan revision project is available at go.usa.gov/ynYk.

Comments can be emailed to ceswl-bsmasterplan@usace.army.mil or faxed to (501) 324-5605.

They can also be mailed to Dana Coburn, chief, Environmental Branch, Planning and Environmental, USACE, Little Rock District, P.O. Box 867, Little Rock, Ark. 72203.

Mailed comments must be postmarked no later than today.

All public comments will be included in the master plan scoping report.

Oct 1 - Bull Shoals Public Input Period Extended Due to Computer Glitch – Ozarks First – Springfield, MO

Bull Shoals Public Input Period Extended Due to Computer Glitch

 $\underline{http://www.ozarksfirst.com/story/d/story/public-input-period-extended-due-to-computer-glitc/68067/VeZSylwvTEa0eOEbMotffA}$

The comment period for Bull Shoals Lake Master Plan has been extended through October 8, according to the Army Corps of Engineers.



The Coprs says a computer glitch caused comments emailed August 11-12 to CESWL-BSMasterPlan@usace.army.mil to be irretrievable.

"We are unsure how many comments were emailed to us on Aug. 11 and 12 but we want to ensure that everyone who commented is heard," Project Manager Dana Coburn said in a statement. "We are asking individuals who emailed their comments to us on those two days to please send us their comments again. This only affects people who emailed the Corps on Aug. 11 and 12."

Comments can be mailed to: Army Corps of Engineers, Little Rock District, ATTN: Dana

Coburn, P.O. Box 867, Little Rock, Ark., 72203. Or email your comments to CESWL-BSMasterPlan@usace.army.mil.